Service Contract No: EDO/01/2017 Environmental Team for Development of Anderson Road Quarry Site Road Improvement Works Monthly EM&A Report (October 2021)

SERVICE CONTRACT NO: EDO/01/2017

## ENVIRONMENTAL TEAM FOR DEVELOPMENT OF ANDERSON ROAD QUARRY SITE -ROAD IMPROVEMENT WORKS

#### **UNDER ENVIRONMENTAL PERMIT NO. EP-513/2016**

# MONTHLY ENVIRONMENTAL MONITORING & AUDIT REPORT

#### OCTOBER 2021

**CLIENTS:** 

**Civil Engineering and Development Department** 

PREPARED BY:

**Lam Environmental Services Limited** 

19/F Remex Centre, 42 Wong Chuk Hang Road, Hong Kong

Telephone: (852) 2882-3939 Facsimile: (852) 2882-3331 E-mail: info@lamenviro.com Website: http://www.lamenviro.com

**CERTIFIED BY:** 

Henry Lau

**Environmental Team Leader** 

DATE:

12 November 2021



Civil Engineering and Development Department

Your reference:

Our reference:

East Development Office

8/F, South Tower, West Kowloon Government Offices

HKCEDD12/50/107655

11 Hoi Ting Road

Yau Ma Tei

Date:

12 November 2021

Kowloon

Attention: Mr Lam Sai Wing, Sam

BY POST

Dear Sirs

Agreement No. EDO/04/2017 Independent Environmental Checker for Development of Anderson Road Quarry Site – Road Improvement Works Monthly Environmental Monitoring & Audit Report (October 2021)

We refer to emails dated 9 and 11 November 2021 from Environmental Team, Lam Environmental Services Limited attaching a Monthly Environmental Monitoring and Audit Report (October 2021) for the captioned project.

We have no further comment and hereby verify the abovementioned report in accordance with Clause 3.4 of the Environmental Permit no. EP-513/2016.

Should you have any queries, please do not hesitate to contact the undersigned or our Mr Frankie Yuen on 2618 2831.

Yours faithfully

ANEWR CONSULTING LIMITED

James Choi

Independent Environmental Checker

CPSJ/LCCR/YCFF/lsmt

cc CEDD – Mr Ryan Chi (email: rcychi@cedd.gov.hk)

AECOM – Mr Brad C W Chan (email: c3-srec4@arqaecom.com)

AECOM - Mr Ken Wong (email: c1-re1@arqaecom.com)

Lam Environmental Services Limited - Mr Raymond Dai (email: raymonddai@lamenviro.com)

**ANewR Consulting Limited** 

Unit 517, 5/F, Tower A, Regent Centre 63 Wo Yi Hop Road, Kwai Chung, Hong Kong Tel: (852) 2618 2831 Fax: (852) 3007 8648

Email: info@anewr.com Web: www.anewr.com





Service Contract No: EDO/01/2017 Environmental Team for Development of Anderson Road Quarry Site Road Improvement Works Monthly EM&A Report (October 2021)

# **TABLE OF CONTENTS**

1	INTRO	DUCTION	7
	1.1 1.2	Scope of the Report	
2	PROJE	CT BACKGROUND	9
	2.1 2.2 2.3	BackgroundScope of the Project and Site DescriptionProject Organization and Contact Personnel	9
	2.4	Construction Activities	. 10
3	STATUS	S OF REGULATORY COMPLIANCE	. 12
	3.1 3.2	Status of Environmental Licensing and Permitting under the Project Status of Submission under the EP-513/2016	
4	MONIT	ORING REQUIREMENTS	. 15
	4.1 4.2 4.3	Noise Monitoring Air Monitoring Water Quality Monitoring	. 18
5.	MONIT	ORING RESULTS	. 25
	5.1 5.2 5.3 5.4	Noise Monitoring Results Air Monitoring Results Water Quality Monitoring Results Waste Management	25
6.	COMPL	JANCE AUDIT	. 28
	6.1 6.2 6.3 6.4	Noise Monitoring  Air Quality Monitoring  Water Quality Monitoring  Review of the Reasons for and the Implications of Non-compliance.	28 28
	6.5	Summary of action taken in the event of and follow-up on non-compliance	. 28
7.	ENVIRO	ONMENTAL SITE AUDIT	
8.	COMPL	AINTS, NOTIFICATION OF SUMMONS AND PROSECUTION	31
9.	CONCL	USION	33



Service Contract No: EDO/01/2017 Environmental Team for Development of Anderson Road Quarry Site Road Improvement Works Monthly EM&A Report (October 2021)

# **LIST OF TABLES**

Table 2.1	Schedule 2 Designated Projects under this Project
Table 2.2	Contact Details of Key Personnel
Table 3.1	Summary of the current status on licences and/or permits on environmental
	protection pertinent to the Project
Table 3.2	Summary of submission status under EP-513/2016
Table 4.1	Noise Monitoring Station
Table 4.2	Noise Monitoring Equipment
Table 4.3	Action and Limit Level for Noise Monitoring
Table 4.4	Air Monitoring Station
Table 4.5	Air Quality Monitoring Equipment
Table 4.6	Action and Limit Level for Air Quality Monitoring
Table 4.7	Marine Water Quality Stations for Water Quality Monitoring
Table 4.8	Water Quality Monitoring Equipment
Table 4.9	Action and Limit Level for Water Quality Monitoring
Table 5.1	Summary of Quantities of Inert C&D Materials
Table 5.2	Summary of Quantities of C&D Wastes
Table 7.1	Summary of Environmental Inspections
Table 7.2	Summary of Lanscape Inspections
Table 7.3	Summary of Ecological Monitoring
Table 8.1	Cumulative Statistics on Complaints
Table 8.2	Cumulative Statistics on Successful Prosecutions
Table 9.1	Construction Activities and Recommended Mitigation Measures in Coming
	Reporting 2 Months

# **LIST OF FIGURES**

Figure 2.1	Project Layout
Figure 2.2	Project Organization Chart
Figure 4.1	Locations of Noise Monitoring Station (for Road Improvement Work 1 & 2)
Figure 4.2	Locations of Noise Monitoring Station (for Road Improvement Work 3)
Figure 4.3	Locations of Air Quality Monitoring Station (for Road Improvement Work 1 & 2)
Figure 4.4	Locations of Air Quality Monitoring Station (for Road Improvement Work 3)
Figure 4.5	Locations of Water Quality Monitoring Station (for Road Improvement Work 1 & 2)
Figure 4.6	Locations of Water Quality Monitoring Station (for Road Improvement Work 3)

#### **LIST OF APPENDICES**

2.0. 0. 72	
Appendix 3.1	<b>Environmental Mitigation Implementation Schedule</b>
Appendix 4.1	Action and Limit Level
Appendix 4.2	Copies of Calibration Certificates
Appendix 4.3	Wind data extracted from HKO Automatic Weather Station
Appendix 5.1	Monitoring Schedule for Reporting Month
Appendix 5.2	Noise Monitoring Results and Graphical Presentations
Appendix 5.3	Air Quality Monitoring Results and Graphical Presentations
Appendix 5.4	Water Quality Monitoring Results and Graphical Presentations
Appendix 5.5	Monthly Summary Waste Flow Table
Appendix 6.1	Event and Action Plans
Appendix 6.2	Summary for Notification of Exceedance
Appendix 8.1	Complaint Log
Appendix 9.1	Construction Programme of Individual Contracts

# am

#### Lam Environmental Services Limited

Service Contract No: EDO/01/2017 Environmental Team for Development of Anderson Road Quarry Site Road Improvement Works Monthly EM&A Report (October 2021)

#### **EXECUTIVE SUMMARY**

- i. This is the Environmental Monitoring and Audit (EM&A) Monthly Report October 2021 of Development of Anderson Road Quarry Site Road Improvement Works under Environmental Permit no. EP-513/2016 (Hereafter as "the Project"). The construction works of the Project was commenced on 2 November 2018 and the tentative completion date is end of 2023. This is the 36th EM&A report presenting the environmental monitoring findings and information recorded during the period of 01 October 2021 to 31 October 2021. The cut-off date of reporting is at the end of each reporting month.
- ii. In the reporting month, the principal work activities conducted are as follow:

# Works in Road Improvement Works 1 (RIW1)

- Construct RC works & backfilling at Type 2 are in-progress
- Pre-drill & install pipe-pile wall at Type 3 for piling construction are in-progress
- Preparation works of drainage diversion at Type 4 is in-progress
- Backfilling works at Type 6 to 8 is in-progress
- Mini-pile works at FE1-PC1b is in-progress
- Excavate trial pit works at CT5 is in-progress
- Road works at Slip Road 2 is in-progress
- Drainage works at KS27 also is in-progress

#### Works in Road Improvement Works 2 (RIW2)

- Cut slope works and erect working platform for soil nail of RWC3 at Slope C3 were in-progress
- Formwork and falsework construction for RC construction at 3c in-progress
- Install pipe-pile wall at SE2 is in-progress
- Excavate for expose utilities and utilities protection / diversion are in-progress
- Demolition of piling platform and preparation for CT4 ELS in-progress
- TTA arrangement for the upcoming stage at SE2 in-progress

## Works in Road Improvement Works 3 (RIW3)

- Excavate trial pits at Sau Mui Ping Road / Lin Tak Road for watermain alignment confirmation in-progress
- Concreting and backfilling works at RWD1 Bay 1 10
- ELS works at RWD1 Bay 11 14 is in-progress
- Rock excavate at Slope D1 lower portion is in-progress
- Road works and backfilling works at Slope D2 are in-progress

3

Rock excavation using drill & split method, drainage works and road works at Slope
 D3 / Lin Tak Road are in-progress

# am

#### Lam Environmental Services Limited

Service Contract No: EDO/01/2017 Environmental Team for Development of Anderson Road Quarry Site Road Improvement Works Monthly EM&A Report (October 2021)

#### Air Quality Monitoring

- iii. 1-hour Total Suspended Particulates (TSP) monitoring was conducted at eight monitoring stations. The sampling frequency is 3 times in every 6 days in the reporting month.
- iv. No action or limit level exceedance was recorded in this reporting period.

#### **Noise Monitoring**

- v. Noise monitoring was conducted at five noise monitoring stations once per week in the reporting month.
- vi. Ad- hoc noise monitoring for NMC05 was conducted on 06, 15, 20 and 28 October 2021.
- vii. No action or limit level exceedance was recorded in this reporting period. The investigation of exceedances recorded on 31 August 2021 and 16 September 2021 are still pending construction activities information and will be reported in next monthly EM&A report.

## Water Quality Monitoring

- viii. Water quality monitoring was conducted at four monitoring stations three days per week in the reporting month.
- ix. No water can be collected at Station AC1 during this reporting period as the station was dried out during the monitoring scheduled in the reporting month.
- x. No water can be collected at Station E except 11, 15, 18, 20, 22 and 25 October 2021 during this reporting period as the station was dried out during the monitoring scheduled in the reporting month.
- xi. No action or limit level exceedance was recorded in this reporting period.
- xii. For one action level and two limit level exceedances of turbidity, one action level and three limit level exceedances of suspended solid recorded at Station F on 08, 17, 20 and 23 September 2021, the investigation is on-going and will be reported in next monthly EM&A report.

#### Site Inspections and Audit

- xiii. The Environmental Team (ET) conducted weekly site inspections for the Contract on 15, 22 and 29 October 2021. IEC attended the joint site inspection on 15 October 2021. No non-compliance was found during the site inspection while reminders on environmental measures were recommended.
- xiv. The Environmental Team (ET) conducted biweekly landscape site inspections for the Contract on 07 and 21 October 2021. No non-compliance was found during the site inspection while reminders on environmental measures were recommended.



Service Contract No: EDO/01/2017 Environmental Team for Development of Anderson Road Quarry Site Road Improvement Works Monthly EM&A Report (October 2021)

xv. The Environmental Team (ET) conducted monthly ecological monitoring for the Contract on 07 October 2021. No non-compliance was found during the monitoring while reminders on environmental measures were recommended.

#### Complaints, Notifications of Summons and Successful Prosecutions

- xvi. One environmental complaint was reported to EPD on 13 October 2021 and received by ET on 18 October 2021. The investigation is on-going, and will be reported in the next monthly EM&A report.
- xvii. For the two environmental complaints reported to EPD on 31 August 2021 and 16 September 2021, the investigation is on-going, and will be reported in the next monthly EM&A report.

## Reporting Changes

xviii. There are no particular reporting changes.

## Future Key Issues

xix. In coming reporting 2 months, the scheduled construction activities and the recommended mitigation measures are listed as follows:

Key Construction Works	Recommended Mitigation Measures		
Road Improvement Works 1 (RIW1)	Dust control during dust generating works;		
Site formation, ELS works & RC works at RWC2; and	<ul> <li>Implementation of proper noise pollution control;</li> <li>and</li> </ul>		
Backfilling works at KS27.	Provision of protection to ensure no runoff out of site area or direct discharge into public drainage		
Road Improvement Works 2 (RIW2)	system.		
ELS at Zone 6 & 7;			
Retaining wall construction for Bay 2 to			
8;			
ELS for CT4 and SE2;			
Minipiles construction for SE2; and			
Predrilling works at SE2.			
Road Improvement Works 3 (RIW3)			
<ul> <li>Construction of retaining wall RWD1</li> <li>Bay 1 – 2 at Slope D1;</li> </ul>			



Service Contract No: EDO/01/2017 Environmental Team for Development of Anderson Road Quarry Site Road Improvement Works Monthly EM&A Report (October 2021)

Key Construction Works	Recommended Mitigation Measures
Backfilling works of retaining wall	
RWD1 Bay 3 – 10 at Slope D1;	
• Stone facing installation works of	
retaining wall RWD1 Bay 3 - 10 at	
Slope D1;	
<ul> <li>No fine concreting works of Slope D1;</li> </ul>	
• Mini pile construction for RWD1 Bay	
11 – 14 at Slope D1;	
RC works for footings of noise barrier	
VB1 SE1 at Slope D1;	
<ul> <li>Drainage works at Slope D2;</li> </ul>	
<ul> <li>Backfilling works at Slope D2;</li> </ul>	
• Stage 1 & 2 rock excavation at Slope	
D3;	
Buttress wall construction from	
CH25~CH40 of the lowest slope at D3	
for stabilization;	
<ul> <li>Drainage works at D3 to suit the TTA</li> </ul>	
implementation; and	
Watermain works at Sau Mau Ping	
Road.	



Service Contract No: EDO/01/2017 Environmental Team for Development of Anderson Road Quarry Site Road Improvement Works Monthly EM&A Report (October 2021)

#### 1 Introduction

## 1.1 Scope of the Report

- 1.1.1. Lam Environmental Services Limited (LES) has been appointed to work as the Environmental Team (ET) under Environmental Permit (EP) no. EP-513/2016 to implement the Environmental Monitoring and Audit (EM&A) programme as stipulated in the EM&A Manual of the approved Environmental Impact Assessment (EIA) Report for Development of Anderson Road Quarry site Road Improvement Works (Register No.: AEIAR-195/2016).
- 1.1.2. In accordance with Clause 3.4 stated in EP-513/2016, four hard copy and one electronic copy of the monthly EM&A Report shall be submitted to the Director within 2 weeks after the end of each reporting month throughout the entire construction period.
- 1.1.3. In accordance with Section 11.3.1 of the Project EM&A Manual, the first Monthly EM&A Report should be prepared and submitted to EPD within a month after the major construction works commences with the subsequently Monthly EM&A Reports due in 10 works day of the end of each reporting month.

#### 1.2 Structure of the Report

- **Section 1** *Introduction* details the scope and structure of the report.
- **Section 2 Project Background** summarizes background and scope of the project, site description, project organization and contact details of key personnel during the reporting period.
- Section 3 Status of Regulatory Compliance summarizes the status of valid Environmental Permits / Licenses during the reporting period.
- **Section 4** *Monitoring Requirements* summarizes all monitoring parameters, monitoring methodology and equipment, monitoring locations, monitoring frequency, criteria and respective event and action plan and monitoring programmes.
- **Section 5** *Monitoring Results* summarizes the monitoring results obtained in the reporting period.
- **Section 6 Compliance Audit** summarizes the auditing of monitoring results, all exceedances environmental parameters.



Service Contract No: EDO/01/2017 Environmental Team for Development of Anderson Road Quarry Site Road Improvement Works Monthly EM&A Report (October 2021)

**Section 7 Environmental Site Audit** – summarizes the findings of weekly site inspections undertaken within the reporting period, with a review of any relevant follow-up actions within the reporting period.

Section 8 Complaints, Notification of summons and Prosecution – summarizes the cumulative statistics on complaints, notification of summons and prosecution

Section 9 Conclusion



Service Contract No: EDO/01/2017 Environmental Team for Development of Anderson Road Quarry Site Road Improvement Works Monthly EM&A Report (October 2021)

## 2 Project Background

## 2.1 Background

- 2.1.1. The Development of Anderson Road Quarry (ARQ) Site is to provide land and the associated infrastructures for the proposed land uses at the existing ARQ site at the north-eastern of East Kowloon.
- 2.1.2. In addition to the site formation and infrastructure works within the ARQ site, a new bus-to-bus interchange (BBI) at the toll plaza of Tseung Kwan O Tunnel and a series of associated off-site road improvement works and pedestrian connectivity facilities are also proposed to mitigate the potential cumulative traffic impact arising from the proposed ARQ development.
- 2.1.3. The Project under Environmental Permit (EP) (EP No. EP-513/2016) is for the three associated of-site road improvement works which comprises: (i) improvement of junction of (J/O) Lin Tak Road / Sau Mau Ping Road (RIW3) (ii) widening and improvement of sections of Clear Water Bay Road and On Sau Road (RIW2); and (iii) widening and improvement of sections of New Clear Water Bay Road and Shun Lee Tsuen Road (RIW1). The location of the Project is shown Figure 2.1.

#### 2.2 Scope of the Project and Site Description

2.2.1. The project contains various Schedule 2 Designated Projects (DPs) that, under the EIAO, require EPs to be granted by the DEP before they may be either constructed or operated.
Table 2.1 summarises the DPs under this Project.

Table 2.1 Schedule 2 Designated Projects under this Project

Item	Designated Project	EIAO Reference
DP2	A road which is an expressway, trunk road, primary	Schedule 2, Part I, A.1
	distributor road or district distributor road including new	
	roads, and major extensions or improvements to existing	
	road	

#### 2.3 Project Organization and Contact Personnel

2.3.1 Civil Engineering and Development Department is the overall project controllers for the Project. For the construction phase of the Project, Project Engineer, Contractor(s), Environmental Team and Independent Environmental Checker are appointed to manage and control environmental issues.

Service Contract No: EDO/01/2017 Environmental Team for Development of Anderson Road Quarry Site Road Improvement Works Monthly EM&A Report (October 2021)

2.3.2 The proposed project organization and lines of communication with respect to environmental protection works are shown in <u>Figure 2.2.</u> Key personnel and contact particulars are summarized in *Table 2.2*:

Table 2.2 Contact Details of Key Personnel

Party	Role	Post	Name	Contact No.	Contact Fax
AECOM	Engineer's Representative	Senior Resident Engineer	Mr. Brad Chan	5506 0068	2473 3221
Chun Wo – China Metallurgical Group	Contractor	Site Agent	Mr. Pauleo Yu	9456 9819	3965 9854
Corporation Joint Venture		Environmental Officer	Ms. King Lam	9570 6187	
ANewR Consulting Limited	Independent Environmental Checker (IEC)	Independent Environmental Checker (IEC)	Mr. James Choi	2618 2836	3007 8648
Lam Environmental Services Limited	Environmental Team (ET)	Environmental Team Leader (ETL)	Mr. Henry Lau	9617 4670	2882 3331

#### 2.4 Construction Activities

2.4.1 In the reporting month, the principal work activities conducted are as follow.

#### Works in Road Improvement Works 1 (RIW1)

- Construct RC works & backfilling at Type 2 are in-progress
- Pre-drill & install pipe-pile wall at Type 3 for piling construction are in-progress
- Preparation works of drainage diversion at Type 4 is in-progress
- Backfilling works at Type 6 to 8 is in-progress
- Mini-pile works at FE1-PC1b is in-progress
- Excavate trial pit works at CT5 is in-progress
- Road works at Slip Road 2 is in-progress
- Drainage works at KS27 also is in-progress

## Works in Road Improvement Works 2 (RIW2)

- Cut slope works and erect working platform for soil nail of RWC3 at Slope C3 were in-progress
- formwork and falsework construction for RC construction at 3c in-progress
- Install pipe-pile wall at SE2 is in-progress
- Excavate for expose utilities and utilities protection / diversion are in-progress



Service Contract No: EDO/01/2017 Environmental Team for Development of Anderson Road Quarry Site Road Improvement Works Monthly EM&A Report (October 2021)

- Demolition of piling platform and preparation for CT4 ELS in-progress
- TTA arrangement for the upcoming stage at SE2 in-progress

## Works in Road Improvement Works 3 (RIW3)

- Excavate trial pits at Sau Mui Ping Road / Lin Tak Road for watermain alignment confirmation in-progress
- Concreting and backfilling works at RWD1 Bay 1 10
- ELS works at RWD1 Bay 11 14 is in-progress
- Rock excavate at Slope D1 lower portion is in-progress
- Road works and backfilling works at Slope D2 are in-progress
- Rock excavation using drill & split method, drainage works and road works at Slope
   D3 / Lin Tak Road are in-progress

## 2.4.2 In coming reporting 2 months, the scheduled construction activities are listed as follows:

- Site formation, ELS works & RC works at RWC2
- Backfilling works at KS27
- ELS at Zone 6 & 7
- Retaining wall construction for Bay 2 to 8
- ELS for CT4 and SE2
- Minipiles construction for SE2
- Predrilling works at SE2
- Construction of retaining wall RWD1 Bay 1 2 at Slope D1
- Backfilling works of retaining wall RWD1 Bay 3 10 at Slope D1
- Stone facing installation works of retaining wall RWD1 Bay 3 10 at Slope D1
- No fine concreting works of Slope D1
- Mini pile construction for RWD1 Bay 11 14 at Slope D1
- RC works for footings of noise barrier VB1 SE1 at Slope D1
- Drainage works at Slope D2
- Backfilling works at Slope D2
- Stage 1 & 2 rock excavation at Slope D3
- Buttress wall construction from CH25~CH40 of the lowest slope at D3 for stabilization
- Drainage works at D3 to suit the TTA implementation
- Watermain works at Sau Mau Ping Road



Service Contract No: EDO/01/2017 Environmental Team for Development of Anderson Road Quarry Site Road Improvement Works Monthly EM&A Report (October 2021)

# 3 Status of Regulatory Compliance

# 3.1 Status of Environmental Licensing and Permitting under the Project

3.1.1. A summary of the current status on licences and/or permits on environmental protection pertinent to the Project is shown in *Table 3.1*.

Table 3.1 Summary of the current status on licences and/or permits on environmental protection pertinent to the Project

Permits and/or Licences	Permit. No. / Account No.	Valid From	Expiry Date	Status
Notification pursuant to Air Pollution Control (Construction Dust) Regulation	Form NA submitted to EPD on 29 May 2018.			
Environmental Permit	EP-513/2016	21 Jul 2016	N/A	Valid
Billing Account for Disposal		l		
Billing Account for Disposal of Construction Waste	7031075	20 Jul 2018	End of the Project	Valid
Chemical Waste Registration				
Registration as a Waste Producer for Sau Mau Ping Road to Lin Tak Road	5213-294-C4239-04	6 Aug 2018	N/A	Valid
Registration as a Waste Producer for Sau Mau Ping Area between Him Tat House and Sau Mau Ping Salt Water Service Reservoir	5213-293-C4239-05	6 Aug 2018	N/A	Valid
Registration as a Waste Producer for New Clear Water Bay Road (Start from 46 Clear Water Bay Road, End at Shun Lee Tsuen Road and San Lee Street	5213-291-C4239-02	13 Aug 2018	N/A	Valid
Registration as a Waste Producer for South Part of Hiu Ming Street Playground	5213-294-C4239-03	6 Aug 2018	N/A	Valid
Registration as a Waste Producer for Clear Water Bay Road and New Clear Water Bay Road (From the intersection of Fei Ngo Shan Road to Tai Pan Court) and on Sau Road (From the intersection of New Clear Water Bay Road to 9 Anderson Road	5213-831-C4239-08	6 Aug 2018	N/A	Valid
Registration as a Waste Producer for Sau Mau Ping Area Between Anderson Road and On Sau Road, next to Oi Tat House	5213-292-C4239-06	6 Aug 2018	N/A	Valid
Water Discharge Licence				
Water Pollution Ordinance Licence for Lin Tak Road to Sau Mau Ping Road including Tseung Kwan O Tunnel Toll Plaza	WT00032742-2018	18 Jan 2019	31 Jan 2024	Valid



Service Contract No: EDO/01/2017 Environmental Team for Development of Anderson Road Quarry Site Road Improvement Works Monthly EM&A Report (October 2021)

Permits and/or Licences	Permit. No. / Account No.	Valid From	Expiry Date	Status
Water Pollution Ordinance Licence for Sau Mau Ping Area between Anderson Road and On Sau Road, next to Oi Tat House	WT00033223-2019	31 Jan 2019	31 Jan 2024	Valid
Water Pollution Ordinance Licence for Sau Mau Ping Area at south part of Hiu Ming Street playground	WT00033224-2019	21 Mar 2019	31 Mar 2024	Valid
Water Pollution Ordinance Licence for intersection of Fei Ngo Shan Road to Tai Pan Court and on Sau Road (From the intersection of New Clear Water Bay Road to 9 Anderson Road	WT00033299-2019	22 Jul 2021	31 Mar 2024	Valid
Water Pollution Ordinance Licence for Sau Mau Ping area between Him Tat House and Sau Mau Ping Salt Water service Reservoir	WT00033229-2019	24 Jun 2019	30 Jun 2024	Valid
Construction Noise Permit				
CNP for a section of New Clear Water Bay Road in Area RIW1 for Pipe Diversion Works	GW-RE0952-21	06 Oct 2021	30 Nov 2021	Valid
CNP for a section of Sau Mau Ping Road in AreaE11 for Loading and unloading of steel structure	GW-RE0986-21	16 Oct 2021	30 Nov 2021	Valid

## 3.2 Status of Submission under the EP-513/2016

3.2.1. A summary of the current status on submission under EP-513/2016 is shown in *Table 3.2*.

Table 3.2 Summary of submission status under EP-513/2016

EP Condition	Submission	Date of Submission
Condition 1.12	Notification of Commencement Date of Works	24 September 2018
Condition 2.10	Management Organization of Main Construction Companies	27 September 2018
Condition 2.11	Submission of Design Drawing(s) of the Project	28 September 2018
Condition 2.12 Submission of Landscape and Visual Mitigation Plan(s)		28 September 2018
Condition 2.14 (a) and 2.15	Submission of Detailed Vegetation Survey Report (2nd submission)	7 December 2018
Condition 2.14 (b) and 2.15	Submission of Transplantation Proposal	7 December 2018
Condition 3.3	Submission of Baseline Environmental Monitoring Report (2nd submission)	18 December 2018



Service Contract No: EDO/01/2017 Environmental Team for Development of Anderson Road Quarry Site Road Improvement Works Monthly EM&A Report (October 2021)

EP Condition Submission		Date of Submission
Condition 2.14 (c)	Transplantation Completion Report	3 May 2019
Condition 3.4	Monthly EM&A Report (September 2021)	21 October 2021



Service Contract No: EDO/01/2017 Environmental Team for Development of Anderson Road Quarry Site Road Improvement Works Monthly EM&A Report (October 2021)

#### 4 Monitoring Requirements

# 4.1 Noise Monitoring

#### **NOISE MONITORING STATIONS**

4.1.1. The noise monitoring stations for the Project are listed and shown in *Table 4.1* and *Figure 4.1*& 4.2.

Table 4.1 Noise Monitoring Station

Monitoring Station ID	Monitoring Location	Measurement Type	Level (in terms of no. of floor)
NMC01	Kei Shun Special School	Façade	G/F
NMC02	Shun Lee Disciplined Services Quarters Block 6		
NMC03	Sienna Garden Block 6	Free-field	G/F
NMC04	Po Tat Estate Tat Kai House	Free-field	3/F podium
NMC05	Hong Wah Court Block B Yee Hong House	Façade	G/F

#### NOISE MONITORING PARAMETERS, FREQUENCY AND DURATION

- 4.1.2. Noise monitoring shall be carried out at all the designated monitoring stations. The monitoring frequency shall depend on the scale of the construction activities. The following is an initial guide on the regular monitoring frequency for each station on a weekly basis when noise generating activities are underway:
  - One set of measurements between 0700-1900 hours on normal weekdays (six consecutive Leg/5min readings);
  - One set of measurements between 1900-2300 hours;
  - One set of measurements between 2300-0700 hours of next day; and
  - One set of measurements between 0700-2300 hours on holidays (three consecutive Leg/5min readings).
- 4.1.3. For the latter 3 sets of measurements specified in Section 4.1.2 above, one set of measurements shall at least include 3 consecutive Leq (5min) results.
- 4.1.4. Supplementary information for data auditing, statistical results such as L10 and L90 shall also be obtained for reference.
- 4.1.5. If a school exists near the construction activity, noise monitoring shall be carried out at the monitoring stations for the schools during the examination periods. The ET leader shall liaise with the school's personnel and the examination authority to ascertain the exact dates and times of all examination periods during the course of the contract.

15



Service Contract No: EDO/01/2017 Environmental Team for Development of Anderson Road Quarry Site Road Improvement Works Monthly EM&A Report (October 2021)

#### MONITORING EQUIPMENT

4.1.6. Noise monitoring was performed using sound level meter at the designated monitoring locations. The sound level meters shall comply with the International Electrotechnical Commission Publications 651:1979 (Type 1) and 804:1985 (Type 1) specifications. Acoustic calibrator shall be deployed to check the sound level meters at a known sound pressure level. Brand and model of the equipment is given in **Table 4.2**.

Table 4.2 Noise Monitoring Equipment

Equipment	Brand and Model	Series Number	
Integrated Sound Level Meter	Larson Davis LxT	0006307	
Acoustic Calibrator	Larson Davis CAL200	13437	

4.1.7. The calibration certificates of the noise monitoring equipment are attached in Appendix 4.2.

#### SAMPLING PROCEDURE AND MONITORING EQUIPMENT

## 4.1.8. Monitoring Procedure

- (a) The monitoring station shall normally be at a point 1m from the exterior of the sensitive receiver's building façade and be at a position 1.2m above the ground.
- (b) Façade measurements were made at the monitoring locations. For free-field measurement, a correction factor of +3 dB (A) would be applied.
- (c) The battery condition was checked to ensure the correct functioning of the meter.
- (d) Parameters such as frequency weighting, the time weighting and the measurement time were set as follows:
- (e) Frequency weighting: A, Time weighting: Fast, Measurement time set: continuous 5 mins
- (f) Prior and after to the noise measurement, the meter was checked using the acoustic calibrator for 94dB (A) at 1000 Hz. If the difference in the calibration level before and after measurement was more than ±1 dB (A), the measurement would be considered invalid and repeat of noise measurement would be required after re-calibration or repair of the equipment.
- (g) Noise measurements shall not be made in fog, rain, wind with a steady speed exceeding 5m/s or wind with gusts exceeding 10m/s. The wind speed shall be checked with a portable wind speed meter capable of measuring the wind speed in m/s.



Service Contract No: EDO/01/2017 Environmental Team for Development of Anderson Road Quarry Site Road Improvement Works Monthly EM&A Report (October 2021)

#### 4.1.9. Maintenance and Calibration

- (a) The microphone head of the sound level meter was cleaned with soft cloth at regular intervals.
- (b) The sound level meter and calibrator were calibrated at yearly intervals.

## **EVENT AND ACTION PLAN**

4.1.10. Noise Standards for Daytime Construction Activities are specified under EIAO-TM. The Action and Limit levels for construction noise are defined in **Table 4.3** and <u>Appendix 4.1</u>. Should non-compliance of the criteria occurs, action in accordance with the Event and Action Plan in <u>Appendix 6.1</u> shall be carried out.

Table 4.3 Action and Limit Level for Noise Monitoring

		Limit	Limit Level (dB(A))				
Monitoring Station	Action Level	0700-1900 hrs on normal weekdays	0700-2300 hrs on holidays (including Sundays); and 1900-2300 hrs on all days <sup>2</sup>	2300-0700 hrs of all days <sup>2</sup>			
NMC01		65 / 70 <sup>1</sup>					
NMC02	When one	75					
NMC03	documented complaint is	75	60 / 65 / 70 <sup>3</sup>	45 / 50 / 55 <sup>3</sup>			
NMC04	received	75					
NMC05		75					

Remark 1: Limit level of NMC01 - Kei Shun Special School reduce to 65 dB (A) during examination periods if any.

Remark 2: Construction noise during restricted hours is under the control of Noise Control Ordinance Limit Level to be selected based on Area Sensitivity Rating.

Remark 3: Limit Level for restricted hour monitoring shall act as reference level only. Investigation would be conducted on CNP compliance if exceedance recorded during restricted hour noise monitoring period.



Service Contract No: EDO/01/2017 Environmental Team for Development of Anderson Road Quarry Site Road Improvement Works Monthly EM&A Report (October 2021)

## 4.2 Air Monitoring

#### **AIR QUALITY MONITORING STATIONS**

4.2.1. The air monitoring stations for the Project are listed and shown in *Table 4.4* and *Figure 4.3* & 4.4.

Table 4.4 Air Monitoring Station

Monitoring Station	Monitoring Location	Level (in terms of no. of floor)
NCWBR_AMS-1	Shun Lee Fire Station	2/F Roof
NCWBR_AMS-2	Shun Lee Estate Lee Hang House	G/F
NCWBR_AMS-3	Shun Lee Disciplined Services Quarters (Block 6)	4/F podium
NCWBR_AMS-4	Sienna Garden	G/F
NCWBR_AMS-5	Shun Chi Court Shun Fung House	Roof
LTR_AMS-1	St Edward's Catholic Primary School	G/F
LTR_AMS-2	Environmental Protection Department's Restored  Landfill Site Office	G/F
LTR_AMS-3	Po Tat Estate Tat Kai House	3/F podium

#### AIR MONITORING PARAMETERS, FREQUENCY AND DURATION

- 4.2.2. One-hour TSP levels should be measured to indicate the impacts of construction dust on air quality.
- 4.2.3. The sampling frequency of at least three times in every six-days should be undertaken when the highest dust impact occurs.

## SAMPLING PROCEDURE AND MONITORING EQUIPMENT

### 4.2.4. Monitoring Procedures

- (a) Check the calibration period of portable direct reading dust meter prior to monitoring (The direct reading dust meter was calibrated at 2-years interval and checked with High Volume Sampler (HVS) yearly.)
- (b) Record the site condition near / around the monitoring stations.
- (c) Install the portable direct reading dust meter to the monitoring location.
- (d) Slide the power switch to turn the power on.
- (e) Check of portable direct reading dust meter to ensure the equipment operation in normal condition.



Service Contract No: EDO/01/2017 Environmental Team for Development of Anderson Road Quarry Site Road Improvement Works Monthly EM&A Report (October 2021)

- (f) Select the period of measurement to 60mins.
- (g) Check and set the correct time.
- (h) Select the appropriate unit display for the equipment.
- (i) Slide the power switch to turn the power off when the monitoring period ended (3 times 1 hour TSP monitoring per day).
- (j) Uninstall the portable direct reading dust meter
- (k) Collected the sampled data for analysis.
- (I) Remark: Procedures (c) to (h) may be different subject to the brands and models of portable direct reading dust meter

#### 4.2.5. Maintenance and Calibration

- (a) The direct reading dust meter was calibrated at 2-years interval and checked with High Volume Sampler (HVS) yearly to determine the accuracy and validity of the results measured.
- (b) Checking of direct reading dust meter will be carried out in order to determine the conversion factor between the direct reading dust meter and the standard equipment, HVS. The comparison check is to be considered valid based on correlation coefficient checked by HOKLAS laboratory.
- 4.2.6. The 1-hour TSP air quality monitoring was performed by using portable direct reading dust meters at each designated monitoring station. The brand and model of the equipment are given in **Table 4.5**.

Table 4.5 Air Quality Monitoring Equipment

Equipment	Brand and model	Series Number
	Met One BT- 645	X19299 R22586
Portable direct reading dust meter	Met One AEROCET 831	R14332 X19295 X19297 X19298 Y23153 Y23154 W16848 W15449

4.2.7. The calibration certificates of the air quality monitoring equipment are attached in <a href="Appendix 4.2.">Appendix 4.2.</a>

#### WIND DATA

4.2.8. The representative wind data from Tate's Cairn HKO Automatic Weather Station and Tseung Kwan O HKO Automatic Weather Station were obtained covering the 1-hr TSP monitoring periods. The wind data were extracted and shown in <u>Appendix 4.3.</u>

Service Contract No: EDO/01/2017 Environmental Team for Development of Anderson Road Quarry Site Road Improvement Works Monthly EM&A Report (October 2021)

#### **EVENT AND ACTION PLAN**

4.2.9. The Action and Limit levels for construction air quality are defined in Table 4.6 and Appendix 4.1. Should non-compliance of the air quality criteria occur, action in accordance with the Event and Action Plan in Appendix 6.1 shall be carried out.

Table 4.6 Action and Limit Level for Air Quality Monitoring

Monitoring Locations	1-hour TSP Level in µg/m3		
	Action Level	Limit Level	
NCWBR_AMS-1	284.4	500.0	
NCWBR_AMS-2	282.4	500.0	
NCWBR_AMS-3	287.9	500.0	
NCWBR_AMS-4	281.6	500.0	
NCWBR_AMS-5	270.0	500.0	
LTR_AMS-1	272.1	500.0	
LTR_AMS-2	281.1	500.0	
LTR_AMS-3	285.1	500.0	

# 4.3 Water Quality Monitoring

# WATER QUALITY MONITORING STATIONS

4.3.1. Water quality monitoring was undertaken at 7 monitoring stations in the reporting month. The proposed water quality monitoring stations of the Project are shown in *Table 4.7* and *Figure* 4.5 & 4.6.

Table 4.7 Marine Water Quality Stations for Water Quality Monitoring

Inland Water	Stations	Description	Easting	Northing
	E	Upstream Control Station	841329	821753
	F	Downstream Impact Station	841469	821635
Channelized nullah	AC1	Upstream Reference Station	-	-
across the Project site	AC2	Upstream Reference Station	-	-
	AC3	Upstream Reference Station	-	-
Ma Yau Tong Stream	Н	Upstream Control Station	843008	819880
a raa rang otroam	İ	Downstream Impact Station	842652	819573



Service Contract No: EDO/01/2017 Environmental Team for Development of Anderson Road Quarry Site Road Improvement Works Monthly EM&A Report (October 2021)

#### WATER QUALITY PARAMETERS, FREQUENCY AND DURATION

- 4.3.2. The levels of dissolved oxygen (DO), turbidity and pH shall be measured in situ while suspended solids (SS) is determined by laboratory analysis at all the designated monitoring stations.
- 4.3.3. In association with the water quality parameters, other relevant data shall also be recorded, such as monitoring location / position, time, water temperature, salinity, DO saturation, weather conditions, and any special phenomena underway near the monitoring station.
- 4.3.4. The sampling frequency of at least three days per week should be undertaken when the highest dust impact occurs. Upon completion of the construction works, the monitoring exercise at the designated monitoring locations should be continued for four weeks in the same manner as the impact monitoring.
- 4.3.5. The interval between two sets of monitoring should not be less than 36 hours except where there are exceedances of Action and/or Limit Levels, in which case the monitoring frequency will be increased.
- 4.3.6. Replicate in-situ measurements should be carried out in each sampling event.

#### SAMPLING PROCEDURES AND MONITORING EQUIPMENT

## <u>Dissolved Oxygen And Temperature Measuring Equipment</u>

- 4.3.7. The instrument should be a portable, weatherproof dissolved oxygen measuring instrument complete with cable, sensor, comprehensive operation manuals, and use a DC power source. It should be capable of measuring:
  - a dissolved oxygen level in the range of 0-20 mg/l and 0-200% saturation
  - a temperature of 0-45 degree Celsius
- 4.3.8. It should have a membrane electrode with automatic temperature compensation complete with a cable. Sufficient stocks of spare electrodes and cables should be available for replacement where necessary. (e.g. YSI model 59 meter, YSI 5739 probe, YSI 5795A submersible stirrer with reel and cable or an approved similar instrument).
- 4.3.9. Should salinity compensation not be build-in in the DO equipment, in-situ salinity shall be measured to calibrate the DO equipment prior to each DO measurement.

#### **Turbidity Measurement Instrument**

4.3.10. The instrument should be a portable, weatherproof turbidity-measuring instrument complete with comprehensive operation manual. The equipment should use a DC power source. It



Service Contract No: EDO/01/2017 Environmental Team for Development of Anderson Road Quarry Site Road Improvement Works Monthly EM&A Report (October 2021)

should have a photoelectric sensor capable of measuring turbidity between 0-1000 NTU and be complete with a cable (e.g. Hach model 2100P or an approved similar instrument).

#### Sampler

4.3.11. Due to low water level as mentioned in Section 6.4.3 of the EIA report, bucket sampler (Approximate 1L) will be use instead of water sampler in order to obtain surface water sample without disturb the stream sediment and collect representative results.

## Salinity

4.3.12. A portable salinometer capable of measuring salinity in the range of 0-70 ppt shall be provided for measuring salinity of the water at each of monitoring location.

#### **MONITORING METHODOLOGY**

## 4.3.13. Monitoring Procedure

- (a) The condition near the monitoring stations shall be observed and recorded on the data log sheet.
- (b) Check of sensors and electrodes with certified standard solutions before each use.
- (c) Wet bulb calibration for a DO meter should be carried out before measurement.
- (d) Sample would be taken using bucket sampler at surface level.
- (e) Transfer the sampled water carefully into cleaned water bottles (2x 1000ml) provided by the laboratory at the spot after the collection of the water sample for the subsequent laboratory Suspended Solid testing.
- (f) Transfer the sampled water from the bucket sampler to the rinsed water container for in-situ measurement (In case of the in-situ measurement cannot be carried at spot due to safety and adverse weather condition, sampled water from the bucket sampler will be transfer to cleaned water bottles provided by laboratory. Then, In-situ measurement will be conducted at a safe location which sampled water inside cleaned water bottle will be transfer to the rinsed water container for in-situ measurement) In-situ measurement shall be measured in duplicate.
- (g) Parameters including Water Temperature (°C), pH (units), Salinity (ppt), DO (mg/L), DO saturation (%) will be measured by the Multifunctional Meter and Turbidity (NTU) will be measured by turbid meter. (Water Temperature and Salinity will be measured as reference parameters)
- (h) Record the result on the data log sheet and record any special finding during / after in-situ measurement.
- (i) The water sample bottles will be stored in a cool box (at cooled to 4°C without being frozen), which shall be delivered to HOKLAS laboratory (ALS Technichem (HK) Pty Ltd) for further testing to determine the level of SS.

#### 4.3.14. Maintenance and Calibration

(a) The responses of sensors and electrodes of the water quality monitoring equipment

Service Contract No: EDO/01/2017 Environmental Team for Development of Anderson Road Quarry Site Road Improvement Works Monthly EM&A Report (October 2021)

- were cleaned and checked at regular intervals.
- (b) DO meter (Multifunctional Meter) and turbid meter was certified by a laboratory accredited under HOKLAS or any other international accreditation scheme, and subsequently re-calibrated at three monthly intervals.
- 4.3.15. Brand and model of the equipment are given in **Table 4.8**.

Table 4.8 Water Quality Monitoring Equipment

Equipment	Brand and model	Series Number
Multifunctional Meter	YSI Professional Plus	14E101065
Turbid meter	Xin Rui WGZ-3B	1807077

4.3.16. The calibration certificates of the water quality monitoring equipment are attached in **Appendix 4.2**.

## **LABORATORY MEASUREMENT / ANALYSIS**

4.3.17. Analysis of suspended solids has been carried out in a HOKLAS accredited laboratory, which is ALS Technichem (HK) Pty Ltd.

# **EVENT AND ACTION PLAN**

4.3.18. The Action and Limit levels for construction water quality are defined in **Table 4.9** and <u>Appendix 4.1</u>. Should the monitoring results of the water quality parameters at any designated monitoring station exceed the water quality criteria, action in accordance with the Event and Action Plan in <u>Appendix 6.1</u> shall be carried out.

Table 4.9 Action and Limit Level for Water Quality Monitoring

Monitoring	Surfac	се рН	Surfa	ce DO	Surf	ace	Surfa	ce SS
Station			(mg/L)		(mg/L) Turbidity (NTU)		(mg/L)	
	Action	Limit	Action	Limit	Action	Limit	Action	Limit
	Level	Level	Level	Level	Level	Level	Level	Level
E	-	-	-	-	-	-	-	-
	Beyond	Beyond						
F	the range	the range	5.8	5.5	24.4	32.7	17.0	23.8
	of 6.6-8.4	of 6.5-8.5						
AC1	-	-	-	-	-	-	-	-
AC2	-	-	-	-	-	-	-	-

23

EP-513/2016



Service Contract No: EDO/01/2017 Environmental Team for Development of Anderson Road Quarry Site Road Improvement Works Monthly EM&A Report (October 2021)

AC3	-	-	-	-	-	-	-	-
Н	-	-	-	-	-	-	-	-
I	Beyond the range of 6.6-8.4	Beyond the range of 6.5-8.5	5.5	5.4	206.9	214.2	172.8	201.4

<sup>\*</sup>Remarks:

The value of 1.0mg/L was taken as the value for measurement with suspended solid level of <1.0mg/L for Action and Limit level calculation.

It is recommended that upstream monitoring station (monitoring station E, AC1, AC2, AC3 and H) would be taken as control reference for exceedance investigation only. Action and limit level would not be establish using the baseline data.

# am

#### Lam Environmental Services Limited

Service Contract No: EDO/01/2017 Environmental Team for Development of Anderson Road Quarry Site Road Improvement Works Monthly EM&A Report (October 2021)

## 5. Monitoring Results

- 5.0.1 The environmental monitoring will be implemented based on the division of works areas of each designed projects. Overall layout showing work areas and monitoring stations is shown in Figure 2.1 and Figure 4.1 4.6 respectively.
- 5.0.2 The environment monitoring schedules for reporting month and coming month are presented in **Appendix 5.1.**

# 5.1 Noise Monitoring Results

- 5.1.1 Ad- hoc noise monitoring for NMC05 was conducted on 06, 15, 20 and 28 October 2021.
- 5.1.2 No action or limit level exceedance was recorded in this reporting period. The investigation of exceedances recorded on 31 August 2021 and 16 September 2021 are still pending construction activities information and will be reported in next monthly EM&A report.
- 5.1.3 Noise monitoring results measured in this reporting period are reviewed and summarized.

  Details of noise monitoring results and graphical presentation can be referred in <u>Appendix</u>

  5.2.

#### 5.2 Air Monitoring Results

- 5.2.1 All 1-hour TSP monitoring was conducted as scheduled in the reporting month.
- 5.2.2 No action or limit level exceedance was recorded in this reporting month.
- 5.2.3 Air quality monitoring results measured in this reporting period are reviewed and summarized.

  Details of air monitoring results and graphical presentation can be referred in **Appendix 5.3**.

#### 5.3 Water Quality Monitoring Results

- 5.3.1 No water can be collected at Station AC1 during this reporting period as the station was dried out during the monitoring scheduled in the reporting month.
- 5.3.2 No water can be collected at Station E except 11, 15, 18, 20, 22 and 25 October 2021 during this reporting period as the station was dried out during the monitoring scheduled in the reporting month.
- 5.3.3 No action or limit level exceedance was recorded in this reporting period.
- 5.3.4 For one action level and two limit level exceedances of turbidity, one action level and three limit level exceedances of suspended solid recorded at Station F on 08, 17, 20 and 23

Service Contract No: EDO/01/2017 Environmental Team for Development of Anderson Road Quarry Site Road Improvement Works Monthly EM&A Report (October 2021)

September 2021, the investigation is on-going and will be reported in next monthly EM&A report.

5.3.5 Water quality monitoring results measured in this reporting period are reviewed and summarized. Details of water quality monitoring results and graphical presentation can be referred in **Appendix 5.4**.

## 5.4 Waste Management

5.4.1 The quantities of waste for disposal in the Reporting Period are summarized in **Table 5.1** and **Table 5.2**. The Monthly Summary Waste Flow Table is shown in <u>Appendix 5.5</u>. Whenever possible, materials were reused on-site as far as practicable.

Table 5.1 Summary of Quantities of Inert C&D Materials

Waste Type	Quantity (this month)	Quantity (Project commencement to the end of last month)	Cumulative Quantity-to-Date	Disposal Location
Hard Rock and Large Broken Concrete (Inert) (in '000m³)	0	0	0	Nil
Reused in this Contract (Inert) (in '000m³)	0	3.343	3.343	Nil
Reused in other Projects (Inert) (in '000m³)	0	18.972	18.972	Nil
Disposal as Public Fill (Inert) (in '000m³)	1.085	64.47	65.555	TKO137

Table 5.2 Summary of Quantities of C&D Wastes

		Quantity		
Waste Type	Quantity (this month)	(Project commencement to the end of last month)	Cumulative Quantity-to-Date	Disposal Location



Service Contract No: EDO/01/2017 Environmental Team for Development of Anderson Road Quarry Site Road Improvement Works Monthly EM&A Report (October 2021)

Waste Type	Quantity (this month)	Quantity (Project commencement to the end of last month)	Cumulative Quantity-to-Date	Disposal Location
Metals (in '000kg)	0.007	0.148	0.155	Nil (waste recycle was arranged)
Paper / Cardboard Packing (in '000kg)	0.452	3.824	4.276	Nil (waste recycle was arranged)
Plastics (in '000kg)	0.574	15.47	16.044	Nil (waste recycle was arranged)
Chemical Wastes (in '000kg)	0	1.0	1.0	Nil
General Refuses (in '000m3)	0.026	1.317	1.343	SENT



Service Contract No: EDO/01/2017 Environmental Team for Development of Anderson Road Quarry Site Road Improvement Works Monthly EM&A Report (October 2021)

## 6. Compliance Audit

- 6.0.1. The Event Action Plan for construction noise, air quality and water quality are presented in *Appendix 6.1*.
- 6.0.2. The summary of exceedance is presented in *Appendix* 6.2.

## 6.1 Noise Monitoring.

6.1.1 No action or limit level exceedance was recorded in this reporting period.

## 6.2 Air Quality Monitoring

6.2.1 No action or limit level exceedance was recorded in this reporting period.

# 6.3 Water Quality Monitoring

- 6.3.1 No water can be collected at Station AC1 during this reporting period as the station was dried out during the monitoring scheduled in the reporting month.
- 6.3.2 No water can be collected at Station E except 11, 15, 18, 20, 22 and 25 October 2021 during this reporting period as the station was dried out during the monitoring scheduled in the reporting month.
- 6.3.3 No action or limit level exceedance was recorded in this reporting period.

# 6.4 Review of the Reasons for and the Implications of Non-compliance

6.4.1 No environmental non-compliance was recorded in the reporting month.

## 6.5 Summary of action taken in the event of and follow-up on non-compliance

6.5.1 There was no particular action taken since no non-compliance was recorded in the reporting period.

Service Contract No: EDO/01/2017 Environmental Team for Development of Anderson Road Quarry Site Road Improvement Works Monthly EM&A Report (October 2021)

#### 7. Environmental Site Audit

- 7.0.1. Within this reporting month, weekly environmental site audits were conducted on 15, 22 and 29 October 2021. IEC attended the joint site inspection on 15 October 2021.
- 7.0.2. No non-compliance was found during the site inspection while reminders on environmental measures were recommended. Reminders and observations recorded in September 2021 were all rectified. Results and findings of these inspections in this reporting month are listed below in Table 7.1.

**Table 7.1 Summary of Environmental Inspections** 

Item	Date	Reminder(s)/ Observation(s)	Action taken by Contractor	Outcome
2021.1015_01	15 Oct 2021	The cover of exposed slope should be maintained (RIW2)	Covering for exposed slope has been maintained	Item was rectified on 22 Oct 2021
2021.1015_02	15 Oct 2021	The broken sand bag within the site boundary should be replaced (RIW2)	Sand bag has been replaced	Item was rectified on 22 Oct 2021
2021.1015_03	15 Oct 2021	The public drainage should be protected well to avoid surface runoff from going in. (RIW2)	Sand bags were provided	Item was rectified on 22 Oct 2021
2021.1015_04	15 Oct 2021	Oil stain should be cleaned to avoid spreading to the surrounding (RIW2)	The oil stain was removed	Item was rectified on 22 Oct 2021
2021.1022_01	22 Oct 2021	Sand bags should be provided to protect drainage (RIW1)	Sand bags were provided	Item was rectified on 5 Nov 2021
2021.1022_02	22 Oct 2021	Drip tray should be provided (RIW1)	Drip tray was provided	Item was rectified on 5 Nov 2021
2021.1022_03	22 Oct 2021	Wastewater should be collected and treated by treatment work (RIW1)	No muddy water was observed.	Item was rectified on 5 Nov 2021
2021.1029_01	29 Oct 2021	Dust suppression measures needs to be enhanced (D3 slope)	Water spraying was adopted	Item was rectified on 2 Nov 2021
2021.1022_02	29 Oct 2021	Stockpile should be covered properly (D3 slope)	Stockpile was covered	Item was rectified on 3 Nov 2021

<sup>\*</sup>Remarks

- 1. The weekly environmental inspection scheduled on 8 Oct 2021 was cancelled due to adverse weather conditions.
- 7.0.3. Within this reporting month, biweekly landscape site audits were conducted on 07 and 21 October 2021.



Service Contract No: EDO/01/2017 Environmental Team for Development of Anderson Road Quarry Site Road Improvement Works Monthly EM&A Report (October 2021)

7.0.4. No non-compliance was found during the landscape site inspection. Results and findings of these inspections in this reporting month are listed below in Table 7.2.

Table 7.2 Summary of Landscape site inspections

Item	Date	Reminder(s)/ Observation(s)	Action taken by Contractor	Outcome
20211007_01	7 Oct 2021	Stock materials should be removed for tree protection zone (RIW3)	Stock materials were removed	Item has been rectified on 21 Oct 2021
20211007_02	7 Oct 2021	Sand bags should be removed for tree protect zone (RIW1)	Sand bags were removed from tree protection zone	Item has been rectified on 21 Oct 2021
20211021_01	21 Oct 2021	Tree protection zone should be established (RIW1)	Tree protection zone was established	Item has been rectified on 04 Nov 2021
20211021_02	21 Oct 2021	Parasitic plant should be removed (RIW1)	Pending	Pending

- 7.0.5. Within this reporting month, monthly ecological monitoring was conducted on 07 October 2021.
- 7.0.6. No non-compliance was found during the ecological monitoring.

Service Contract No: EDO/01/2017 Environmental Team for Development of Anderson Road Quarry Site Road Improvement Works Monthly EM&A Report (October 2021)

## 8. Complaints, Notification of Summons and Prosecution

- 8.0.1. One environmental complaint was reported to EPD on 13 October 2021 and received by ET on 18 October 2021. The investigation is on-going, and will be reported in the next monthly EM&A report.
- 8.0.2. For the two environmental complaints reported to EPD on 31 August 2021 and 16 September 2021, the investigation is on-going, and will be reported in the next monthly EM&A report.
- 8.0.3. The details of cumulative complaint log and updated summary of complaints are presented in **Appendix 8.1**.
- 8.0.4. Cumulative statistic on complaints and successful prosecutions are summarized in **Table 8.1** and **Table 8.2** respectively.

**Table 8.1 Cumulative Statistics on Complaints** 

Reporting Period	No. of Complaints
October 2021	1
Project commencement to the end of last reporting month	38
Total	39

Table 8.2 Cumulative Statistics on Successful Prosecutions

Environmental Parameters	Cumulative No. Brought Forward	No. of Successful Prosecutions this month (Offence Date)	Cumulative No. Project-to-Date
Air	-	0	0
Noise	-	0	0
Water	-	0	0
Waste	-	0	0
Total	-	0	0

8.0.5. QPME was observed on site at the slope of Lin Tak Road at RIW3. In view of this, the contractor was recommended to review the implementation of QPMEs from time to time and considering using quieter PMEs whenever possible. Details of QPMEs are as shown in Table 8.4.

Service Contract No: EDO/01/2017 Environmental Team for Development of Anderson Road Quarry Site Road Improvement Works Monthly EM&A Report (October 2021)

# Table 8.4 QPME used for construction works

Type of construction equipment	Brand	Model no.	QPME ID	SWL [dB(A)]
Excavator, Tracked	CATERPILLAR	335FLCR	QPME, EPD-08379	104
Excavator, Tracked	DOOSAN	DX140LCR	QPME, EPD-04675	101
Generator	DENYO	DCA-100LSIE	QPME, EPD-07719	91
Generator	NIPPON SHARYO	NES125TI2	QPME, EPD-07124	93



Service Contract No: EDO/01/2017 Environmental Team for Development of Anderson Road Quarry Site Road Improvement Works Monthly EM&A Report (October 2021)

## 9. Conclusion

- 9.0.1. The EM&A programme was carried out in accordance with the EM&A Manual requirements, minor alterations to the programme proposed were made in response to changing circumstances.
- 9.0.2. The performance of the environmental management system of the previous three months (quarter) was generally satisfied. Mitigation measures according to the environmental mitigation implementation schedule and the EIA were generally implemented by the Contractor. Hence, the EM&A programme was considered effective and shall be maintained. The status of the water quality station shall be kept in view, as station E usually was dried out.
- 9.0.3. The scheduled construction activities and the recommended mitigation measures for the coming 2 months are listed in **Table 9.1**. The construction programmes of the Project are provided in **Appendix 9.1**.

Table 9.1 Construction Activities and Recommended Mitigation Measures in Coming Reporting 2 Months

Key Construction Works	Recommended Mitigation Measures
<ul> <li>Site formation, ELS works &amp; RC works at RWC2;</li> <li>Backfilling works at KS27; and</li> <li>ELS at Zone 6 &amp; 7.</li> <li>Retaining wall construction for Bay 2 to 8.</li> <li>ELS for CT4 and SE2.</li> <li>Minipiles construction for SE2; and</li> <li>Predrilling works at SE2.</li> <li>Construction of retaining wall RWD1 Bay 1 – 2 at Slope D1.</li> <li>Backfilling works of retaining wall RWD1 Bay 3 – 10 at Slope D1</li> <li>Stone facing installation works of retaining wall RWD1 Bay 3 – 10 at Slope D1</li> <li>No fine concreting works of Slope D1.</li> <li>Mini pile construction for RWD1 Bay 11 – 14 at Slope D1.</li> <li>RC works for footings of noise barrier</li> </ul>	<ul> <li>Implementation of proper noise pollution control; and</li> <li>Provision of protection to ensure no runoff out of site area or direct discharge into public drainage system.</li> </ul>



Service Contract No: EDO/01/2017 Environmental Team for Development of Anderson Road Quarry Site Road Improvement Works Monthly EM&A Report (October 2021)

Key Construction Works	Recommended Mitigation Measures
VB1 SE1 at Slope D1.	
Drainage works at Slope D2.	
Backfilling works at Slope D2.	
Stage 1 & 2 rock excavation at Slope	
D3.	
Buttress wall construction from	
CH25~CH40 of the lowest slope at D3	
for stabilization.	
Drainage works at D3 to suit the TTA	
implementation; and	
Watermain works at Sau Mau Ping	
Road.	

Figure 2.1

Project Layout



Figure 2.2

**Project Organization Chart** 

## **Project Organization Chart**

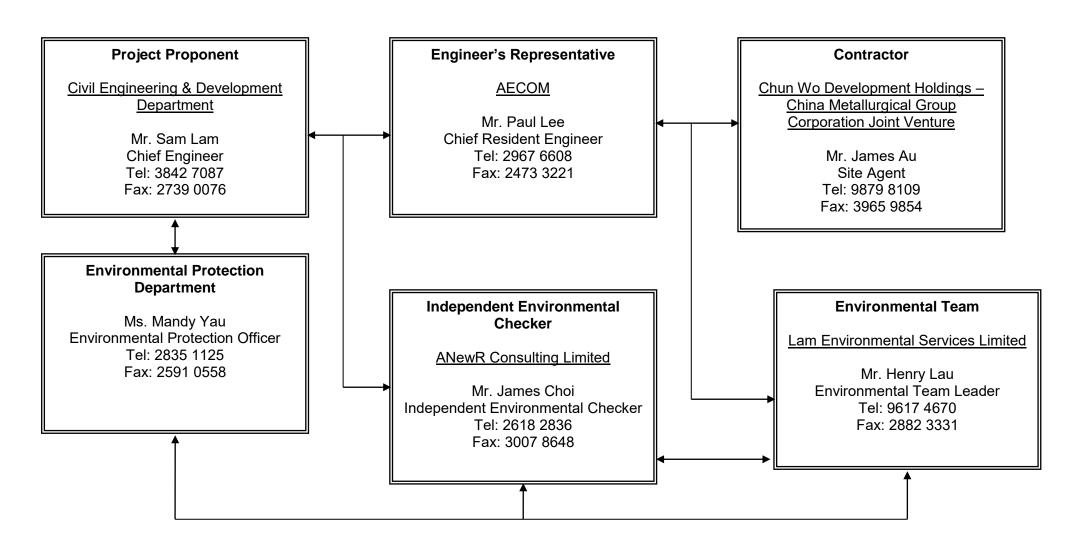
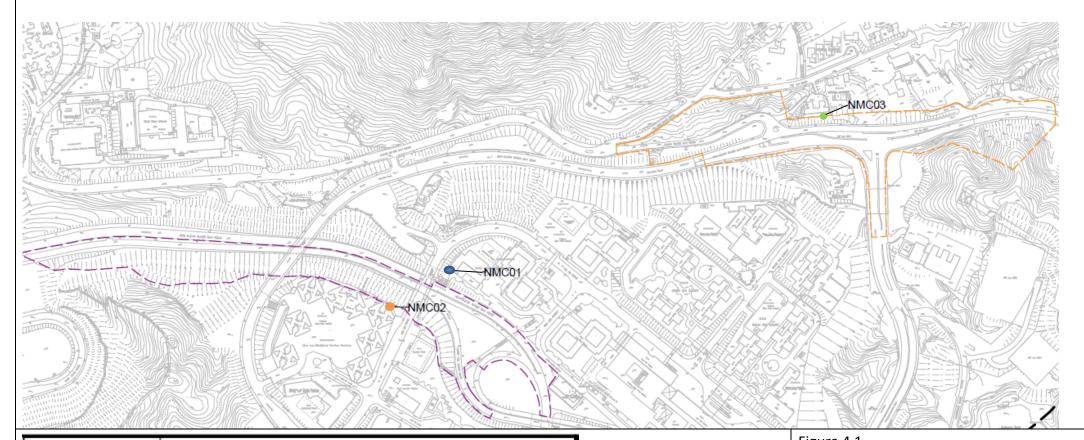


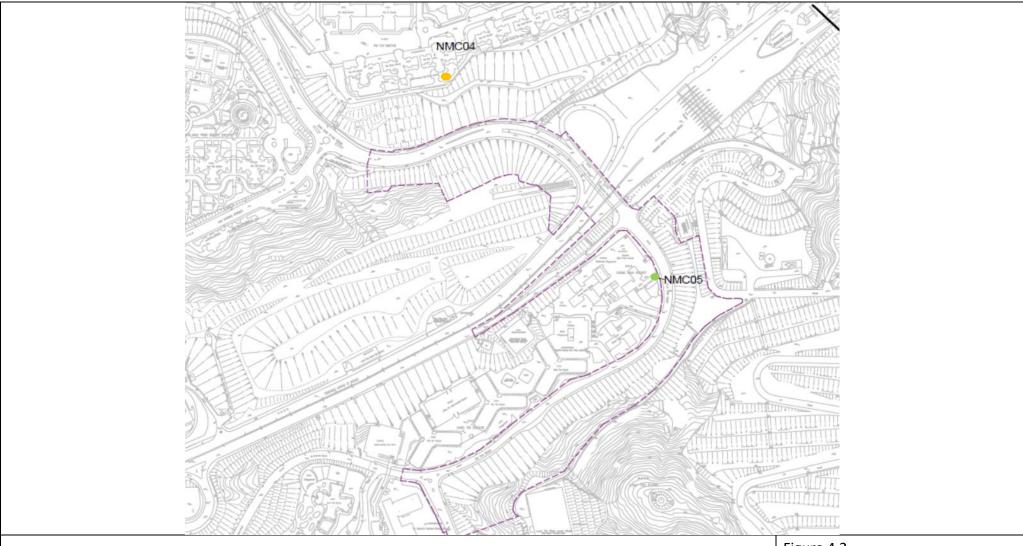
Figure 4.1 to Figure 4.6

**Locations of Monitoring Stations** 



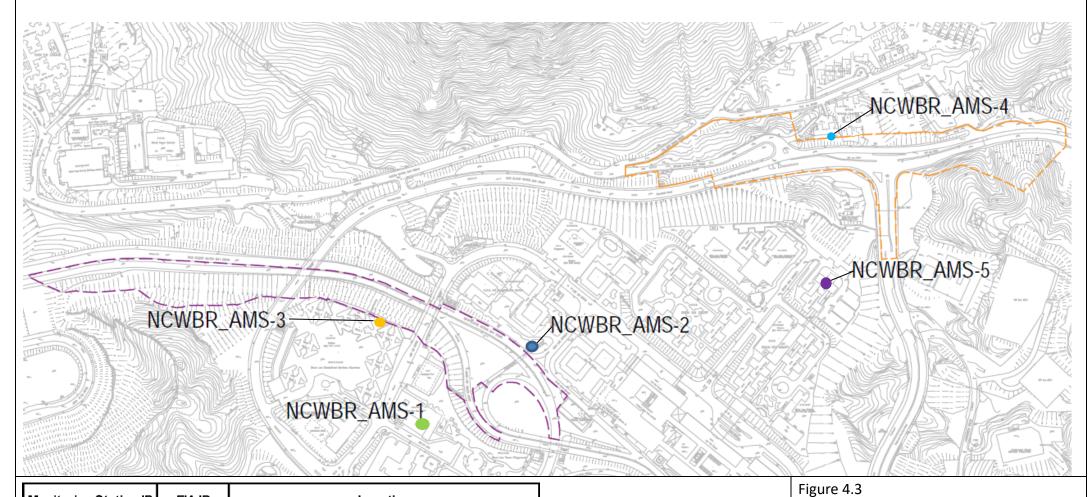
Monitoring Location ID	Description
Noise Monitoring	Station (Construction Phase)
NMC01	Kei Shun Special School
NMC02	Shun Lee Disciplined Services Quarters Block 6
NMC03	Sienna Garden Block 6

Figure 4.1
Location of Noise Monitoring Station
(Construction Phase)
(for Road Improvement Work 1 & 2)



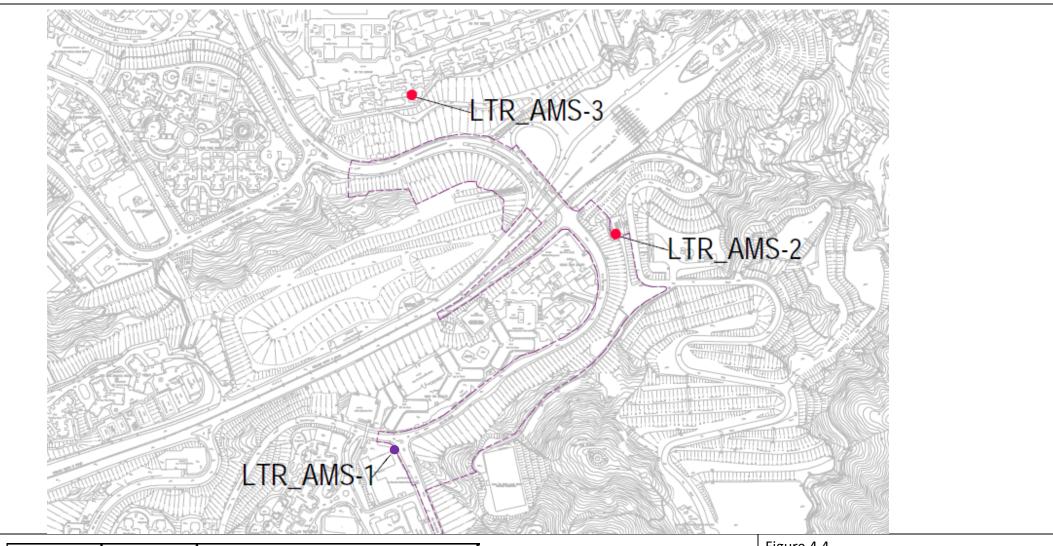
Monitoring Location ID	Description
NMC04	Po Tat Estate Tat Kai House
NMC05	Hong Wah Court Block B Yee Hong House

Figure 4.2
Location of Noise Monitoring Station
(Construction Phase)
(for Road Improvement Work 3)



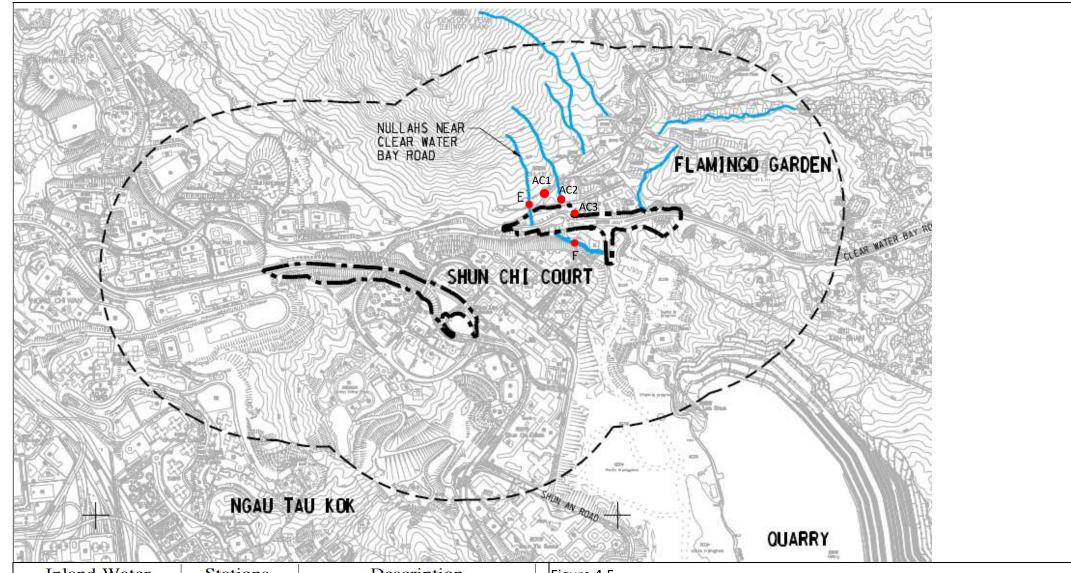
Monitoring Station ID	EIA ID	Location					
NCWBR RIW							
NCWBR_AMS-1	AMS-1 ASLF-1 Shun Lee Fire Station						
NCWBR_AMS-2	ASLE-21	Shun Lee Estate Lee Hang House					
NCWBR_AMS-3	ASLD-10	Shun Lee Disciplined Services Quarters (Block 6)					
NCWBR_AMS-4	AFNS-3	Sienna Garden					
NCWBR_AMS-5	ASCC-05	Shun Chi Court Shun Fung House					

Figure 4.3
Location of Air Quality Monitoring Station
(for Road Improvement Work 1 & 2)



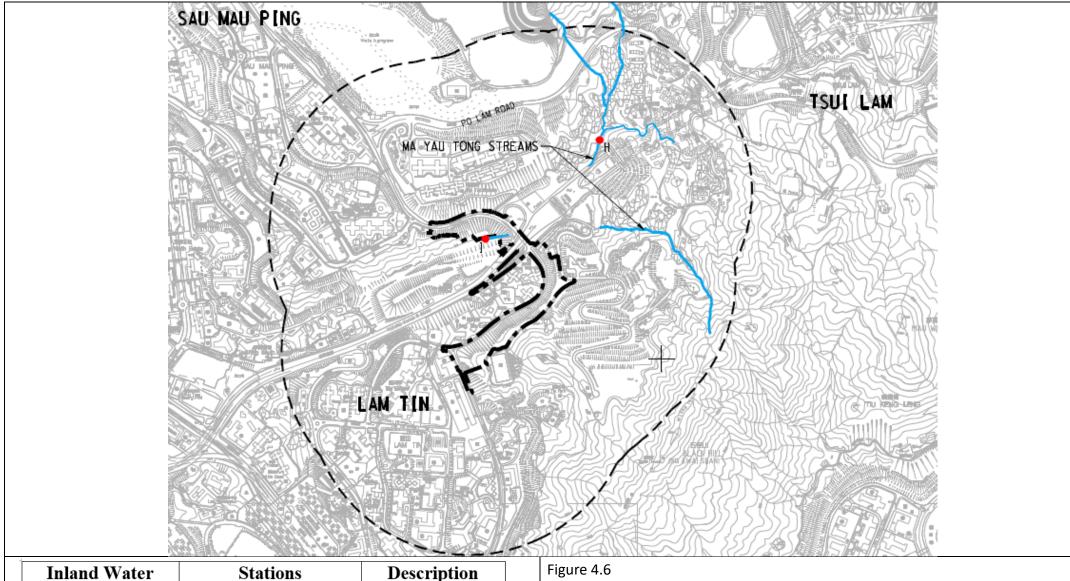
Monitoring Station ID	EIA ID	Location						
LTR RIW								
LTR_AMS-1	TR_AMS-1 ASECP-2 St Edward's Catholic Primary School							
LTR_AMS-2	AEPD-01	Environmental Protection Department's Restored Landfill Site Office						
LTR_AMS-3	APTE-14	Po Tat Estate Tat Kai House						

Figure 4.4
Location of Air Quality Monitoring Station
(for Road Improvement Work 3)



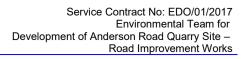
Inland Water	Stations	Description
	Е	Upstream Control Station
Channelized nullah	F	Downstream Impact Station
across the Project	AC1	Upstream Reference Station
site	AC2	Upstream Reference Station
	AC3	Upstream Reference Station

Figure 4.5
Location of Water Quality Monitoring Station
(for Road Improvement Work 1 & 2)



Inland Water	Stations	Description
Ma Yau Tong	Н	Upstream
Stream		Control Station
	I	Downstream
		Impact Station

Location of Water Quality Monitoring Station (for Road Improvement Work 3)



## Appendix 3.1

Environmental Mitigation Implementation Schedule

#### **APPENDIX C - IMPLEMENTATION SCHEDULE OF MITIGATION MEASURES**

#### Introduction

This chapter presents the implementation schedule of mitigation measures for the Project. **Table C.1** summarizes the details of the recommended mitigation measures for all works areas. For each recommended mitigation measure, both the location and timing for the mitigation measures have clearly been identified as well as the parties responsible for implementing the mitigation measures and for maintenance (where applicable).

Table C.1 Implementation Schedule of Mitigation Measures

	Recommeded Mitigation Measures	Location of the	Implementation	Implementation Stage <sup>(1)</sup>				Relevant
EIA Ref.		Measures	Agent	Des	С	0	Dec	Legislation and Guidelines
Air Quality	Impact (Construction Phase)							
4.7.1	Hourly watering with intensity of 0.0455 L/m <sup>2</sup> (tentatively) on the active construction area so as to achieve a dust removal efficiency of 87.5%.	Active works areas	CEDD/Contractor		✓			EIAO-TM, AQOs
4.7.2	To minimize the dust impact to the surrounding ASRs, dust suppression measures stipulated in the Air Pollution Control (Construction Dust) Regulation should be incorporated to control dust emission from the site. Major control measures relevant to this Project are listed below, and they are recommended to be included in relevant contract documents.	All works areas	CEDD/Contractor		<b>√</b>			Air Pollution Control (Construction Dust) Regulation
	<ul> <li>Any excavated or stockpile of dusty material should be covered entirely by impervious sheeting or sprayed with water to maintain the entire surface wet and then removed or backfilled or reinstated where practicable within 24 hours of the excavation or unloading;</li> </ul>							
	<ul> <li>Any dusty material remaining after a stockpile is removed should be wetted with water and cleared from the surface of roads;</li> </ul>							
	<ul> <li>A stockpile of dusty material should not extend beyond the pedestrian barriers, fencing or traffic cones;</li> </ul>							
	<ul> <li>The load of dusty materials on a vehicles leaving a construction site should be covered entirely by impervious sheeting to ensure that the dusty materials do not leak form the vehicle;</li> </ul>							

		Location of the	Implementation	Impl	ementa	tion Sta	age <sup>(1)</sup>	Relevant
EIA Ref.	Recommeded Mitigation Measures	Measures	Agent	Des	С	0	Dec	Legislation and Guidelines
	<ul> <li>Where practicable, vehicles washing facilities including a high pressure water jet should be provided at every discernible or designated vehicle exit point. The area where vehicle washing takes place and the road section between the washing facilities and the exit point should be paved with concrete, bituminous materials or hardcores;</li> </ul>							
	<ul> <li>When there are open excavation and reinstatement works, hoarding of not less than 2.4m high should be provided as far as practicable along the site boundary with provision for public crossing. Good site practice shall also be adopted by the Contractor to ensure the conditions of the hoardings are properly maintained throughout the construction period;</li> </ul>							
	<ul> <li>The portion of any road leading only to construction site that is within 30m of a vehicle entrance or exit should be kept clear of dusty materials;</li> </ul>							
	<ul> <li>Surfaces where any pneumatic or power-driven drilling, cutting, polishing or other mechanical breaking operation takes place should be sprayed with water or a dust suppression chemical continuously;</li> </ul>							
	<ul> <li>Any area that involves demolition activities should be sprayed with water or a dust suppression chemical immediately prior to, during and immediately after the activities so as to maintain the entire surface wet;</li> </ul>							
	<ul> <li>Where a scaffolding is erected around the perimeter of a building under construction, effective dust screens, sheeting or netting should be provided to enclose the scaffolding from the ground floor level of the building, or a canopy should be provided from the first floor level up to the highest level of the scaffolding;</li> </ul>							
	<ul> <li>Any skip hoist for material transport should be totally enclosed by impervious sheeting;</li> </ul>							
	<ul> <li>Every stock of more than 20 bags of cement or dry pulverised fuel ash (PFA) should be covered entirely by impervious sheeting or placed in an area sheltered on the top and the three sides;</li> </ul>							

	Recommeded Mitigation Measures	Location of the	Implementation	Impl	ementa	tion Sta	age <sup>(1)</sup>	Relevant
EIA Ref.		Measures	Agent	Des	С	0	Dec	Legislation and Guidelines
	<ul> <li>Cement or dry PFA delivered in bulk should be stored in a closed silo fitted with an audible high level alarm which is interlocked with the material filling line and no overfilling is allowed; and</li> </ul>							
	<ul> <li>Exposed earth should be properly treated by compaction, turfing, hydroseeding, vegetation planting or sealing with latex, vinyl, bitumen, shortcrete or other suitable surface stabiliser within six months after the last construction activity on the construction site or part of the construction site where the exposed earth lies.</li> </ul>							
Air Quality	Impact (Operational Phase)	1						1
N/A	N/A	N/A	N/A					N/A
Noise Impa	act (Construction Phase)							
5.8.1 – 5.8.4	Adoption of Quiet PMEs     To reduce the noise impacts at the affected NSRs during normal daytime working hours, mitigation measures such as adopting quiet PME and construction noise barriers are recommended.	All works areas	CEDD/Contractor		<b>√</b>			EIAO-TM
	Construction Noise Barriers							
	To alleviate the construction noise impact on the affected NSRs, construction noise barriers or enclosures would be erected to provide screening from the construction plant.							
Noise Impa	act (Operational Phase)							
5.8.5	Direct mitigation measures in the form of Vertical Noise Barriers, Cantilevered Noise Barriers, Semi-Enclosures and Full Enclosures are proposed on the Project Roads such that the noise level would be reduced to fulfil the EIAO requirements for RIW sites at:	Project roads	CEDD/Contractor			<b>√</b>		EIAO-TM
	Sau Mau Ping Road and Lin Tak Road,							
	J/O Clear Water Bay Road and On Sau Road and							
	New Clear Water Bay Road and Shun Lee Tsuen Road							

	Recommeded Mitigation Measures	Location of the	Implementation	Imp	lementa	tion St	age <sup>(1)</sup>	Relevant
EIA Ref.		Measures	Agent	Des	С	0	Dec	Legislation and Guidelines
	•							
Water Qua	lity Impact (Construction Phase)	-	1					1
6.9.1 -	Construction Site Run-off and General Construction Activities	All works areas	CEDD/Contractor		✓			ProPECC PN 1/94
6.9.13	Boring and Drilling Water							Construction Site Drainage
	<ul> <li>Water used in ground boring and drilling for site investigation or rock / soil anchoring should as far as practicable be re-circulated after sedimentation. When there is a need for final disposal, the wastewater should be discharged into storm drains via silt removal facilities.</li> </ul>							TM-DSS Water Pollution
	Wheel Washing Water							Control Ordinance
	• All vehicles and plant should be cleaned before they leave a construction site to minimize the deposition of earth, mud, debris on roads. A wheel washing bay should be provided at every site exit if practicable and wash-water should have sand and silt settled out or removed before discharging into storm drains. The section of construction road between the wheel washing bay and the public road should be paved with backfill to reduce vehicle tracking of soil and to prevent site run-off from entering public road drains.							
	Rubbish and Litter							
	<ul> <li>Good site practices should be adopted to remove rubbish and litter from construction sites so as to prevent the rubbish and litter from spreading from the site area. It is recommended to clean the construction sites on a regular basis.</li> </ul>							
	Construction Site Run-off							
	<ul> <li>The site practices outlined in ProPECC PN 1/94 "Construction Site Drainage" should be followed as far as practicable to minimise surface run-off and the chance of erosion. The following measures are recommended to protect water quality and sensitive uses of the coastal area, and when properly implemented should be sufficient to adequately control site discharges so as to avoid water quality impact.</li> </ul>							
	Surface run-off from construction sites should be discharged into storm drains via adequately designed sand/silt removal facilities							

	Recommeded Mitigation Measures	Location of the	Implementation	lmpl	ementa	tion Sta	age <sup>(1)</sup>	Relevant
EIA Ref.		Measures	Agent	Des	С	0	Dec	Legislation and Guidelines
	such as sand traps, silt traps and sedimentation basins. Channels or earth bunds or sand bag barriers should be provided on site to properly direct stormwater to such silt removal facilities. Perimeter channels at site boundaries should be provided on site boundaries where necessary to intercept storm run-off from outside the site so that it will not wash across the site. Catchpits and perimeter channels should be constructed in advance of site formation works and earthworks.							
	<ul> <li>Silt removal facilities, channels and manholes should be maintained and the deposited silt and grit should be removed regularly, at the onset of and after each rainstorm to prevent local flooding. Any practical options for the diversion and re-alignment of drainage should comply with both engineering and environmental requirements in order to provide adequate hydraulic capacity of all drains. Minimum distance of 100m should be maintained between the discharge points of construction site run-off and the existing saltwater intakes. No effluent will be discharged into typhoon shelter.</li> </ul>							
	• Construction works should be programmed to minimize soil excavation works in rainy seasons (April to September). If excavation in soil cannot be avoided in these months or at any time of year when rainstorms are likely, for the purpose of preventing soil erosion, temporary exposed slope surfaces should be covered e.g. by tarpaulin, and temporary access roads should be protected by crushed stone or gravel, as excavation proceeds. Intercepting channels should be provided (e.g. along the crest / edge of excavation) to prevent storm runoff from washing across exposed soil surfaces. Arrangements should always be in place in such a way that adequate surface protection measures can be safely carried out well before the arrival of a rainstorm.							
	<ul> <li>Earthworks final surfaces should be well compacted and the subsequent permanent work or surface protection should be carried out immediately after the final surfaces are formed to prevent erosion caused by rainstorms. Appropriate drainage like intercepting channels should be provided where necessary.</li> </ul>							
	<ul> <li>Measures should be taken to minimize the ingress of rainwater into trenches. If excavation of trenches in wet seasons is necessary, they should be dug and backfilled in short sections. Rainwater</li> </ul>							

	Recommeded Mitigation Measures	Location of the	Implementation	lmpl	ementa	tion Sta	age <sup>(1)</sup>	Relevant
EIA Ref.		Measures	Agent	Des	С	0	Dec	Legislation and Guidelines
	<ul> <li>pumped out from trenches or foundation excavations should be discharged into storm drains via silt removal facilities.</li> <li>Construction materials (e.g. aggregates, sand and fill material) on sites should be covered with tarpaulin or similar fabric during rainstorms.</li> <li>Manholes (including newly constructed ones) should always be adequately covered and temporarily sealed so as to prevent silt, construction materials or debris from getting into the drainage system, and to prevent storm run-off from getting into foul sewers. Discharge of surface run-off into foul sewers must always be prevented in order not to unduly overload the foul sewerage system.</li> <li>Good site practices should be adopted to remove rubbish and litter from construction sites so as to prevent the rubbish and litter from spreading from the site area. It is recommended to clean the</li> </ul>							
	construction sites on a regular basis.  Site Effluent  There is a need to apply to EPD for a discharge licence for							
	discharge of effluent from the construction site under the WPCO. The discharge quality must meet the requirements specified in the discharge licence. All the runoff and wastewater generated from the works areas should be treated so that it satisfies all the standards listed in the TM-DSS. The beneficial uses of the treated effluent for other on-site activities such as dust suppression, wheel washing and general cleaning etc., can minimise water consumption and reduce the effluent discharge volume. If monitoring of the treated effluent quality from the works areas is required during the construction phase of the Project, the monitoring should be carried out in accordance with the relevant WPCO licence which is under the ambit of regional office (RO) of EPD.							
6.9.14 - 6.9.16	Accidental Spillage and Potential Contamination of Surface Water and Groundwater  Contractor must register as a chemical waste producer if chemical	All works areas	CEDD/Contractor		<b>√</b>			Waste Disposal Ordinance
	wastes would be produced from the construction activities. The Waste Disposal Ordinance (Cap 354) and its subsidiary regulations							Waste Disposal (Chemical Waste)

		Location of the	Implementation	lmpl	ementa	tion Sta	ige <sup>(1)</sup>	Relevant
EIA Ref.	Recommeded Mitigation Measures	Measures	Agent	Des	С	0	Dec	Legislation and Guidelines
	in particular the Waste Disposal (Chemical Waste) (General) Regulation, should be observed and complied with for control of chemical wastes.							(General) Regulation
	<ul> <li>Any service shop and maintenance facilities should be located on hard standings within a bunded area, and sumps and oil interceptors should be provided. Maintenance of vehicles and equipment involving activities with potential for leakage and spillage should only be undertaken within the areas appropriately equipped to control these discharges.</li> </ul>							The Code of Practice on the Packaging, Labelling and Storage of Chemical Wastes
	<ul> <li>Disposal of chemical wastes should be carried out in compliance with the Waste Disposal Ordinance. The Code of Practice on the Packaging, Labelling and Storage of Chemical Wastes published under the Waste Disposal Ordinance details the requirements to deal with chemical wastes. General requirements are given as follows:</li> </ul>							
	<ul> <li>Suitable containers should be used to hold the chemical wastes to avoid leakage or spillage during storage, handling and transport;</li> </ul>							
	<ul> <li>Chemical waste containers should be suitably labelled, to notify and warn the personnel who are handling the wastes, to avoid accidents; and</li> </ul>							
	<ul> <li>Storage area should be selected at a safe location on site and adequate space should be allocated to the storage area.</li> </ul>							
6.9.17 -	Sewage Effluent from Construction Workforce	All works areas	CEDD/Contractor		✓			Water Pollution
6.9.18	<ul> <li>The construction workforce on site will generate sewage. It is recommended to provide sufficient chemical toilets in the works areas. A licensed waste collector should be deployed to clean the chemical toilets on a regular basis.</li> </ul>							Control Ordinance
	<ul> <li>Notices should be posted at conspicuous locations to remind the workers not to discharge any sewage or wastewater into the surrounding environment. Regular environmental audit of the construction site will provide an effective control of any malpractices and can encourage continual improvement of environmental performance on site. It is anticipated that sewage generation during the construction phase of the project would not cause water</li> </ul>							

		Location of the	Implementation Agent  Des C O Dec  CEDD/Contractor	Relevant				
EIA Ref.	Recommeded Mitigation Measures	Measures		Des	С	0	Dec	Legislation and Guidelines
	pollution problem after undertaking all required measures.							
6.9.19	Construction Works in Close Proximity of Inland Waters     The practices outlined in ETWB TC (Works) No. 5/2005 "Protection of natural streams/rivers from adverse impacts arising from construction works" should also be adopted where applicable to minimize the water quality impacts upon any natural streams or surface water systems. Relevant mitigation measures from the ETWB TC (Works) No. 5/2005 are listed below:	All works areas	CEDD/Contractor		<b>√</b>			Water Pollution Control Ordinance
	<ul> <li>Construction works close to the inland waters should be carried out in dry season as far as practicable where the flow in the surface channel or stream is low.</li> </ul>							
	The use of less or smaller construction plants may be specified in areas close to the water courses to reduce the disturbance to the surface water.							
	<ul> <li>Temporary storage of materials (e.g. equipment, chemicals and fuel) and temporary stockpile of construction materials should be located well away from any water courses during carrying out of the construction works.</li> </ul>							
	<ul> <li>Stockpiling of construction materials and dusty materials should be covered and located away from any water courses.</li> </ul>							
	<ul> <li>Construction debris and spoil should be covered up and/or disposed of as soon as possible to avoid being washed into the nearby water receivers.</li> </ul>							
	<ul> <li>Proper shoring may need to be erected in order to prevent soil or mud from slipping into the watercourses.</li> </ul>							
Water Qua	lity Impact (Operational Phase)							
6.9.20 - 6.9.23	Best Management Practices (BMPs) to reduce storm water and non-point source pollution have been proposed for the RIW as follows:	All works areas	CEDD/HyD	<b>✓</b>		<b>✓</b>		Water Pollution Control Ordinance
	Design Measures							
	Exposed surface shall be avoided within the RIW sites to minimize soil erosion. The development site shall be either hard paved or							

		Location of the	Implementation	lmpl	ementa	tion St	age <sup>(1)</sup>	Relevant
EIA Ref.	Recommeded Mitigation Measures	Measures	Agent	Des	С	0	Dec	Legislation and Guidelines
	covered by landscaping area where appropriate.							
	<ul> <li>The streams and channelized nullahs near the RIW sites will be retained to maintain the original flow path. The drainage system will be designed to avoid flooding.</li> </ul>							
	<ul> <li>Green areas / tree / shrub planting etc. will be introduced along roadside amenity strips and central dividers as far as possible, which can help to reduce soil erosion.</li> </ul>							
	Evergreen trees species, which in general generate relatively smaller amount of fallen leaves, should be selected where possible.							
	Devices/ Facilities to Control Pollution							
	<ul> <li>Screening facilities such as standard gully grating and trash grille, with spacing which is capable of screening off large substances such as fallen leaves and rubbish should be provided at the inlet of drainage system.</li> </ul>							
	<ul> <li>Road gullies with standard design and silt traps and oil interceptors should be incorporated during the detailed design to remove particles present in stormwater runoff, where appropriate.</li> </ul>							
	Administrative Measures							
	<ul> <li>Good management measures such as regular cleaning and sweeping of road surface/ open areas are suggested. The road surface/ open area cleaning should also be carried out prior to occurrence rainstorm.</li> </ul>							
	<ul> <li>Manholes, as well as stormwater gullies, ditches provided at the Project sites should be regularly inspected and cleaned (e.g. monthly). Additional inspection and cleansing should be carried out before forecast heavy rainfall.</li> </ul>							
Waste Mana	agement Implication (Construction Phase)							
7.6.1 – 7.6.3	Good Site Practices	All works areas	CEDD/Contractor		✓			Waste Disposal Ordinance
	<ul> <li>Appropriate waste handling, transportation and disposal methods for all waste arising generated during the construction works for the Project should be implemented to ensure that construction wastes do not enter the nearby streams or drainage channel.</li> </ul>							DEVB TCW No. 6/2010, ETWB
	It is anticipated that adverse impacts would not arise on the							TCW No. 19/2005

FIA Def		Location of the Implementation	Implementation	lmpl	ementa	age <sup>(1)</sup>	Relevant	
EIA Ref.	Recommeded Mitigation Measures	Measures	Agent	Des	С	0	Dec	Legislation and Guidelines
	construction site, provided that good site practices are strictly followed. Recommendations for good site practices during the construction activities include:							
	<ul> <li>Nomination of approved personnel, such as a site manager, to be responsible for good site practices, and making arrangements for collection of all wastes generated at the site and effective disposal to an appropriate facility.</li> </ul>							
	<ul> <li>Training of site personnel in proper waste management and chemical waste handling procedures.</li> </ul>							
	<ul> <li>Provision of sufficient waste reception/ disposal points, of a suitable vermin-proof design that minimises windblown litter.</li> </ul>							
	<ul> <li>Arrangement for regular collection of waste for transport off- site and final disposal.</li> </ul>							
	<ul> <li>Appropriate measures to minimise windblown litter and dust during transportation of waste by either covering trucks or by transporting wastes in enclosed containers.</li> </ul>							
	<ul> <li>Regular cleaning and maintenance programme for drainage systems, sumps and oil interceptors.</li> </ul>							
	<ul> <li>A recording system for the amount of wastes generated, recycled and disposed (including the disposal sites) should be proposed.</li> </ul>							
	<ul> <li>A Waste Management Plan should be prepared and should be submitted to the Engineer for approval. One may make reference to ETWB TCW No. 19/2005 for details.</li> </ul>							
	<ul> <li>In order to monitor the disposal of C&amp;D materials at landfills and public filling areas, as appropriate, and to control fly tipping, a trip- ticket system should be included as one of the contractual requirements to be implemented by an Environmental Team undertaking the Environmental Monitoring and Audit work. One may take reference to DEVB TCW No.6/2010 for details.</li> </ul>							
7.6.4 – 7.6.5	Waste Reduction Measures     Good management and control of construction site activities/	All works areas	CEDD/Contractor	✓	✓			Waste Disposal Ordinance

		Location of the	Implementation	lmpl	ementa	tion Sta	age <sup>(1)</sup>	Relevant
EIA Ref.	Recommeded Mitigation Measures	Measures	Agent	Des	С	0	Dec	Legislation and Guidelines
	processes can minimise the generation of waste. Waste reduction is best achieved at the planning and design stage, as well as by ensuring the implementation of good site practices. Recommendations to achieve waste reduction include:							ETWB TCW No. 19/2005
	<ul> <li>Segregate and store different types of construction related waste in different containers, skips or stockpiles to enhance reuse or recycling of materials and their proper disposal.</li> </ul>							
	<ul> <li>Provide separate labelled bins to segregate recyclable waste such as aluminium cans from other general refuse generated by the work force, and to encourage collection by individual collectors.</li> </ul>							
	<ul> <li>Any unused chemicals or those with remaining functional capacity shall be recycled.</li> </ul>							
	<ul> <li>Maximising the use of reusable steel formwork to reduce the amount of C&amp;D materials.</li> </ul>							
	<ul> <li>Prior to disposal of C&amp;D waste, it is recommended that wood, steel and other metals shall be separated for re-use and / or recycling to minimise the quantity of waste to be disposed of to landfill.</li> </ul>							
	<ul> <li>Adopt proper storage and site practices to minimise the potential for damage to, or contamination of, construction materials.</li> </ul>							
	<ul> <li>Plan the delivery and stock of construction materials carefully to minimise the amount of waste generated.</li> </ul>							
	<ul> <li>Minimize over ordering of concrete, mortars and cement grout by doing careful check before ordering.</li> </ul>							
	In addition to the above measures, other specific mitigation measures are recommended below to minimise environmental impacts during handling, transportation and disposal of wastes.							
7.6.6 – 7.6.8	Construction and Demolition Materials  The CSD materials generated from site clearance, demolition of	All works areas	CEDD/Contractor		<b>✓</b>			Waste Disposal Ordinance
	The C&D materials generated from site clearance, demolition of existing roads, slope excavation works, and construction of new							Waste Disposal

		Location of the	Implementation	lmpl	ementa	tion Sta	ige <sup>(1)</sup>	Relevant
EIA Ref.	Recommeded Mitigation Measures	Measures	Agent	Des	С	0	Dec	Legislation and Guidelines
	roads, retaining wall and piling works should be sorted on-site into inert C&D materials (that is, public fill) and C&D waste. To minimise the impact resulting from collection and transportation of C&D							(Chemical Waste) (General) Regulation
	materials as far as practicable. C&D waste, such as wood, plastic, steel and other metals should be reused or recycled and, as a last resort, disposed to landfill. A suitable area should be designated within the site for temporary stockpiling of C&D materials and to facilitate the sorting process. Within the stockpile areas, the following measures should be taken to control potential environmental impacts or nuisance:							Public Health and Municipal Services Ordinance (Cap. 132) - Public Cleansing and Prevention of
	<ul> <li>Waste such as soil should be handled and stored well to ensure secure containment;</li> </ul>							Nuisances Regulation
	- Covering material during heavy rainfall;							Land
	<ul> <li>Stockpiling area should be provided with covers and water spraying system to prevent materials from wind-blown or being washed away;</li> </ul>							(Miscellaneous Provisions) Ordinance
	- Locating stockpiles to minimise potential visual impacts; and							Code of Practice on the Packaging,
	- Minimising land intake of stockpile areas as far as possible.							Labelling and
	General Refuse							Storage of Chemical Wastes
	<ul> <li>General refuse should be stored in enclosed bins or compaction units separate from C&amp;D materials. A reputable waste collector should be employed by the contractor to remove general refuse from the site, separately from C&amp;D materials. An enclosed and covered area is preferred to reduce the occurrence of 'wind blown' light material.</li> </ul>							Packaging, Labelling and Storage of Chemical Wastes
	<u>Chemical Wastes</u>							
	• If chemical wastes were to be produced at the construction site, the Contractor would be required to register with the EPD as a Chemical Waste Producer, and to follow the guidelines stated in the Code of Practice on the Packaging, Labelling and Storage of Chemical Wastes. Good quality containers compatible with the chemical wastes should be used, and incompatible chemicals should be stored separately. Appropriate labels should be securely attached on each chemical waste container indicating the							

		Location of the	Implementation	lmpl	ementa	tion Sta	age <sup>(1)</sup>	Relevant
EIA Ref.	Recommeded Mitigation Measures	Measures	Agent	Des	С	0	Dec	Legislation and Guidelines
	corresponding chemical characteristics of the waste such as explosive, flammable, oxidizing, irritant, toxic, harmful, corrosive, etc. The Contractor shall use a licensed collector to transport the chemical wastes. The licensed collector shall deliver the waste to the Chemical Waste Treatment Centre at Tsing Yi, or other licensed facility, in accordance with the Waste Disposal (Chemical Waste) (General) Regulation.							
Waste Mar	nagement Implication (Operational Phase)							
N/A	N/A	N/A	N/A					
Land Cont	amination (Construction Phase)							
N/A	N/A	N/A	N/A					
Land Cont	amination (Operational Phase)			•			•	
N/A	N/A	N/A	N/A					
Ecological	Impact (Terrestrial) (Construction Phase)			•			•	
9.13.2- 9.13.5	Measures to Avoid/ Minimize Impacts to Flora Species of Conservation Importance     Within the Project Site boundary, two flora species of conservation importance (Incense Tree and Luofushan Joint-fir) would be subject to direct impacts. A detailed vegetation survey should be conducted by a qualified ecologist / botanist within the Project Site boundary.	All works areas	CEDD/Contractor		<b>√</b>			EIAO-TM
	• A Transplantation Proposal should be prepared by a qualified ecologist / botanist with detailed findings of the vegetation survey (i.e. number and locations of the affected individuals, assessment of the suitability and / or practicality of the transplantation) and locations of receptor site(s), transplantation methodology, implementation programme of transplantation, post-transplantation monitoring and maintenance programme. The proposal should be submitted to and approved by AFCD prior to commencement of any works (including ground investigation. The approved transplantation works should be supervised by a qualified botanist / horticulturist / Certified Arborist with relevant experience in transplantation, a 3-year monitoring and maintenance programme							

		Location of the Implementation		lmpl	ementa	tion Sta	age <sup>(1)</sup>	Relevant
EIA Ref.	Recommeded Mitigation Measures	Measures	Agent	Des	С	0	Dec	Legislation and Guidelines
	of the transplanted species should be conducted to ensure the establishment of the transplanted trees.  • Hoarding or fencing should be erected around the works areas during the construction phase to restrict access, to adjacent habitats supporting flora species of conservation importance, by site workers and to reduce human disturbance.							
9.13.6- 9.13.8	Measures to Avoid/ Minimize Habitat Loss to Woodland and Plantation  Habitat loss could be avoided in the first instance by retaining existing vegetation wherever possible, particularly mature and semi-mature trees present within the works areas. Any trees retained should be adequately protected during construction phase to promote their health and longevity. Areas which would be temporarily affected by construction activities (i.e. slope works) should be reinstated after completing the construction works.  Hoarding or fencing should be erected around the works areas during construction phase to restrict access to natural habitats adjacent to works areas by site workers.	All works areas	CEDD/Contractor	*	·			EIAO-TM
9.13.9- 9.13.12	<ul> <li>Measures to Minimise Disturbance from Construction Activities</li> <li>Construction dust should be suppressed to avoid and minimize the dust covering leaves of plants that would affect their photosynthesis, and thus their health and growth:         <ul> <li>Regular spraying of haul roads.</li> <li>Proper storage of construction materials.</li> <li>Covering trucks or transporting wastes in enclosed containers to minimize windblown litter and dust during transportation of waste.</li> </ul> </li> <li>Noise impact during construction phase should be avoided and minimized to reduce the disturbance to the habitats adjacent to the works areas:         <ul> <li>Machines and plant (e.g. trucks) that may be in intermittent use should be shut down between work periods or should be throttled down to a minimum.</li> <li>Machines and plants known to emit strong directional noise</li> </ul> </li> </ul>	All works areas	CEDD/Contractor		✓			EIAO-TM

		Location of the Implementation Imp	Agent Des C O Dec	Relevant				
EIA Ref.	Recommeded Mitigation Measures	Measures		Des	С	0	Dec	Legislation and Guidelines
	should, wherever possible, be orientated so that the noise is directed away from the nearby habitats.							
	<ul> <li>Material stockpiles and other structures should be effectively utilized, wherever practicable, in screening noise from on-site construction activities.</li> </ul>							
	<ul> <li>Using Quiet Mechanical Plant (QMP) to limit noise emissions at source.</li> </ul>							
	<ul> <li>QMP and other machines and plants (e.g. air compressors, concrete pumps) should be covered by noise enclosure to further reduce noise impact.</li> </ul>							
	Through night-time lighting control during construction phase, glare disturbance to wildlife would be controlled.							
9.13.13	Measures to Minimise Pollution to Watercourses	All works areas	CEDD/Contractor		<b>√</b>			EIAO-TM
	Good site practices should be adopted to avoid any pollution from entering the watercourses. Practices to minimize surface runoff and to reduce suspended solid levels should be undertaken.							
	<ul> <li>Drainage arrangements should include sediment traps to collect and control construction run-off.</li> </ul>							
	<ul> <li>All works and storage area should be restricted to the site boundary.</li> </ul>							
	<ul> <li>General refuse and construction wastes should be collected and disposed of in a timely and appropriate manner.</li> </ul>							
	<ul> <li>Regular check of the construction boundary to avoid unmitigated impacts imposed on nearby watercourse.</li> </ul>							
Ecological	I Impact (Terrestrial) (Operational Phase)		1			l	I	l
9.13.14	Measures to Minimize Impacts from Noise Barriers	All works areas	CEDD/Contractor			✓		EIAO-TM
	<ul> <li>During the operational phase, the road networks and associated noise barriers may result in bird collision and mortality. Mitigation measures such as use of tinted materials and superimposing dark patterns or strips on the barrier, as per EPD / Highways Department requirements would be employed to minimise incidents</li> </ul>							

		Location of the Implementation			lementa	ation Sta	age <sup>(1)</sup>	Relevant
EIA Ref.	Recommeded Mitigation Measures	Measures Agent		Des	С	0	Dec	Legislation and Guidelines
	of mortality from collision.							
Landscape	e and Visual (Construction Phase)							
10.10.4 (Table 10.9)	All existing trees to be retained shall be carefully protected during construction.	All works areas	CEDD/Contractor	<b>*</b>	<b>✓</b>			DEVB TC (W) No.10/2013
10.10.4	Tree Transplantation	All works areas	CEDD/Contractor	✓	✓			ETWB TCW No.
(Table 10.9)	Detailed transplanting proposal will be submitted to relevant government departments for approval in accordance with ETWB TCW No. 29/2004,							29/2004 DEVB TC (W) No.7/2015
	DEVB TC (W) No.7/2015 and "Guidelines on Tree Transplanting", GLTMS of DEVB.							Guidelines on Tree Transplanting, GLTMS of DEVB
10.10.4	Erection of decorative screen hoarding for reducing visual impacts	All works areas	CEDD/Contractor		✓			EIAO-TM
(Table 10.9)								
10.10.4	Measures to avoid / minimize impacts to flora species of conservation	All works areas	CEDD/Contractor	✓	✓			EIAO-TM
(Table 10.9)	importance.							
Landscape	e and Visual (Operational Phase)							
10.10.4 (Table	Compensatory tree planting for loss of existing trees (Compensation for loss of road side amenity )	All works areas	Design and Construction Stage - CEDD	<b>√</b>	<b>✓</b>	<b>✓</b>		DEVB TC (W) No.7/2015
10.10)			Operational Stage – HyD/LCSD					GEO publication No. 1/2011
10.10.4 (Table	Compensatory woodland planting	All works areas	Design and Construction Stage -	<b>✓</b>	<b>✓</b>	<b>~</b>		DEVB TC (W) No.7/2015
10.10)			CEDD Operational Stage – HyD/ArchSD					GEO publication No. 1/2011

		Location of the	Implementation	lmp	lementa	ation Sta	age <sup>(1)</sup>	Relevant
EIA Ref.	Recommeded Mitigation Measures	Measures	Agent	Des	С	0	Dec	Legislation and Guidelines
10.10.4 (Table 10.10)	Compensatory shrub mix planting	All works areas	Design and Construction Stage - CEDD Operational Stage – HyD	✓	<b>√</b>	<b>✓</b>		DEVB TC (W) No.7/2015 GEO publication No. 1/2011
10.10.4 (Table 10.10)	Hydro-seeding planting with shrub seed mix	All works areas	Design and Construction Stage - CEDD Operational Stage – HyD	✓	✓	✓		DEVB TC (W) No.7/2015 GEO publication No. 1/2011
10.10.4 (Table 10.10)	Tall buffer advance screen tree / shrub / climber planting	All works areas	Design and Construction Stage - CEDD Operational Stage – HyD	✓	✓	✓		DEVB TC (W) No.7/2015 GEO publication No. 1/2011
10.10.4 (Table 10.10)	Planting of road verges, central divider and around structures	All works areas	Design and Construction Stage - CEDD Operational Stage - HyD, LCSD	✓	✓	✓		ETWB(W) No. 2/2004 Subject to ACABAS approval
10.10.4 (Table 10.10)	Reinstate modified watercourse	All works areas	Design and Construction Stage - CEDD Operational Stage - DSD	<b>✓</b>	<b>✓</b>	<b>√</b>		EIAO-TM
10.10.4 (Table 10.10)	Provision of visually pleasing aesthetic treatment on noise barriers ( with climbers provided if space available) and enclosures	All works areas	Design and Construction Stage - CEDD Operational Stage - HyD	✓	✓	✓		ETWB(W) No. 2/2004 Subject to ACABAS approval
10.10.4 (Table 10.10)	Hard Landscape Treatment Carriageway, Structures and Roadside Furniture (for example, pleasing aesthetic finishing of retaining wall)	All works areas	Design and Construction Stage - CEDD	<b>√</b>	<b>√</b>	<b>√</b>		ETWB(W) No. 10/2005 Subject to

		Location of the	Implementation	Imp	lementa	ation Sta	age <sup>(1)</sup>	Relevant
EIA Ref.	Recommeded Mitigation Measures	Measures	Agent	Des	С	0	Dec	Legislation and Guidelines
			Operational Stage – HyD/LCSD/ArchSD					ACABAS approval
10.10.4 (Table 10.10)	Planting of toe planters for slope enhancement	All works areas	Design and Construction Stage - CEDD Operational Stage - LCSD	✓	<b>√</b>	✓		EIAO-TM GEO publication No. 1/2011
10.10.4 (Table 10.10)	Planting of berm planters/ planting strips for slope enhancement	All works areas	Design and Construction Stage - CEDD Operational Stage – HyD	<b>√</b>	<b>√</b>	<b>√</b>		EIAO-TM GEO publication No. 1/2011
Landfill Ga	s Hazard (Construction Phase)							
11.9.2 - 11.9.4	<ul> <li>Contractors shall note the possible presence of landfill gas in the ground (even if it is unlikely) and shall take this into account in the design, construction of the proposed works.</li> <li>A Safety Officer or an appropriately qualified person, trained in the use of gas detection equipment, landfill gas related hazards and the appropriate actions to take in the event of adverse circumstances, shall be present on site throughout the works, in particular, when works are undertaken below ground.</li> <li>The contractor shall take cognizance of the presence of surface water and leachate management system and landfill gas management systems near the proposed works area. The contractor shall take all reasonable care to avoid any damage, loss, injury, interruption or impairment of the integrity of the landfill facilities within the works limits, storage area and across road area. The contractor shall also liaise and seek EPD and their landfill contractor – Hong Kong Landfill Restoration Group Limited (HKLRG) agreement on site arrangement before carrying out the proposed work.</li> </ul>	Works areas within landfill consultation zones	CEDD/Contractor		<b>*</b>	•		EPD's Landfill Gas Hazard Assessment Guidance Note
11.9.5 - 11.9.11	Safety Measures  The contractor shall be aware of, and inform all workers accordingly, that methane and carbon dioxide is always likely to be	Works areas within landfill consultation zones	CEDD/Contractor		<b>✓</b>			EPD's Landfill Gas Hazard Assessment

		Location of the	Implementation	lmpl	ementa	tion Sta	age <sup>(1)</sup>	Relevant
EIA Ref.	Recommeded Mitigation Measures	Measures	Agent	Des	С	0	Dec	Legislation and Guidelines
	<ul> <li>Present in the soil voids.</li> <li>All personnel working on site and all visitors to the site be informed of the nearby landfill site and the possibility of landfill gas in the vicinity of the proposed works area. Safety warning notices shall be posted.</li> <li>No worker shall be allowed to work alone at any time inside the trenches or joint bays or near to any excavation. At least one other worker shall be available to assist in a rescue in an emergency case.</li> <li>Smoking and naked flames shall be strictly prohibited within the site or confined space if any. 'No Smoking' and 'No Naked Flame' notices shall be posted prominently at the site entrance and other conspicuous locations.</li> <li>All electrical equipment, such as motors and extension cords, shall be intrinsically safe.</li> <li>Adequate safely equipment shall be available at all times. This includes but is not limited to fire extinguishing equipment, breathing apparatus and personal protective equipment.</li> <li>In the event of working inside a confined space is required, sufficient approved resuscitation equipment, breathing apparatus and safety torches shall be available. Persons involved in or supervising such work shall be trained and practiced for the use of such equipment. A permit-to-work system for entry into confined space shall be established by an approved qualified person and consistently enforced. All relevant Ordinances, Legislations, Guidelines and Codes of Practice pertaining to work in confined space must be strictly adhered to.</li> </ul>							Guidance Note Labour Department's Code of Practice for Safety and Health at Work in Confined Space
11.9.12- 11.9.16	Monitoring The works area shall be monitored periodically during construction for the presence of methane, carbon dioxide and oxygen using gas detection equipment. The gas detection equipment shall be an intrinsically safe portable instrument, appropriately calibrated and capable of measuring the following gases in the ranges indicated below:  — Methane  0 – 100% LEL and 0 – 100% v/v;	Works areas within landfill consultation zones	CEDD/Contractor		<b>*</b>			EPD's Landfill Gas Hazard Assessment Guidance Note

EIA Ref.		Location of the	Implementation	Implementation Stage <sup>(1)</sup>				Relevant
	Recommeded Mitigation Measures	Measures	Agent	Des	С	0	Dec	Legislation and Guidelines
	− Carbon dioxide 0 − 100%; and							
	− Oxygen 0 − 21%.							
	During construction, monitoring of excavations shall be undertaken as follows:							
	For excavation deeper than 1 m, measurements shall be made:							
	<ul> <li>At the ground surface before excavation commences;</li> </ul>							
	<ul> <li>Immediately before any worker enters an excavation;</li> </ul>							
	<ul> <li>At the beginning of each working day for the entire period the excavation remains open; and</li> </ul>							
	Periodically through the working day whilst workers are in the excavation.							
	For excavation between 300 mm and 1 m deep, measurements shall be made:							
	<ul> <li>Directly after the excavation has been completed; and</li> </ul>							
	<ul> <li>Periodically whilst the excavation remains open.</li> </ul>							
	For excavation less than 300 mm, monitoring may be omitted at the discretion of the Safety Officer or other appropriate qualified person.							
	The monitoring frequency and area to be monitored shall be set down prior to commencement of ground works either by the Safety Officer or by an appropriately qualified person.							
	<ul> <li>Monitoring should be undertaken by the Safety Officer or by an appropriately qualified person. The monitoring results shall be recorded and kept on site and shall be readily available at all times for inspection by the relevant authority.</li> </ul>							
	<ul> <li>Depending upon the results of measurements, actions will vary.         Actions shall be set down by the Safety Officer or other appropriately qualified person prior to commencement of occupancy of the proposed works area.     </li> </ul>							

			Location of the	Implementation	Implementation Stage <sup>(1)</sup>				Relevant
EIA Ref.		Recommeded Mitigation Measures	Measures	Agent	Des	С	0	Dec	Legislation and Guidelines
11.10.2 – 11.10.3	•	The presence of landfill gas should be assumed at all times by maintenance workers.	Works areas within landfill consultation	Maintenance contractor/Utility			✓		EPD's Landfill Gas Hazard
	•	All maintenance workers inspecting any manhole should be fully trained in the issue of landfill gas hazard.	zones	companies					Assessment Guidance Note
	•	Any manhole which is large enough to permit to access to personnel should be subject to safe entry procedures.							Labour Department's
	•	Working in confined spaces is controlled by the Factories and Industrial Undertakings (Confined Spaces) Regulations of the Factories and Industrial Undertakings Ordinance. Following the Code of Practice on Safety and Health at Work in Confined Spaces (Labour Department, Hong Kong) maintains compliance with the above regulations.							Code of Practice for Safety and Health at Work in Confined Space
	•	A strictly regulated "work permit procedure" should be implemented and the relevant safety procedures must be rigidly followed.							
	•	Adequate communication with maintenance staff should be maintained with respect to landfill gas hazard.							
	•	Utility companies should undertake a landfill gas surveillance exercise at the utility manholes/inspection chambers.							
	•	Undertaken using an intrinsically safe portable instrument, appropriately calibrated and capable of measuring the following gases in the ranges indicated:							
		<ul> <li>Methane 0 − 100% LEL and 0 − 100% v/v;</li> </ul>							
		− Carbon dioxide 0 − 100%; and							
		− Oxygen 0 − 21%.							
	•	Undertaken for the duration of the site occupancy, or until such time that EPD agrees that surveillance is no longer required.							
	•	Depending on the results of the measurements, actions required will vary and should be set down by appropriately qualified person.							

Note:

<sup>(1)</sup> Des = Design; C = Construction; O = Operation; Dec = Decommissioning

## Appendix 4.1

Action and Limit Level

#### **Action and Limit Level**

#### Action and Limit Level for Noise Monitoring

		Limit Level (dB(A))						
Monitoring Station	Action Level	0700-1900 hrs on normal weekdays	0700-2300 hrs on holidays (including Sundays); and 1900-2300 hrs on all days <sup>2</sup>	2300-0700 hrs of all days <sup>2</sup>				
NMC01	When one documented complaint is received	65 / 70 <sup>1</sup>						
NMC02		When one 75						
NMC03		75	60 / 65 / 70 <sup>3</sup>	45 / 50 / 55 <sup>3</sup>				
NMC04		75						
NMC05		75						

Remark 1: Limit level of NMC01 - Kei Shun Special School reduce to 65 dB (A) during examination periods if any.

Remark 2: Construction noise during restricted hours is under the control of Noise Control Ordinance Limit Level to be selected based on Area Sensitivity Rating.

Remark 3: Limit Level for restricted hour monitoring shall act as reference level only. Investigation would be conducted on CNP compliance if exceedance recorded during restricted hour noise monitoring period.

# Baseline Level for Noise Monitoring (For reference and calculation of Construction Noise Levels (CNLs))

		Baseline Level (dB(A))					
Monitoring Station	Action Level	0700-1900 hrs on normal weekdays	0700-2300 hrs on holidays (including Sundays); and 1900- 2300 hrs on all days	2300-0700 hrs of all days			
NMC01		69.3	69.0	66.6			
NMC02	When one	72.0	66.3	68.6			
NMC03	documented complaint is	78.2	77.9	73.8			
NMC04	received	66.6	64.0	62.1			
NMC05		61.8	59.8	57.9			

All the Construction Noise Levels (CNLs) reported in this report were adjusted with the corresponding baseline level (i.e. Measured Leq - Baseline Leq = CNL), in order to facilitate the interpretation of the noise exceedance.



#### Action and Limit Level for Air Quality Monitoring

Monitoring Locations	1-hour TSP Level inµg/m3				
	Action Level	Limit Level			
NCWBR_AMS-1	284.4	500.0			
NCWBR_AMS-2	282.4	500.0			
NCWBR_AMS-3	287.9	500.0			
NCWBR_AMS-4	281.6	500.0			
NCWBR_AMS-5	270.0	500.0			
LTR_AMS-1	272.1	500.0			
LTR_AMS-2	281.1	500.0			
LTR_AMS-3	285.1	500.0			

#### Action and Limit Level for Water Monitoring

Monitoring Station	Surfa	ce pH	Surface DO Surface (mg/L) Turbidity (NTU)		Surface SS (mg/L)			
	Action	Limit	Action	Limit	Action Limit		Action	Limit
	Level	Level	Level	Level	Level	Level	Level	Level
E	-	-	-	-	-	-	-	-
	Beyond	Beyond						
F	the range	the range	5.8	5.5	24.4	32.7	17.0	23.8
	of 6.6-8.4	of 6.5-8.5						
Н	-	-	-	-	-	-	-	-
	Beyond	Beyond						
I	the range	the range	5.5	5.4	206.9	214.2	172.8	201.4
	of 6.6-8.4	of 6.5-8.5						

#### \*Remarks:

The value of 1.0mg/L was taken as the value for measurement with suspended solid level of <1.0mg/L for Action and Limit level calculation.

It is recommended that upstream monitoring station (monitoring station E and H) would be taken as control reference for exceedance investigation only. Action and limit level would not be establish using the baseline data.



### Appendix 4.2

Copies of Calibration Certificates

# Calibration Certificate

Certificate Number 2020014198

Customer:

Lam Geotechnics Ltd

Model NumberLxT SEProcedure NumberD0001.8384Serial Number0006307TechnicianRon HarrisTest ResultsPassCalibration Date28 Dec 2020

Initial Condition As Manufactured Calibration Due

Temperature 23.25 °C  $\pm$  0.25 °C Description Sound Expert LxT Humidity 51.6 %RH  $\pm$  2.0 %RH

Static Pressure

Class 1 Sound Level Meter Firmware Revision: 2.404

Evaluation Method Tested with: Data reported in dB re 20 μPa.

Larson Davis PRMLxT1L. S/N 070008

PCB 377B02. S/N 325638 Larson Davis CAL200. S/N 9079 Larson Davis CAL291. S/N 0108

**Compliance Standards** Compliant to Manufacturer Specifications and the following standards when combined with

Calibration Certificate from procedure D0001.8378:

IEC 60651:2001 Type 1 ANSI S1.4-2014 Class 1
IEC 60804:2000 Type 1 ANSI S1.4 (R2006) Type 1
IEC 61252:2002 ANSI S1.11 (R2009) Class 1

IEC 61260:2001 Class 1 ANSI S1.25 (R2007)

IEC 61672:2013 Class 1 ANSI S1.43 (R2007) Type 1

Issuing lab certifies that the instrument described above meets or exceeds all specifications as stated in the referenced procedure (unless otherwise noted). It has been calibrated using measurement standards traceable to the International System of Units (SI) through the National Institute of Standards and Technology (NIST), or other national measurement institutes, and meets the requirements of ISO/IEC 17025:2017.

Test points marked with a ‡ in the uncertainties column do not fall within this laboratory's scope of accreditation.

The quality system is registered to ISO 9001:2015.

This calibration is a direct comparison of the unit under test to the listed reference standards and did not involve any sampling plans to complete. No allowance has been made for the instability of the test device due to use, time, etc. Such allowances would be made by the customer as needed.

The uncertainties were computed in accordance with the ISO Guide to the Expression of Uncertainty in Measurement (GUM). A coverage factor of approximately 2 sigma (k=2) has been applied to the standard uncertainty to express the expanded uncertainty at approximately 95% confidence level.

This report may not be reproduced, except in full, unless permission for the publication of an approved abstract is obtained in writing from the organization issuing this report.

Correction data from Larson Davis LxT Manual for SoundTrack LxT & SoundExpert Lxt, I770.01 Rev J Supporting Firmware Version 2.301, 2015-04-30

LARSON DAVIS - A PCB PIEZOTRONICS DIV. 1681 West 820 North Provo,UT 84601,United States 716-684-0001

2020-12-28T13:05:57





85.71 kPa

± 0.13 kPa

#### Certificate Number 2020014198

For 1/4" microphones, the Larson Davis ADP024 1/4" to 1/2" adaptor is used with the calibrators and the Larson Davis ADP043 1/4" to 1/2" adaptor is used with the preamplifier.

Calibration Check Frequency: 1000 Hz; Reference Sound Pressure Level: 114 dB re 20 µPa

Periodic tests were performed in accordance with precedures from IEC 61672-3:2013 / ANSI/ASA S1.4-2014/Part3.

No Pattern approval for IEC 61672-1:2013 / ANSI/ASA S1.4-2014/Part 1 available.

The sound level meter submitted for testing successfully completed the periodic tests of IEC 61672-3:2013 / ANSI/ASA S1.4-2014/Part 3, for the environmental conditions under which the tests were performed. However, no general statement or conclusion can be made about conformance of the sound level meter to the full specifications of IEC 61672-1:2013 / ANSI/ASA S1.4-2014/Part 1 because (a) evidence was not publicly available, from an independent testing organization responsible for pattern approvals, to demonstrate that the model of sound level meter fully conformed to the class 1 specifications in IEC 61672-1:2013 / ANSI/ASA S1.4-2014/Part 1 or correction data for acoustical test of frequency weighting were not provided in the Instruction Manual and (b) because the periodic tests of IEC 61672-3:2013 / ANSI/ASA S1.4-2014/Part 3 cover only a limited subset of the specifications in IEC 61672-1:2013 / ANSI/ASA S1.4-2014/Part 1.

Standards Used					
Description	Cal Date	Cal Due	Cal Standard		
Larson Davis CAL291 Residual Intensity Calibrator	2020-09-18	2021-09-18	001250		
Hart Scientific 2626-S Humidity/Temperature Sensor	2020-05-12	2021-05-12	006943		
Larson Davis CAL200 Acoustic Calibrator	2020-07-21	2021-07-21	007027		
Larson Davis Model 831	2020-03-02	2021-03-02	007182		
PCB 377A13 1/2 inch Prepolarized Pressure Microphone	2020-03-05	2021-03-05	007185		
SRS DS360 Ultra Low Distortion Generator	2020-04-14	2021-04-14	007635		
Larson Davis 1/2" Preamplifier for Model 831 Type 1	2020-10-06	2021-10-06	PCB0004783		

#### **Acoustic Calibration**

Measured according to IEC 61672-3:2013 10 and ANSI S1.4-2014 Part 3: 10

Measurement	Test Result [dB]	Lower Limit [dB]	Upper Limit [dB]	Expanded Uncertainty [dB]	Result	
1000 Hz	114.01	113.80	114.20	0.14	Pass	

### **Loaded Circuit Sensitivity**

Measurement	Test Result [dB re 1 V / Pa]	Lower Limit [dB re 1 V / Pa]	Upper Limit [dB re 1 V / Pa]	Expanded Uncertainty [dB]	Result	
1000 Hz	-27.74	-29.61	-26.24	0.14	Pass	

-- End of measurement results--







2020-12-28T13:05:57 Page 2 of 3 D0001.8406 Rev E

#### Certificate Number 2020014198

### **Acoustic Signal Tests, C-weighting**

Measured according to IEC 61672-3:2013 12 and ANSI S1.4-2014 Part 3: 12 using a comparison coupler with Unit Under Test (UUT) and reference SLM using slow time-weighted sound level for compliance to IEC 61672-1:2013 5.5; ANSI S1.4-2014 Part 1: 5.5

Frequency [Hz]	Test Result [dB]	Expected [dB]	Lower Limit [dB]	Upper Limit [dB]	Expanded Uncertainty [dB]	Result
125	-0.18	-0.20	-1.20	0.80	0.23	Pass
1000	0.16	0.00	-0.70	0.70	0.23	Pass
8000	-3.19	-3.00	-5.50	-1.50	0.32	Pass

<sup>--</sup> End of measurement results--

### **Self-generated Noise**

Measured according to IEC 61672-3:2013 11.1 and ANSI S1.4-2014 Part 3: 11.1

Measurement	Test Result [dB]	
A-weighted	40.20	

-- End of measurement results--

-- End of Report--

Signatory: Ron Harris

LARSON DAVIS - A PCB PIEZOTRONICS DIV. 1681 West 820 North Provo,UT 84601,United States 716-684-0001

2020-12-28T13:05:57







### 綜合試驗有限公司 SOILS & MATERIALS ENGINEERING CO., LTD.

香港新界葵涌永基路22-24號好爸爸創科大廈 Good Ba Ba Hitech Building, Nos. 22-24 Wing Kei Road, Kwai Chung, New Territories, Hong Kong Tel: (852) 2873 6860 Fax: (852) 2555 7533 E-mail: smec@cigismec.com Website: www.cigismec.com



2



### CERTIFICATE OF CALIBRATION

Certificate No.:

20CA1119 02-01

Page:

of

Item tested

Description:

Acoustical Calibrator (Class 1)

Manufacturer: Type/Model No.: Larson Davis CAL200

Serial/Equipment No.:

13437

Adaptors used:

-

Item submitted by

Curstomer:

Lam Environmental Services Limited.

Address of Customer:

\_

Request No.: Date of receipt:

19-Nov-2020

Date of test:

20-Nov-2020

#### Reference equipment used in the calibration

Description:	Model:	Serial No.	Expiry Date:	Traceable to:
Lab standard microphone	B&K 4180	2341427	11-May-2021	SCL
Preamplifier	B&K 2673	2743150	03-Jun-2021	CEPREI
Measuring amplifier	B&K 2610	2346941	03-Jun-2021	CEPREI
Signal generator	DS 360	33873	19-May-2021	CEPREI
Digital multi-meter	34401A	US36087050	19-May-2021	CEPREI
Audio analyzer	8903B	GB41300350	18-May-2021	CEPREI
Universal counter	53132A	MY40003662	18-May-2021	CEPREI

### Ambient conditions

Temperature:

22 ± 1 °C

Relative humidity:

55 ± 10 %

Air pressure:

1005 ± 5 hPa

#### Test specifications

- The Sound Calibrator has been calibrated in accordance with the requirements as specified in IEC 60942 1997 Annex B and the lab calibration procedure SMTP004-CA-156.
- 2, The calibrator was tested with its axis vertical facing downwards at the specific frequency using insert voltage technique.
- 3, The results are rounded to the nearest 0.01 dB and 0.1 Hz and have not been corrected for variations from a reference pressure of 1013.25 hectoPascals as the maker's information indicates that the instrument is insensitive to pressure changes.

### Test results

Details of the performed measurements are presented on page 2 of this certificate.

Approved Signatory:

Date: 21-Nov-2020

Company Chop:

Comments: The results reported in this certificate refer to the condition of the instrument on the date of calibration and carry no implication regarding the long-term stability of the instrument. The results apply to the item as received.

© Soils & Materials Engineering Co., Ltd.

Form No.CARP156-1/Issue 1/Rev.D/01/03/2007



## 綜 合 試 驗 有 限 公 司

港新界葵涌永基路22-24號好爸爸創科大廈 Good Ba Ba Hitech Building, Nos. 22-24 Wing Kei Road, Kwai Chung, New Territories, Hong Kong Tel: (852) 2873 6860 Fax: (852) 2555 7533 E-mail: smec@cigismec.com Website: www.cigismec.com



### CERTIFICATE OF CALIBRATION

(Continuation Page)

Certificate No.:

20CA1119 02-01

Page:

#### 1, Measured Sound Pressure Level

The output Sound Pressure Level in the calibrator head was measured at the setting and frequency shown using a calibrated laboratory standard microphone and insert voltage technique. The results are given in below with the estimated uncertainties

	(Output level in dB re 20 μPa)
	Estimated Expanded
I	Uncertainty

Frequency Shown	Output Sound Pressure Level Setting	Measured Output Sound Pressure Level	Estimated Expanded Uncertainty
Hz	dB	dB	dB
1000	94.00	93.66	0.10

#### 2, Sound Pressure Level Stability - Short Term Fluctuations

The Short Term Fluctuations was determined by measuring the maximum and minimum of the fast weighted DC output of the B&K 2610 measuring amplifier over a 20 second time interval as required in the standard. The Short Term Fluctuation was found to be:

At 1000 Hz

STF = 0.013 dB

Estimated expanded uncertainty

0.005 dB

#### 3, **Actual Output Frequency**

The determination of actual output frequency was made using a B&K 4180 microphone together with a B&K 2673 preamplifier connected to a B&K 2610 measuring amplifier. The AC output of the B&K 2610 was taken to an universal counter which was used to determine the frequency averaged over 20 second of operation as required by the standard. The actual output frequency at 1 KHz was:

At 1000 Hz

Actual Frequency = 1000.1 Hz

Estimated expanded uncertainty

0.1 Hz

Coverage factor k = 2.2

#### **Total Noise and Distortion** 4,

For the Total Noise and Distortion measurement, the unfiltered AC output of the B&K 2610 measuring amplifier was connected to an Agilent Type 8903 B distortion analyser. The TND result at 1 KHz was:

At 1000 Hz

TND = 0.5%

Estimated expanded uncertainty

0.7 %

The expanded uncertainties have been calculated in accordance with the ISO Publication "Guide to the expression of uncertainty in measurement", and gives an interval estimated to have a level of confidence of 95%. A coverage factor of 2 is assumed unless explicitly stated.

Calibrated by:

End

Date:

Funa Chi Yip 20-Nov-2020 Checked by:

Date:

The standard(s) and equipment used in the calibration are traceable to national or international recognised standards and are calibrated on a schedule to maintain the required accuracy level.

© Soils & Materials Engineering Co., Ltd.

Form No.CARP156-2/Issue 1/Rev.C/01/05/2005



#### **Portable Dust Meter Performance Check Record**

### Portable Dust Meter

√уре	:	Particulare Monitor
Manufacturer	:	Metone AEROCET 831
Model Number	:	831
Serial Number	:	R14332

**Performance Check Date** 22-Mar-21

Standard Equipment

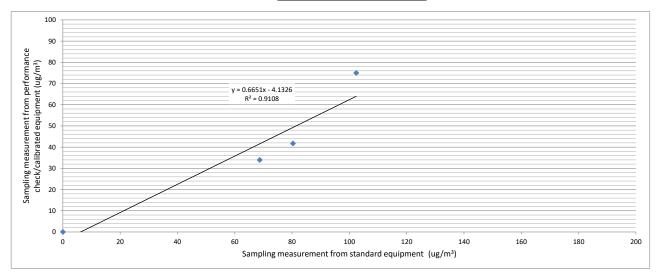
High Volume Sampler Type Manufacturer TISCH **Model Number** TE-5170 **Equipment Number** HVS018

**Last Calibration Date** 08-Mar-21

#### **Portable Dust Meter Performance Check Results**

Trial no. in 1-hr period	Time	Mean Pressure (hPa)	Mean Temp (°C)	Concentration in ug/m <sup>3</sup> (Standard equipment) (X - Axis)	Concentration in ug/m³ (Performance Check / Calibrated equipment) (Y - Axis)
Zero Check	28/12/2020 08:00	0	0	0	0
1	22/3/2021 08:00	1015	21	102	75
2	22/3/2021 09:01	1015	21	80	42
3	22/3/2021 10:02	1015	21	69	34

Linear Regression of Y on X Slope (K- factor) Correlation Coefficient Validity of Performance Check / Calibration Record



Operator:	Alan Ng	Date:	22-Mar-21
Checked by:	James Chu	Date:	23-Mar-21
Checked by:	James Chu	Date:	∠3-Mar-∠1



#### **Portable Dust Meter Performance Check Record**

#### Portable Dust Meter

Type : Particulare Monitor

Manufacturer : Metone AEROCET 831

Model Number : 831

Serial Number : Y23153

Performance Check Date : 29-Dec-20

**Standard Equipment** 

Type : High Volume Sampler

Manufacturer : TISCH

Model Number : TE-5170

Equipment Number : HVS000

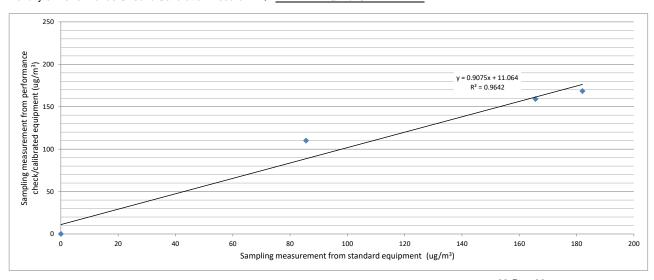
Last Calibration Date : 28-Dec-20

#### **Portable Dust Meter Performance Check Results**

				Concentration in ug/m <sup>3</sup>	Concentration in ug/m <sup>3</sup>
Trial no. in 1-hr period	Time	Mean Pressure (hPa)	Mean Temp (°C)	(Standard equipment)	(Performance Check / Calibrated equipment)
		, ,		(X - Axis)	(Y - Axis)
Zero Check	28/12/2020 08:00	0	0	0	0
1	29/12/2020 08:04	1015	21	182	168
2	29/12/2020 09:05	1015	21	166	159
3	29/12/2020 10:06	1015	21	86	110

<sup>\*</sup> Filter paper weighting was conducted by HOKLAS accredited laboratory

Linear Regression of Y on X



Operator:	Henry Lau	Date: _	29-Dec-20
Checked by:	James Chu	Date:	30-Dec-20



#### **Portable Dust Meter Performance Check Record**

#### Portable Dust Meter

Type : Particulare Monitor

Manufacturer : Metone AEROCET 831

Model Number : 831

Serial Number : Y23154

Performance Check Date : 29-Dec-20

**Standard Equipment** 

Type : High Volume Sampler

Manufacturer : TISCH

Model Number : TE-5170

Equipment Number : HVS000

Last Calibration Date : 28-Dec-20

#### **Portable Dust Meter Performance Check Results**

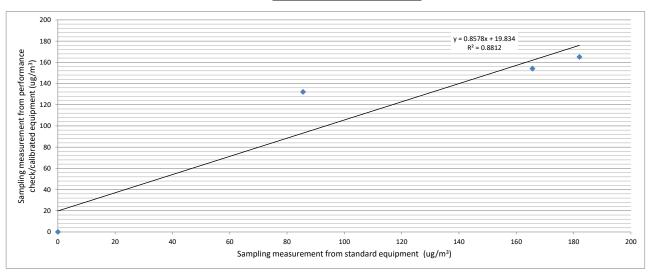
		., -		Concentration in ug/m <sup>3</sup>	•
Trial no. in 1-hr period	Time	Mean Pressure (hPa)	Mean Temp (°C)	(Standard equipment)	(Performance Check / Calibrated equipment)
				(X - Axis)	(Y - Axis)
Zero Check	28/12/2020 08:00	0	0	0	0
1	29/12/2020 08:04	1015	21	182	165
2	29/12/2020 09:05	1015	21	166	154
3	29/12/2020 10:06	1015	21	86	132

<sup>\*</sup> Filter paper weighting was conducted by HOKLAS accredited laboratory

Linear Regression of Y on X

Slope (K- factor) : 
Correlation Coefficient : 
Validity of Performance Check / Calibration Record :

: <u>1.1000</u> : <u>0.9387</u> : <u>29/12/2021</u>



Operator:	Henry Lau	Date:	29-Dec-20
Checked by:	James Chu	Date:	30-Dec-20



#### **Portable Dust Meter Performance Check Record**

#### Portable Dust Meter

Type : Particulare Monitor

 Manufacturer
 :
 Metone AEROCET 831

Model Number : 831

**Serial Number** : W15449

Performance Check Date : 18-Jun-21

**Standard Equipment** 

Type : High Volume Sampler

Manufacturer : TISCH

Model Number : TE-5170

Equipment Number : HVS018

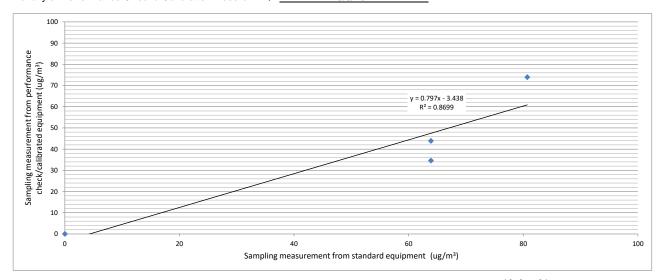
Last Calibration Date : 06-May-21

#### **Portable Dust Meter Performance Check Results**

				Concentration in ug/m <sup>3</sup>	Concentration in ug/m <sup>3</sup>
Trial no. in 1-hr period	Time	Mean Pressure (hPa)	Mean Temp (°C)	(Standard equipment)	(Performance Check / Calibrated equipment)
				(X - Axis)	(Y - Axis)
Zero Check	18/6/2021 08:00	0	0	0	0
1	18/6/2021 09:30	1007	28	81	74
2	18/6/2021 10:31	1007	28	64	44
3	18/6/2021 13:00	1007	28	64	35

<sup>\*</sup> Filter paper weighting was conducted by HOKLAS accredited laboratory

Linear Regression of Y on X



Operator:	Alan Ng	Date:	18-Jun-21
01 - 1 - 11		Dete	40 lun 24
Checked by:	James Chu	Date:	19-Jun-21



#### **Portable Dust Meter Performance Check Record**

#### Portable Dust Meter

Type Particulare Monitor

Manufacturer MET ONE INSTRUMENTS

**Model Number** BT-645

**Serial Number** X19299

**Performance Check Date** 10-May-21

**Standard Equipment** 

High Volume Sampler Type

Manufacturer TISCH

**Model Number** TE-5170

**Equipment Number** HVS018

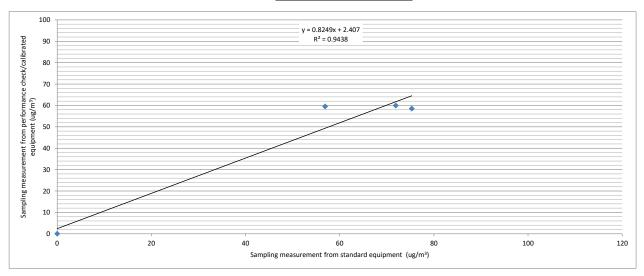
**Last Calibration Date** 06-May-21

#### **Portable Dust Meter Performance Check Results**

Trial no. in 1-hr period	Time	Mean Temp (°C)	Mean Pressure (hPa)	Concentration in ug/m³ (Standard equipment) (Y - Axis)	Concentration in ug/m <sup>3</sup> (Performance Check / Calibrated equipment) (X - Axis)
Zero Check	9/5/21 08:00	28	1009	0	0
1	10/5/21 08:05	28	1009	72	60
2	10/5/21 09:06	28	1009	75	59
3	10/5/21 10:07	28	1009	57	60

Linear Regression of Y on X

Slope (K- factor)
Correlation Coefficient
Validity of Performance Check / Calibration Record



Operator:	Henry Lau	Date:	10/05/2021	
Checked by:	James Chu	Date:	11/05/2021	



#### **Portable Dust Meter Performance Check Record**

#### Portable Dust Meter

Гуре	:	Particulare Monitor

Manufacturer : Metone AEROCET 831

Model Number : BT-645

Serial Number : X19295

Performance Check Date : 20-Apr-21

Standard Equipment

Type : High Volume Sampler

Manufacturer : TISCH

Model Number : TE-5170

Equipment Number : HVS018

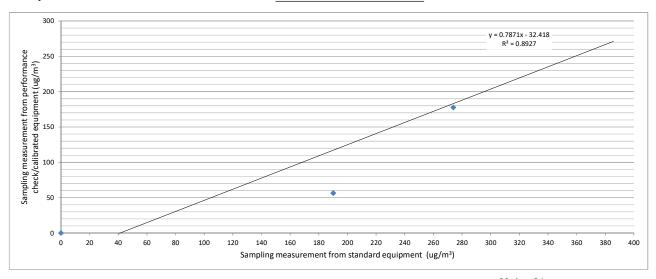
Last Calibration Date : 20-Apr-21

#### **Portable Dust Meter Performance Check Results**

				Concentration in ug/m <sup>3</sup>	Concentration in ug/m <sup>3</sup>
Trial no. in 1-hr period	Time	Mean Pressure (hPa)	Mean Temp (°C)	(Standard equipment)	(Performance Check / Calibrated equipment)
				(X - Axis)	(Y - Axis)
Zero Check	19/4/2021 08:00	0	0	0	0
1	20/4/2021 10:28	1013	23	190	56
2	20/4/2021 11:30	1013	23	386	305
3	20/4/2021 12:31	1013	23	274	178

<sup>\*</sup> Filter paper weighting was conducted by HOKLAS accredited laboratory

Linear Regression of Y on X



Operator:	Alan Ng	Date:	20-Apr-21
Checked by:	James Chu	Date:	21-Apr-21



#### **Portable Dust Meter Performance Check Record**

#### Portable Dust Meter

Гуре	:	Particulare Monitor

Manufacturer : Metone AEROCET 831

Model Number : BT-645

Serial Number : X19297

Performance Check Date : 20-Apr-21

Standard Equipment

Type : High Volume Sampler

Manufacturer : TISCH

Model Number : TE-5170

Equipment Number : HVS018

Last Calibration Date : 20-Apr-21

#### **Portable Dust Meter Performance Check Results**

				Concentration in ug/m <sup>3</sup>	Concentration in ug/m <sup>3</sup>
Trial no. in 1-hr period	Time	Mean Pressure (hPa)	Mean Temp (°C)	(Standard equipment)	(Performance Check / Calibrated equipment)
				(X - Axis)	(Y - Axis)
Zero Check	19/4/2021 08:00	0	0	0	0
1	20/4/2021 10:17	1013	23	190	65
2	20/4/2021 11:18	1013	23	386	253
3	20/4/2021 12:19	1013	23	274	103

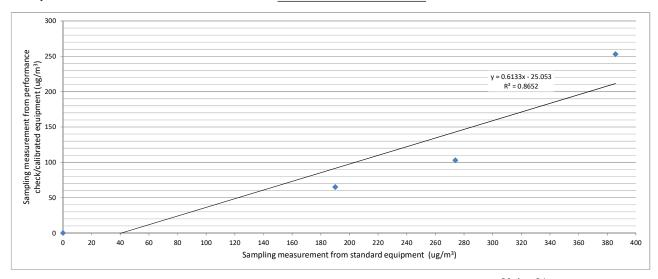
<sup>\*</sup> Filter paper weighting was conducted by HOKLAS accredited laboratory

Linear Regression of Y on X

Slope (K- factor) : 1.5000

Correlation Coefficient : 0.9302

Validity of Performance Check / Calibration Record : 20/4/2022



Operator:	Alan Ng	Date:	20-Apr-21
Checked by:	James Chu	Date:	21-Apr-21



#### **Portable Dust Meter Performance Check Record**

### Portable Dust Meter

Гуре	: _	Particulare Monitor
Manufacturer	:	Metone AEROCET 831
Model Number	:	BT-645

**Serial Number** X19298

**Performance Check Date** 22-Mar-21

**Standard Equipment** 

High Volume Sampler Type

Manufacturer TISCH

**Model Number** TE-5170

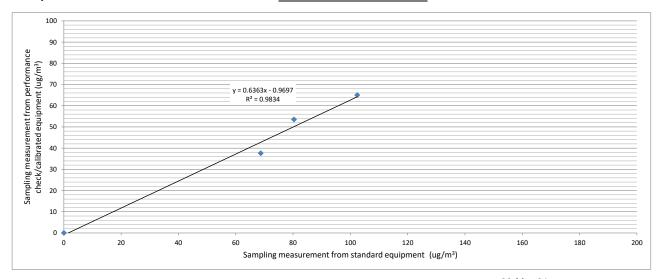
**Equipment Number** HVS018

**Last Calibration Date** 08-Mar-21

#### **Portable Dust Meter Performance Check Results**

Trial no. in 1-hr	Ŧ	Mean Pressure	M - T - (*0)	Concentration in ug/m <sup>3</sup>	Concentration in ug/m <sup>3</sup> (Performance Check /
period	Time	(hPa)	Mean Temp (°C)	(Standard equipment)	Calibrated equipment)
				(X - Axis)	(Y - Axis)
Zero Check	28/12/2020 08:00	0	0	0	0
1	22/3/2021 08:00	1015	21	102	65
2	22/3/2021 09:01	1015	21	80	54
3	22/3/2021 10:01	1015	21	69	38

Linear Regression of Y on X Slope (K- factor) Correlation Coefficient Validity of Performance Check / Calibration Record



Operator:	Alan Ng	Date:	22-Mar-21
Checked by:	James Chu	Date:	23-Mar-21



#### **Portable Dust Meter Performance Check Record**

#### Portable Dust Meter

Type : Particulare Monitor

Manufacturer : MET ONE INSTRUMENTS

Model Number : BT-645

Performance Check Date : 10-May-21

**Standard Equipment** 

**Serial Number** 

Type : High Volume Sampler

Manufacturer : TISCH

Model Number : TE-5170

Equipment Number : HVS018

Last Calibration Date : 06-May-21

#### **Portable Dust Meter Performance Check Results**

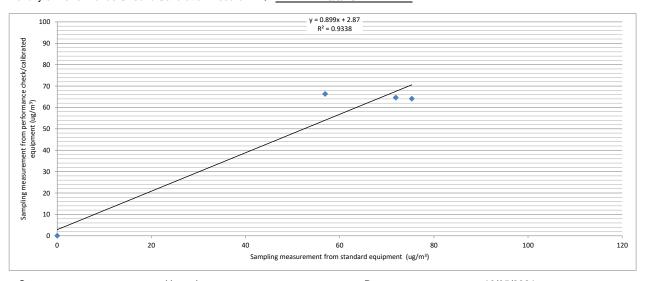
Trial no. in 1-hr period	Time	Mean Temp (°C)	Mean Pressure (hPa)	Concentration in ug/m³ (Standard equipment) (Y - Axis)	Concentration in ug/m <sup>3</sup> (Performance Check / Calibrated equipment) (X - Axis)
Zero Check	9/5/21 08:00	28	1009	0	0
1	10/5/21 08:05	28	1009	72	65
2	10/5/21 09:06	28	1009	75	64
3	10/5/21 10:07	28	1009	57	66

R22586

Linear Regression of Y on X

Slope (K- factor)
Correlation Coefficient
Validity of Performance Check / Calibration Record

: 1.1000 : 0.9663 : 10/5/2022



Operator:	Henry Lau	Date:	10/05/2021	
Checked by:	James Chu	Date:	11/05/2021	

<sup>\*</sup> Filter paper weighting was conducted by HOKLAS accredited laboratory



#### **Portable Dust Meter Performance Check Record**

#### Portable Dust Meter

уре	: <u></u>	Particulare Monitor

Manufacturer Metone AEROCET 831

**Model Number** 

**Serial Number** W16848

29-Dec-20 **Performance Check Date** 

**Standard Equipment** 

High Volume Sampler Type

Manufacturer TISCH

**Model Number** TE-5170

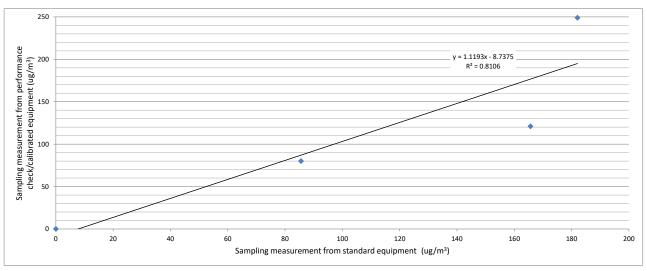
**Equipment Number** HVS000

**Last Calibration Date** 28-Dec-20

#### **Portable Dust Meter Performance Check Results**

				Concentration in ug/m <sup>3</sup>	Concentration in ug/m <sup>3</sup>
Trial no. in 1-hr period	Time	Mean Pressure (hPa)	Mean Temp (°C)	(Standard equipment)	(Performance Check / Calibrated equipment)
				(X - Axis)	(Y - Axis)
Zero Check	28/12/2020 08:00	0	0	0	0
1	29/12/2020 08:04	1015	21	182	249
2	29/12/2020 09:05	1015	21	166	121
3	29/12/2020 10:06	1015	21	86	80

Linear Regression of Y on X Slope (K- factor) Correlation Coefficient Validity of Performance Check / Calibration Record



Operator:	Henry Lau	Date:	29-Dec-20
Checked by:	James Chu	Date:	30-Dec-20



### ALS Technichem (HK) Pty Ltd

11/F, Chung Shun Knitting Centre 1-3 Wing Yip Street, Kwai Chung N.T., Hong Kong

T: +852 2610 1044 | F: +852 2610 2021

### REPORT OF EQUIPMENT PERFORMANCE CHECK/CALIBRATION

CONTACT: JAMES CHU

CLIENT:

LAM ENVIRONMENTAL SERVICES LTD

ADDRESS: 19/F, REMEX CENTRE,

42 WONG CHUK HANG ROAD,

HONG KONG

WORK ORDER:

HK2138595

SUB-BATCH:

0

LABORATORY: DATE RECEIVED: HONG KONG

DATE OF ISSUE:

20-Sep-2021 30-Sep-2021

### **SPECIFIC COMMENTS**

Equipment information (Brand name, Model No., Serial No. and Equipment No.) is provided by client.

The performance of the equipment stated in this report is checked with independent reference material and results compared against a calibrated secondary source.

The "Tolerance Limit" quoted is the acceptance criteria applicable for similar equipment used by the laboratory or quoted from relevant international standards.

The "Next Calibration Date" is recommended according to best practice principle as practised by the laboratory or quoted from relevant international standards.

The validity of equipment/ meter performance only applies to the result(s) stated in the report.

Equipment Type:

Multifunctional Meter

Service Nature:

Performance Check

Scope:

Dissolved Oxygen, pH Value, Salinity and Temperature

Brand Name/ Model No.:

[YSI]/ [Professional Plus]

Serial No./ Equipment No.:

[14E101065/19H100656]/ [N/A]

Date of Calibration:

29-September-2021

#### **GENERAL COMMENTS**

This is the Final Report and supersedes any preliminary report with this batch number.

Ms. Lin Wai Yu, Iris

Assistant Manager - Inorganic

This report may not be reproduced except with prior written approval from ALS Technichem (HK) Pty Ltd.

### REPORT OF EQUIPMENT PERFORMANCE CHECK/CALIBRATION

WORK ORDER: HK2138595

SUB-BATCH:

DATE OF ISSUE: 30-Sep-2021

LAM ENVIRONMENTAL SERVICES LTD CLIENT:

Equipment Type: Multifunctional Meter

Brand Name/ Model No.:

[YSI]/ [Professional Plus]

Serial No./

[14E101065/19H100656]/[N/A]

Equipment No.: Date of Next Calibration: Date of Calibration: 29-September-2021

PARAMETERS:

Dissolved Oxygen

Method Ref: APHA (21st edition), 45000: G

Expected Reading (mg/L)	Displayed Reading (mg/L)	Tolerance (mg/L)
3.98	4.12	+0.14
5.39	5.46	+0.07
7.21	7.11	-0.10
	Tolerance Limit (mg/L)	±0.20

pH Value Method Ref: APHA (21st edition), 4500H: B

Expected Reading (pH unit)	Displayed Reading (pH unit)	Tolerance (pH unit)
4.0	4.08	+0.08
7.0	7.12	+0.12
10.0	10.09	+0.09
	Tolerance Limit (pH unit)	±0.20

Salinity Method Ref: APHA (21st edition), 2520B

Expected Reading (ppt)	Displayed Reading (ppt)	Tolerance (%)
0	0.02	
10	9.95	-0.5
20	19.87	-0.6
30	29.19	-2.7
	Tolerance Limit (%)	±10.0

Remark: "Displayed Reading" presents the figures shown on item under calibration / checking regardless of equipment precision or significant figures.

Ms. Lin Wai Yu, Iris

29-December-2021

Assistant Manager - Inorganic

### REPORT OF EQUIPMENT PERFORMANCE CHECK/CALIBRATION

WORK ORDER: HK2138595

SUB-BATCH: C

DATE OF ISSUE: 30-Sep-2021

CLIENT: LAM ENVIRONMENTAL SERVICES LTD

Equipment Type: Multifunctional Meter

Brand Name/ Model No.:

[YSI]/ [Professional Plus]

Serial No./ Equipment No.:

[14E101065/19H100656]/ [N/A]

Date of Calibration: 29-September-2021 Date of Next Calibration: 29-December-2021

PARAMETERS:

Temperature Method Ref: Section 6 of International Accreditation New Zealand Technical

Guide No. 3 Second edition March 2008: Working Thermometer Calibration Procedure.

Expected Reading (°C)	pected Reading (°C) Displayed Reading (°C)			
10.5	10.3	-0.2		
21.5	20.6	-0.9		
39.5	39.5 38.9			
	Tolerance Limit (°C)	±2.0		

Remark: "Displayed Reading" presents the figures shown on item under calibration / checking regardless of equipment precision or significant figures.

16:5

Ms. Lin Wai Yu, Iris Assistant Manager - Inorganic



### REPORT OF EQUIPMENT PERFORMANCE CHECK / CALIBRATION

Information	supplied by	customer.
тигот шаноп	Supplied by	customer.

CONTACT:

MR. JAMES CHU

JOB REFERENCE NO.:

22777053-K02B3101

CLIENT: DATE RECEIVED: LAM ENVIRONMENTAL SERVICES 02/10/2021

DATE OF ISSUE:

02/10/2021

ADDRESS:

19/F, REMAX CENTRE,42 WONG CHUK HANG ROAD,HONG

**KONG** 

**PROJECT:** 

\_\_\_

#### METHOD OF PERFORMANCE CHECK/ CALIBRATION:

Ref: APHA22nd ed 2130B

#### **COMMENTS**

It is certified that the item under performance check/calibration has been calibrated/checked by corresponding calibrated equipment in the laboratory.

Maximum Tolerance and calibration frequency stated in the report, unless otherwise stated, the internal acceptance criteria of FT Laboratories Ltd will be followed.

Scope of Test:	Turbidity	
Equipment Type:	Turbidimeter	
Brand Name:	Xin Rui	
Model No.:	WGZ-3B	
Serial No.:	1807077	
Equipment No.:		
Date of Calibration:	02/10/2021	

Remarks:

This is the Final Report. Results apply to sample(s) as submitted. All pages of this report have been checked and approved for release.

Certified By:

Issue Date:

02/10/2021

Wong Chi Wai

Chemist

This report may not be reproduced except with prior written approval from FT Laboratories Ltd.

Form No.: HG022-002 Rev 0 20190101

Page 1 of 2

Address: Lot No. DD77 Section 1552 S.A. ss 1RP, Ng Chow South Road, Ping Che, N.T., H.K. Tel: 27584861, Fax: 27588962



## REPORT OF EQUIPMENT PERFORMANCE CHECK / CALIBRATION

WORK ORDER:

22777053-K02B3101

DATE OF ISSUE:

02/10/2021

**CLIENT:** 

LAM ENVIRONMENTAL SERVICES

Equipment Type:	Turbidimeter	
Brand Name:	Xin Rui	
Model No.:	WGZ-3B	
Serial No.:	1807077	
Equipment No.:		
Date of Calibration:	02/10/2021	
Date of next Calibation:	02/01/2022	
Lab I.D.:	H210072-01	

#### Parameters:

Turbidity

Method Ref: APHA 22<sup>nd</sup> ed. 2130B

Expected Reading (NTU)	Display Reading (NTU)	Tolerance		
0	0.00			
4	3.87	-3.3%		
10	9.85	-1.5%		
40	39.03	-2.4%	-2.4%	
100	99.10	-0.9%		
400	400	0.0%		
1000	1000	0.0%		
	Tolerance Limit (±)	10%		

Remark: "Displayed Reading" presents the figures shown on item under calibration/checking regardless of equipment precision or significant figures.

This report may not be reproduced except with prior written approval from FT Laboratories Ltd.

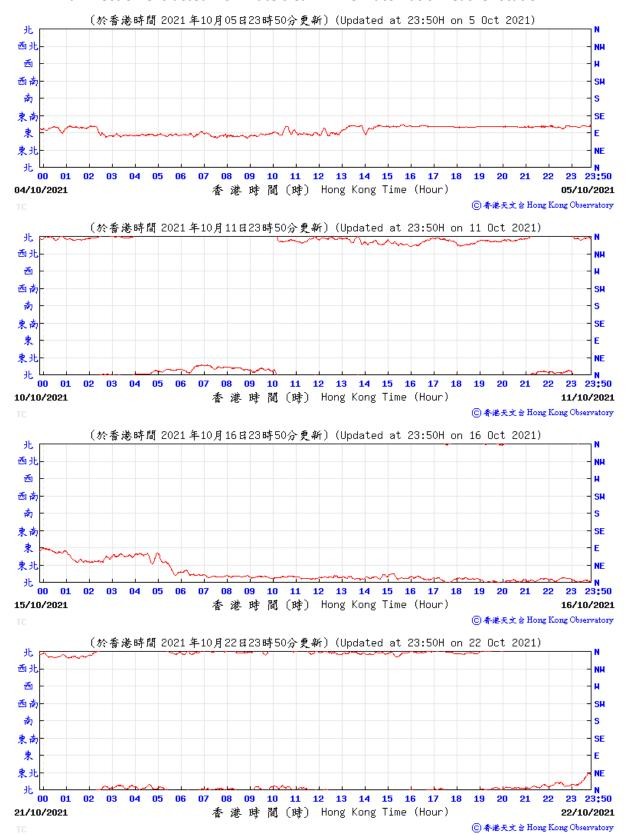
Form No.: HG022-002 Rev 0 20190101

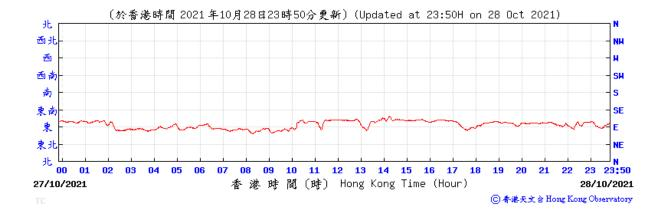


### Appendix 4.3

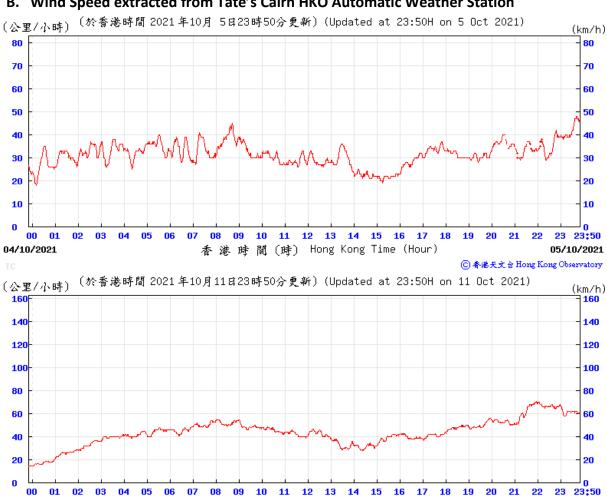
Wind data extracted from HKO Automatic Weather Station

#### A. Wind Direction extracted from Tate's Cairn HKO Automatic Weather Station





### B. Wind Speed extracted from Tate's Cairn HKO Automatic Weather Station



10 11 12 13 14 15 16 17

香港時間 (時) Hong Kong Time (Hour)

18

11/10/2021

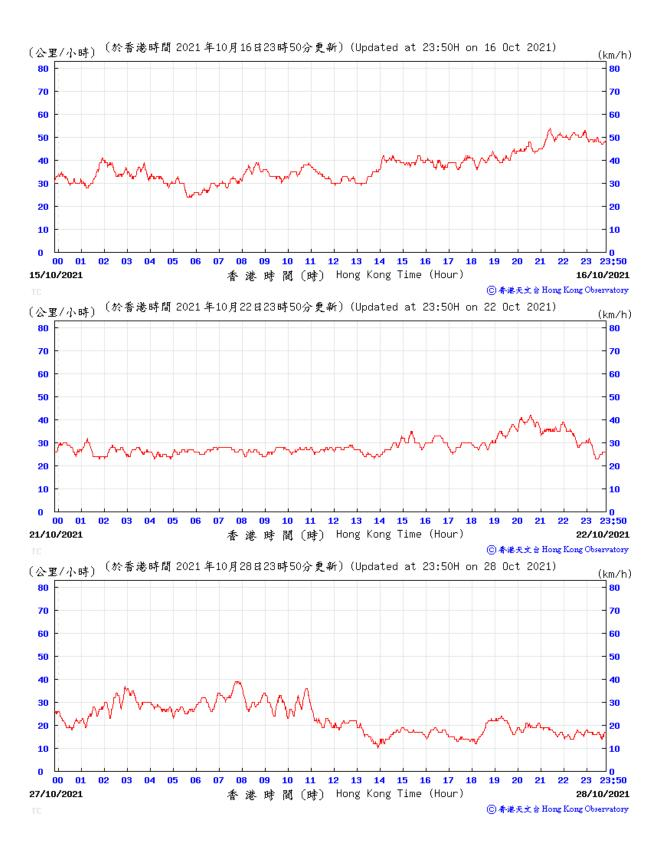
⑥ 香港天文台 Hong Kong Observatory

00 01

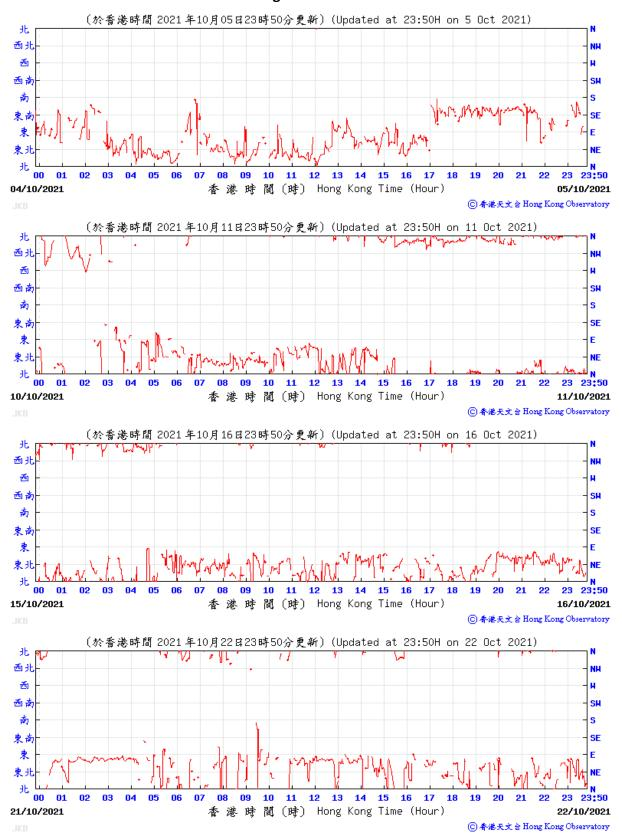
10/10/2021

05

08 09

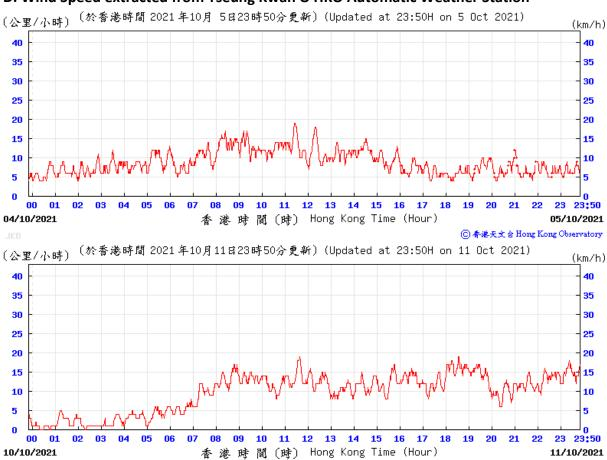


### C. Wind Direction extracted from Tseung Kwan O HKO Automatic Weather Station

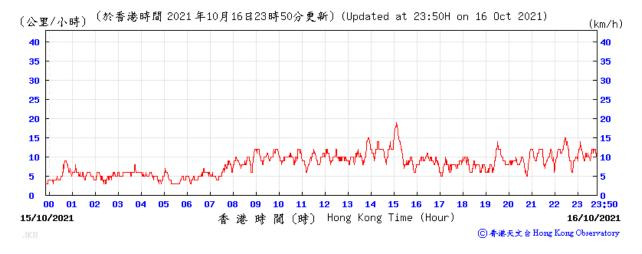


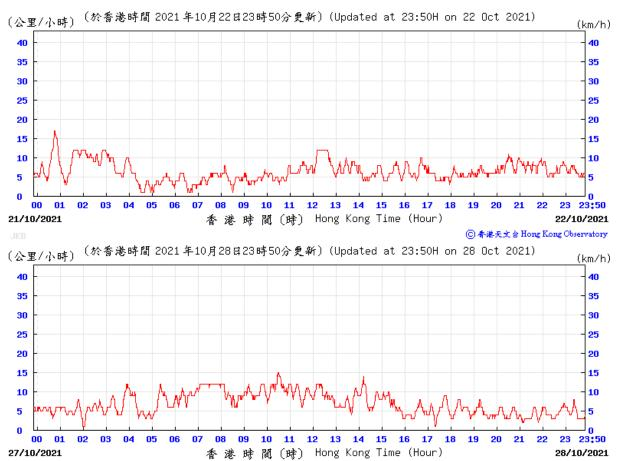


### D. Wind Speed extracted from Tseung Kwan O HKO Automatic Weather Station



⑥ 香港天文台 Hong Kong Observatory





⑥ 香港天文台 Hong Kong Observatory



### Appendix 5.1

Monitoring Schedules for Reporting Month



#### **SERVICE CONTRACT NO. EDO/01/2017 ENVIRONMENTAL TEAM FOR DEVELOPMENT OF**

### ANDERSON ROAD QUARRY SITE - ROAD IMPROVEMENT WORKS

### Tentative Impact Water Quality, Air Quality and Noise Monitoring Schedule

October 2021 Monday Thursday Sunday Tuesday Wednesday Saturday 1-Oct 2-Oct 3-Oct 4-Oct 5-Oct 6-Oct 7-Oct 8-Oct 9-Oct WQM WQM WQM NM AQM 10-Oct 11-Oct 12-Oct 13-Oct 14-Oct 15-Oct 16-Oct WQM WQM AQM NM AQM 17-Oct 18-Oct 19-Oct 20-Oct 21-Oct 22-Oct 23-Oct WQM WQM WQM AQM 24-Oct 25-Oct 26-Oct 27-Oct 28-Oct 29-Oct 30-Oct WQM WQM WQM NM AQM

Remark:

1. WQM: Water Quality Monitoring

AQM: Air Quality Monitoring

NM: Noise monitoring is scheduled at the beginning of each week

2. Monitoring Location:

Inland Water	Station	Description		
	E	Upstream Control Station		
	F	Downstream Impact Station		
Channelized nullah across the project site	AC1	Upstream Control Station		
across the project one	AC2	Upstream Control Station		
	AC3	Upstream Control Station		
Ma Yau Tong Stream	Н	Upstream Control Station		
IMA TAU TOING Stream	I	Downstream Impact Station		

3. The interval between 2 sets of monitoring should not be less than 36 hours



#### SERVICE CONTRACT NO. EDO/01/2017 **ENVIRONMENTAL TEAM FOR DEVELOPMENT OF**

#### ANDERSON ROAD QUARRY SITE - ROAD IMPROVEMENT WORKS

Tentative Impact Water Quality, Air Quality and Noise Monitoring Schedule
November 2021

	November 2021											
Sunday	Monday	Tuesday	Wednesday	Thursday	Friday	Saturday						
	1-Nov WQM NM	2-Nov	3-Nov	4-Nov	5-Nov	6-Nov						
7-Nov	8-Nov WQM NM		10-Nov	11-Nov	12-Nov	13-Nov						
	MAM AQM		17-Nov	18-Nov	19-Nov	20-Nov						
21-Nov	22-Nov WQM NM		24-Nov WQM	25-Nov	26-Nov WQM AQM	27-Nov						
28-Nov	29-Nov WQM NM	30-Nov										

Remark:

1. WQM: Water Quality Monitoring

AQM: Air Quality Monitoring

NM: Noise monitoring is scheduled at the beginning of each week

Monitoring Location: Inland Water Station Description

2.	Monitoring	Location

Inland Water	Station	Description		
	E	Upstream Control Station		
	F	Downstream Impact Station		
Channelized nullah across the project site	AC1	Upstream Control Station		
	AC2	Upstream Control Station		
	AC3	Upstream Control Station		
Ma Yau Tong Stream	Н	Upstream Control Station		
ivia rau rong Stream	I	Downstream Impact Station		

3. The interval between 2 sets of monitoring should not be less than 36 hours



### Appendix 5.2

Noise Monitoring Results and Graphical Presentations



### Day Time (0700 - 1900hrs on normal weekdays)

Location: NMC-01 - G/F, Kei Shun Special School

			Measure	ement Noi	ise Level	Average Noise Level	Baseline Level	Construction Noise Level	Limit Level
Date	Weather	Time	Leq	L10	L90	Leq	Leq	Leq	Leq
		Unit:	dB(A), (5	-min)		Unit:	dB(A), (30-min)		
		8:00	70.9	73.6	64.6				
		8:05	70.2	73.1	64.0				
4 Oct 2021	Fine	8:10	70.4	73.2	64.2	70	69.3	64	70
4 001 202 1	1 1116	8:15	70.8	73.4	65.3	70	09.5	04	70
		8:20	69.3	71.9	64.9				
		8:25	70.7	73.7	65.7				
		14:40	69.9	72.3	65.5				
		14:45	70.0	72.6	66.2			62	70
11 Oct 2021	Fine	14:50	70.8	73.5	63.7	70	69.3		
11 000 2021	1 1110	14:55	70.4	72.5	66.5				
		15:00	68.8	71.4	63.1				
		15:05	70.4	73.0	64.5				
		9:30	70.4	73.3	66.0		69.3	64	70
		9:35	70.5	74.0	66.1				
19 Oct 2021	Fine	9:40	70.9	73.8	66.2	70			
13 Oct 2021	1 1116	9:45	70.1	74.1	66.0	70	09.5		70
		9:50	70.1	73.5	66.5				
		9:55	70.4	74.0	66.2				
		10:45	70.2	74.5	67.6				
		10:50	71.0	74.6	66.8				
26 Oct 2021	Fine	10:55	70.4	75.0	67.8	71	69.3	66	70
20 000 2021	1 1110	11:00	71.1	74.8	66.5	, ,	00.0	00	70
		11:05	71.2	75.2	66.8				
		11:10	71.0	74.9	66.6				



### Day Time (0700 - 1900hrs on normal weekdays)

Location: NMC-02 - 3/F podium, Shun Lee Disciplined Services Quarters Block 6

			Measure	ement Noi	ise Level	Average Noise Level	Baseline Level	Construction Noise Level	Limit Level
Date	Weather	Time	Leq	L10	L90	Leq	Leq	Leq	Leq
			Unit:	dB(A), (5	-min)		Unit:	dB(A), (30-min)	
		8:50	71.8	74.0	68.9				
	8:55	71.3	73.4	68.6					
4 Oct 2021	Fine	9:00	73.0	75.1	68.5	73	72.0	65	75
4 00( 202 )	1 1110	9:05	72.7	74.6	70.2	7.5	72.0	00	70
		9:10	74.2	76.5	70.8				
		9:15	72.9	75.3	68.7				
		14:30	72.8	75.7	68.7				
		14:35	72.0	74.3	67.7			60	75
11 Oct 2021	Fine	14:40	72.3	75.7	67.6	72	72.0		
0512021	1 1110	14:45	71.1	73.6	67.1				
		14:50	71.3	74.3	66.0				
		14:55	73.7	76.8	67.0				
		10:55	74.7	77.2	68.6		72.0	66	75
		11:00	72.6	75.4	67.8				
19 Oct 2021	Fine	11:05	72.2	75.6	68.0	73			
10 000 2021	1 1110	11:10	72.5	76.0	67.0	75	72.0		70
		11:15	72.4	75.8	68.2				
		11:20	72.5	75.6	67.8				
		10:05	75.4	77.9	68.9				
		10:10	72.6	75.9	68.9				
26 Oct 2021	Fine	10:15	72.6	75.8	69.0	74	72.0	69	75
20 Oct 2021	1 1116	10:20	72.8	75.6	69.2	] '4	12.0	09	15
		10:25	74.8	76.8	69.5				i l
		10:30	72.9	74.6	68.8				



### Day Time (0700 - 1900hrs on normal weekdays)

Location: NMC-03 - G/F, Sienna Garden Block 6

			Measure	ement No	ise Level	Average Noise Level	Baseline Level	Construction Noise Level	Limit Level
Date	Weather	Time	Leq	L10	L90	Leq	Leq	Leq	Leq
			Unit:	dB(A), (5	-min)		Unit:	dB(A), (30-min)	
	9:45	76.5	79.2	67.3					
		9:50	78.1	80.8	72.0				
4 Oct 2021	Fine	9:55	76.8	79.8	68.7	78	78.2	<baseline level<="" td=""><td>75</td></baseline>	75
4 OCI 2021	Fille	10:00	79.3	81.1	66.0	10	10.2	Chaseline Level	75
		10:05	77.3	80.7	69.7				
		10:10	77.2	80.3	69.9				
		15:30	77.4	79.5	76.1				
		15:35	77.8	79.8	74.6				75
11 Oct 2021	Fine	15:40	76.5	79.2	71.2	76	78.2	<baseline level<="" td=""></baseline>	
11 Oct 2021 Fine	15:45	74.2	76.8	66.4	70	70.2	Coasemie Level	73	
		15:50	72.9	76.4	66.0				
		15:55	74.2	77.5	64.7				
		10:15	75.1	77.2	65.2				
		10:20	72.8	76.2	63.4				
19 Oct 2021	Fine	10:25	73.6	77.2	65.2	75	78.2	<baseline level<="" td=""><td>75</td></baseline>	75
19 Oct 2021	FILLE	10:30	75.1	78.1	68.1	75	70.2	\Daseiiiie Levei	75
		10:35	76.5	80.0	64.0				
		10:40	73.6	76.8	65.8				
		9:15	75.1	79.5	63.5				
		9:20	75.2	79.6	64.5				
26 Oct 2021	Fine	9:25	75.6	80.0	63.5	75	78.2	<baseline level<="" td=""><td>75</td></baseline>	75
20 Oct 2021 Fine	1 1116	9:30	74.6	79.6	64.0	] '3	10.2		75
		9:35	75.1	77.5	66.0				
		9:40	76.0	78.4	65.8				



### Day Time (0700 - 1900hrs on normal weekdays)

Location: NMC-04 - 3/F Podium, Po Tat Estate Tat Kai House

			Measurement Noise Level		Average Noise Level	Baseline Level	Construction Noise Level	Limit Level	
Date	Weather	Time	Leq	L10	L90	Leq	Leq	Leq	Leq
			Unit: dB(A), (5-min)			Unit: dB(A), (30-min)			
4 Oct 2021	Fine	11:30	64.4	65.6	63.0	65	66.6	<baseline level<="" td=""><td rowspan="6">75</td></baseline>	75
		11:35	63.9	64.7	62.8				
		11:40	65.4	66.4	63.6				
		11:45	65.8	67.0	63.3				
		11:50	64.9	66.2	62.7				
		11:55	64.2	66.6	62.6				
11 Oct 2021	Fine	13:45	63.6	64.6	62.3	64	66.6	<baseline level<="" td=""><td rowspan="6">75</td></baseline>	75
		13:50	63.8	64.9	62.6				
		13:55	64.0	65.0	62.8				
		14:00	63.7	65.0	62.4				
		14:05	64.5	66.0	62.8				
		14:10	64.8	67.1	62.3				
18 Oct 2021	Fine	13:00	63.6	64.6	62.3	64	66.6	<baseline level<="" td=""><td rowspan="6">75</td></baseline>	75
		13:05	63.5	65.0	62.1				
		13:10	63.5	65.0	62.1				
		13:15	63.4	64.7	62.0				
		13:20	64.2	65.5	63.0				
		13:25	64.3	65.5	63.2				
27 Oct 2021	Fine	13:00	64.5	65.6	62.6	64	66.6	<baseline level<="" td=""><td rowspan="6">75</td></baseline>	75
		13:05	64.2	65.8	62.5				
		13:10	64.5	65.3	62.4				
		13:15	64.3	65.5	62.2				
		13:20	64.6	65.5	62.1				
		13:25	64.2	65.4	62.1				



#### **Noise Monitoring Result**

#### Day Time (0700 - 1900hrs on normal weekdays)

Location: NMC-05 - G/F, Hong Wah Court Block B Yee Hong House

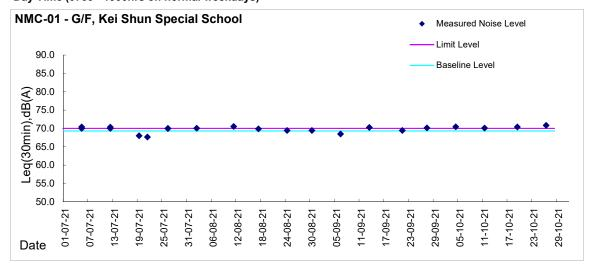
			Measur	ement Noi	ise Level	Average Noise Level	Baseline Level	Construction Noise Level	Limit Level
Date	Weather	Time	Leq	L10	L90	Leq	Leq	Leg	Leq
			Unit	dB(A), (5	-min)		Unit:	dB(A), (30-min)	•
		10:35	66.0	67.9	61.2				
		10:40	66.2	68.0	61.8				
4 Oct 2021	Fine	10:45	68.9	71.0	61.7	66	61.8	64	75
4 Oct 2021	rine	10:50	67.1	60.1	70.5	00	01.8	04	75
		10:55	61.0	63.0	58.2				
		11:00	61.1	62.9	58.8				
		13:50	69.7	70.6	68.8				
		13:55	69.8	70.6	68.8				
*6 Oct 2021	Fine	14:00	66.1	69.7	59.6	60	61.8	68	75
0 Oct 2021	Fille	14:05	68.3	71.2	60.6	69	01.0	08	75
		14:10	69.9	70.8	69.0				
		14:15	70.4	71.8	69.2				
		13:45	73.6	75.8	60.3				
		13:50	67.5	70.7	60.6				
11 Oct 2021	Fine	13:55	65.2	67.6	60.5	68	61.8	67	75
11 001 2021	1 1116	14:00	62.9	64.8	60.3	00	01.0	O/	10
		14:05	62.8	65.2	59.1				
		14:10	62.9	64.9	60.2				
		10:10	61.2	65.6	56.4				
		10:15	59.3	61.5	56.4				
*15 Oct 2021	Cloudy	10:20	57.9	59.8	55.7	59	61.8	<baseline level<="" td=""><td>75</td></baseline>	75
10 001 202 1	Oloudy	10:25	57.2	58.9	55.1	33	01.0	ADASCIIIIC ECVCI	10
		10:30	58.5	60.2	55.3				
		10:35	57.6	59.6	55.1				
		11:30	63.0	66.0	59.5				
		11:35	62.5	64.5	58.6				
18 Oct 2021	Fine	11:40	62.1	63.9	58.8	62	61.8	53	75
		11:45	61.7	63.5	59.2				
		11:50	61.9	64.2	58.2				
		11:55	62.6	65.0	58.9				
		10:25	69.0	72.2	59.5	-			
		10:30	64.9	67.7	59.6				
*20 Oct 2021	Fine	10:35	63.2	65.6	58.7	- 67	61.8	66	75
		10:40	66.8	69.8	60.2	-			
		10:45 10:50	70.3 65.2	74.3 67.7	60.7 56.6	-			
		10:50	62.6	64.5	58.5				
		10:55	62.0	64.3	58.8	-			
		11:00	62.9	66.0	59.3	1			
27 Oct 2021	Fine	11:00	66.4	67.8	59.3	63	61.8	58	75
		11:10	61.6	63.1	58.9	-			
		11:10	61.6	64.0	58.3	-			
		11:15	68.2	70.2	65.0				
		11:25	69.0	70.2	67.7	1			
		11:30	70.1	71.6	68.2	1			
*28/10/2021	Fine	11:35	64.6	69.0	55.1	6/	61.8	65	75
		11:40	59.7	62.2	56.3	1			
		11:45	59.3	61.3	55.7	1			
		11.40	00.0	01.0	00.7	1		1	

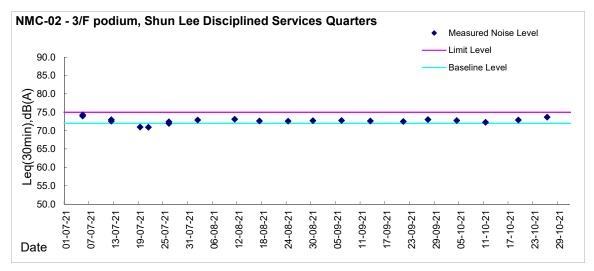
<sup>\*</sup> Noise monitoring conducted on 15 and 28 Oct 2021 was measured at 37/F, Roof of Block B

\* Noise monitoring conducted on 6 and 20 October 2021 was measured at 21/F, middle level of Block B



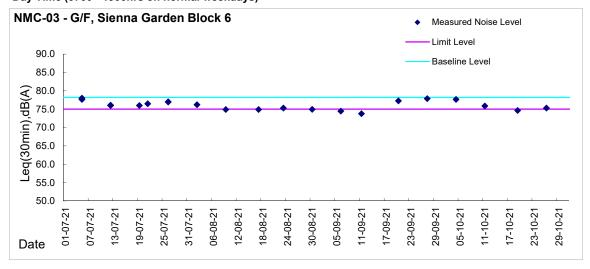
Graphic Presentation of Noise Monitoring Result Day Time (0700 - 1900hrs on normal weekdays)

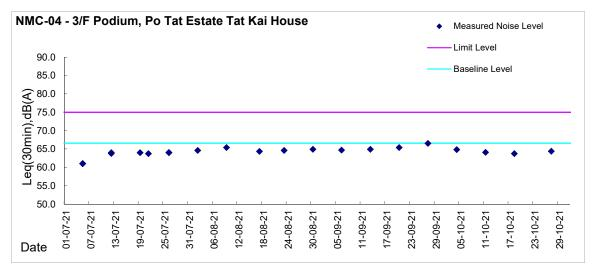






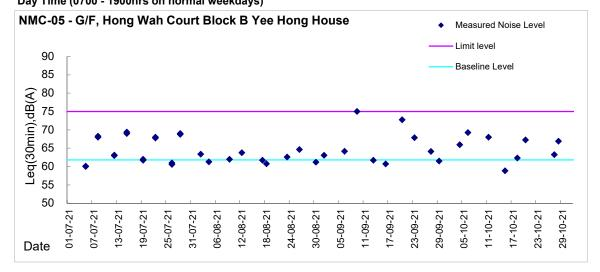
Graphic Presentation of Noise Monitoring Result Day Time (0700 - 1900hrs on normal weekdays)







Graphic Presentation of Noise Monitoring Result Day Time (0700 - 1900hrs on normal weekdays)





#### Appendix 5.3

Air Quality Monitoring Results and Graphical Presentations



#### Report on 1-hour TSP monitoring at NCWBR\_AMS-1 - Shun Lee Fire Station

 $\begin{array}{lll} \mbox{Action Level } (\mu g/m3) - & 284.4 \\ \mbox{Limit Level } (\mu g/m3) - & 500.0 \end{array}$ 

Date	Weather Condition	Time	Mass Concentration (µg/m3)
5-Oct-21	Fine	9:33	43.6
5-Oct-21	Fine	10:34	28.7
5-Oct-21	Fine	13:00	24.0
11-Oct-21	Fine	8:45	40.9
11-Oct-21	Fine	9:46	35.3
11-Oct-21	Fine	10:47	34.1
16-Oct-21	Fine	8:10	29.0
16-Oct-21	Fine	9:11	26.2
16-Oct-21	Fine	10:12	27.0
22-Oct-21	Fine	8:45	69.6
22-Oct-21	Fine	9:46	60.0
22-Oct-21	Fine	10:47	57.9
28-Oct-21	Fine	13:00	22.6
28-Oct-21	Fine	14:01	19.3
28-Oct-21	Fine	15:02	18.1



#### Report on 1-hour TSP monitoring at NCWBR\_AMS-2 - Shun Lee Estate Lee Hang House

 $\begin{array}{lll} \mbox{Action Level } (\mu g/m3) - & 282.4 \\ \mbox{Limit Level } (\mu g/m3) - & 500.0 \\ \end{array}$ 

Date	Weather Condition	Time	Mass Concentration (µg/m3)
5-Oct-21	Fine	8:42	43.0
5-Oct-21	Fine	9:43	24.0
5-Oct-21	Fine	10:44	23.5
11-Oct-21	Fine	8:21	163.1
11-Oct-21	Fine	9:22	143.8
11-Oct-21	Fine	10:23	148.1
16-Oct-21	Fine	8:00	26.0
16-Oct-21	Fine	9:01	28.5
16-Oct-21	Fine	10:02	28.6
22-Oct-21	Fine	8:55	17.9
22-Oct-21	Fine	9:56	23.8
22-Oct-21	Fine	10:57	18.9
28-Oct-21	Fine	13:00	26.8
28-Oct-21	Fine	14:01	23.1
28-Oct-21	Fine	15:02	23.1



Report on 1-hour TSP monitoring at NCWBR\_AMS-3 - Shun Lee Disciplined Services

Quarters (Block 6) Action Level (µg/m3) -Limit Level (µg/m3) -287.9 500.0

Date	Weather Condition	Time	Mass Concentration (µg/m3)
5-Oct-21	Fine	9:52	46.7
5-Oct-21	Fine	10:53	24.1
5-Oct-21	Fine	13:00	20.3
11-Oct-21	Fine	8:42	17.9
11-Oct-21	Fine	9:43	20.7
11-Oct-21	Fine	10:44	20.2
16-Oct-21	Fine	8:05	7.3
16-Oct-21	Fine	9:06	15.4
16-Oct-21	Fine	10:07	11.7
22-Oct-21	Fine	8:56	7.3
22-Oct-21	Fine	9:57	15.4
22-Oct-21	Fine	10:58	11.7
28-Oct-21	Fine	13:01	28.3
28-Oct-21	Fine	14:02	28.4
28-Oct-21	Fine	15:03	30.8



#### Report on 1-hour TSP monitoring at NCWBR\_AMS-4 - Sienna Garden

 $\begin{array}{lll} \mbox{Action Level } (\mu g/m3) - & 281.6 \\ \mbox{Limit Level } (\mu g/m3) - & 500.0 \\ \end{array}$ 

Date	Weather Condition	Time	Mass Concentration (µg/m3)
5-Oct-21	Fine	8:55	71.5
			-
5-Oct-21	Fine	9:56	73.8
5-Oct-21	Fine	11:57	70.7
11-Oct-21	Fine	8:30	12.4
11-Oct-21	Fine	9:31	12.1
11-Oct-21	Fine	10:32	10.7
16-Oct-21	Fine	8:15	38.2
16-Oct-21	Fine	9:16	50.3
16-Oct-21	Fine	10:17	50.0
22-Oct-21	Fine	8:42	16.8
22-Oct-21	Fine	9:43	14.9
22-Oct-21	Fine	10:44	13.1
28-Oct-21	Fine	13:00	38.2
28-Oct-21	Fine	14:01	50.3
28-Oct-21	Fine	15:02	50.0



Report on 1-hour TSP monitoring at NCWBR\_AMS-5 - Shun Chi Court Shun Fung House

 $\begin{array}{lll} \mbox{Action Level } (\mu g/m3) - & 270.0 \\ \mbox{Limit Level } (\mu g/m3) - & 500.0 \\ \end{array}$ 

Date	Weather Condition	Time	Mass Concentration (µg/m3)
5-Oct-21	Fine	9:55	146.0
5-Oct-21	Fine	10:56	99.4
5-Oct-21	Fine	13:00	86.3
11-Oct-21	Fine	8:51	101.3
11-Oct-21	Fine	9:52	100.6
11-Oct-21	Fine	10:53	113.4
16-Oct-21	Fine	8:33	22.6
16-Oct-21	Fine	9:34	24.1
16-Oct-21	Fine	10:35	21.5
22-Oct-21	Fine	8:51	70.9
22-Oct-21	Fine	9:52	70.4
22-Oct-21	Fine	10:53	79.4
28-Oct-21	Fine	13:00	17.2
28-Oct-21	Fine	14:01	54.7
28-Oct-21	Fine	15:02	91.0



Report on 1-hour TSP monitoring at LTR\_AMS-1 - St Edward's Catholic Primary School

 $\begin{array}{lll} \mbox{Action Level } (\mu g/m3) - & 272.1 \\ \mbox{Limit Level } (\mu g/m3) - & 500.0 \\ \end{array}$ 

Date	Weather Condition	Time	Mass Concentration (µg/m3)
5-Oct-21	Fine	9:50	26.8
5-Oct-21	Fine	10:51	23.1
5-Oct-21	Fine	13:00	18.7
11-Oct-21	Fine	13:00	154.8
11-Oct-21	Fine	14:01	119.3
11-Oct-21	Fine	15:02	103.4
16-Oct-21	Fine	13:00	26.0
16-Oct-21	Fine	14:01	28.5
16-Oct-21	Fine	15:02	28.6
22-Oct-21	Fine	8:57	21.1
22-Oct-21	Fine	9:58	21.7
22-Oct-21	Fine	10:59	33.6
28-Oct-21	Fine	13:01	17.1
28-Oct-21	Fine	14:02	31.6
28-Oct-21	Fine	15:03	30.3



Report on 1-hour TSP monitoring at LTR\_AMS-2 - Environmental Protection

Department's Restored Landfill Site Office Action Level ( $\mu$ g/m3) - 281.1 Limit Level ( $\mu$ g/m3) - 500.0

Date	Weather Condition	Time	Mass Concentration (µg/m3)
5-Oct-21	Fine	9:56	6.9
5-Oct-21	Fine	10:57	3.7
5-Oct-21	Fine	13:00	3.6
11-Oct-21	Fine	13:00	142.8
11-Oct-21	Fine	14:01	103.5
11-Oct-21	Fine	15:02	96.5
16-Oct-21	Fine	13:00	12.1
16-Oct-21	Fine	14:01	10.6
16-Oct-21	Fine	15:02	9.7
22-Oct-21	Fine	8:38	211.0
22-Oct-21	Fine	9:40	207.5
22-Oct-21	Fine	10:41	173.4
28-Oct-21	Fine	13:11	35.2
28-Oct-21	Fine	14:12	49.4
28-Oct-21	Fine	15:13	47.3

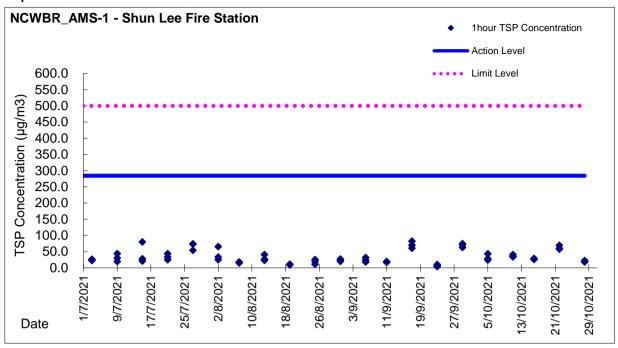


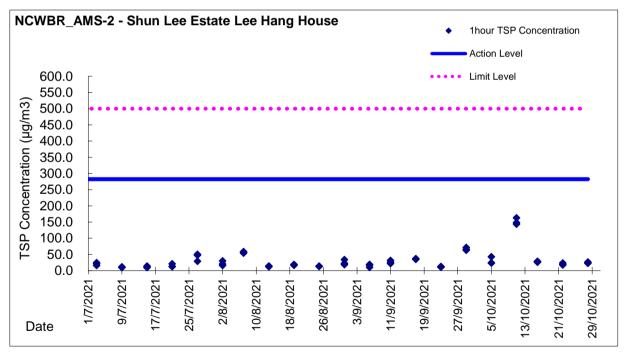
#### Report on 1-hour TSP monitoring at LTR\_AMS-3 - Po Tat Estate Tat Kai House

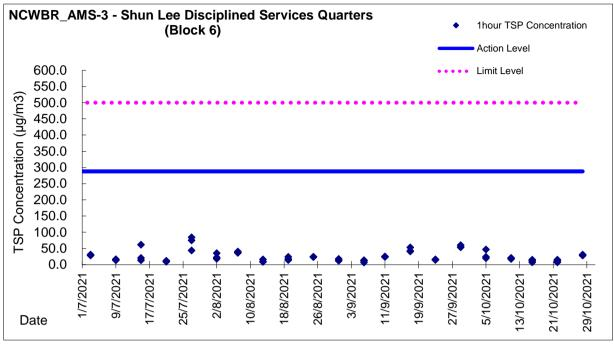
 $\begin{array}{lll} \mbox{Action Level } (\mu g/m3) - & 285.1 \\ \mbox{Limit Level } (\mu g/m3) - & 500.0 \\ \end{array}$ 

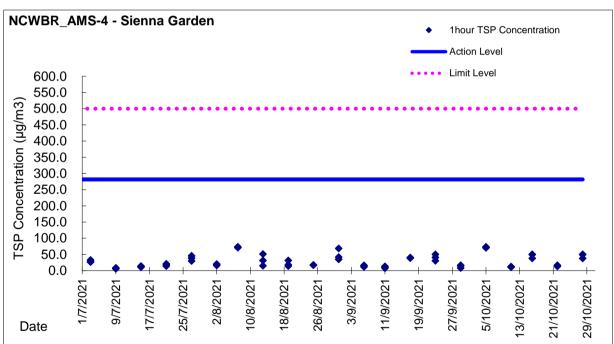
Date	Weather Condition	Time	Mass Concentration (µg/m3)
5-Oct-21	Fine	9:42	10.5
5-Oct-21	Fine	10:43	13.8
5-Oct-21	Fine	13:00	18.1
11-Oct-21	Fine	13:02	60.4
11-Oct-21	Fine	14:03	51.2
11-Oct-21	Fine	15:04	55.7
16-Oct-21	Fine	13:00	29.2
16-Oct-21	Fine	14:01	28.4
16-Oct-21	Fine	15:02	31.1
22-Oct-21	Fine	8:23	39.4
22-Oct-21	Fine	9:24	25.0
22-Oct-21	Fine	10:25	19.0
28-Oct-21	Fine	13:15	14.1
28-Oct-21	Fine	14:16	12.4
28-Oct-21	Fine	15:16	13.3



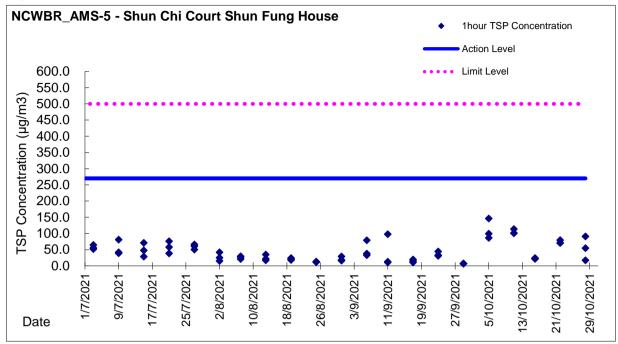


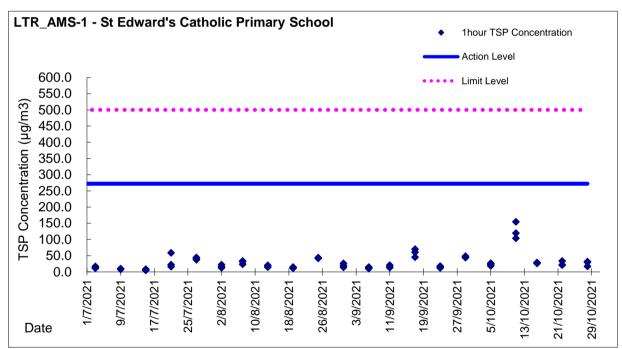


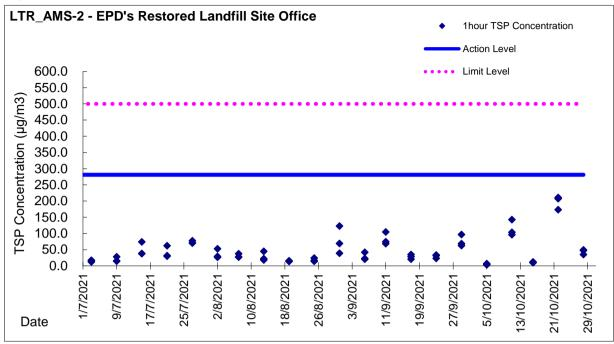


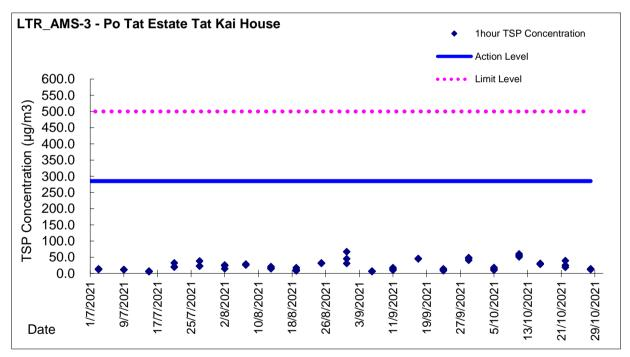














#### Appendix 5.4

Water Quality Monitoring Results and Graphical Presentations



#### Water Monitoring Result at Monitoring Station E - Channelized nullah across the Project site (Upstream Control Station)

Date	Time	Weater Condition	Sampling Depth	Wat	er Temp °C	perature		pН			Salini ppt	,	D	O Satur	ation		DO mg/L			Turbid NTU			led Solids g/L
		Condition	m	Va	lue	Average	Va	lue	Average	Va	lue	Average	Va		Average	Va	lue	Average	Va		Average	Value	Average
02-10-21	-	- Fine	Surface	-	-	-	-	-	-	-	-	-	-	-	-	-	-	-	-	-	-	-	
04-10-21	-	- Fine	Surface	-	-	-	-	-	-	-	-	-	-	-	-	-	-	-	-	-	-	-	
06-10-21	-	- Fine	Surface	-	-	-	-	-	-	-	-	-	-	-	-	-	-	-	-	-	-	-	-
11-10-21	11:35 11:37	- Fine	Surface	25.00 25.00	25.00 25.00	25.00	7.23 7.24	7.23 7.24	7.24	0.02	0.02	0.02	121.5 120.3	121.7 120.2	120.93	9.98 9.88	9.95 9.88	9.92	21.77 21.49	21.55 21.24	21.51	3.7 4.6	4.15
15-10-21	8:50 8:52	- Cloudy	Surface	24.00	24.00	24.00	7.49 7.48	7.49 7.48	- 7.49	0.02	0.02	0.02	103.0 104.9	104.4 105.2	104.38	8.66 8.82	8.78 8.85	8.78	12.84 12.80	12.84 12.85	12.83	4.4 5.2	4.80
18-10-21	12:05 12:07	- Fine	Surface	22.90	22.90 22.90	- 22.90	7.88 7.88	7.88 7.88	- 7.88	0.02	0.02	0.02	126.5 126.2	126.4 124.3	125.85	10.88	10.88	10.83	11.93 11.92	11.92 11.92	11.92	2.5 3.5	3.00
20-10-21	11:05 11:07	- Fine	Surface	24.20	24.20 24.20	- 24.20	7.49 7.49	7.49 7.49	7.49	0.03	0.03	0.03	123.4 118.0	120.7 118.1	120.05	10.24 9.88	10.11 9.89	10.03	19.43 19.43	19.43 19.43	19.43	3.0	3.40
22-10-21	8:45 8:47	Cloudy	Surface		22.30	22.13	7.85 7.80	7.85 7.80	7.83	0.03		0.03	75.6 76.4	76.0 76.8	76.20	6.62 6.69	6.66 6.73	6.68	9.32 9.31	9.31 6.30	8.56	4.4	4.60
25-10-21	12:25 12:27	Fine	Surface		22.10	22.15	7.68 7.68		7.68	0.03	0.03	0.03	86.3 86.1	86.4 86.1	86.23	7.53 7.50	7.53 7.50	7.52	6.84	6.86 6.90	6.88	5 5.9	5.45
27-10-21	-	- Cloudy	-	-	-	-	-	-	-	-	-	-	-	-	-	-	-	-	-	-	-	-	
29-10-21	-	Fine	<u>-</u>	-	-	-	-	-		-	-	-	-	-	-	-	-		-	-	-	-	

Remarks:

Single underline denotes exceedance over Action Level. Double underline denotes exceedance over Limit Level.

Upstream Monitoring Station (Monitoring Station E) would be taken as control reference for exceedance investigation only.



### Water Monitoring Result at Monitoring Station F - Channelized nullah across the Project site (Downstream Impact Station)

Date	Time	Weater Condition	Sampling Depth	Wate	er Temp °C	erature		pH -			Salini	,	D	O Satur %	ation	DO mg/L				Turbid NTU	,	Suspended Solids mg/L	
		Condition	m	Va		Average	Va	lue -	Average	Va	ppt lue	Average	Va		Average	Va	lue	Average	Va	alue	Average	Value	Average
02-10-21	12:15	Fine	Surface	26.80		26.85	7.81	7.81	7.8	0.10	0.10	0.10	78.2	78.2	78.43	6.20	6.24	6.2	9.14	9.13	9.1	10.1	10.6
02 10 21	12:17	Tillo	Gunace	26.90	26.90	20.00	7.81	7.81	7.0	0.10	0.10	0.10	78.5	78.8	70.40	6.25	6.29	0.2	9.00	8.99	5.1	11.0	10.0
04-10-21	12:50	Fine	Surface	25.60	25.60	25.60	8.04	8.04	8.0	0.11	0.11	0.11	77.6	78.0	78.05	6.36	6.39	6.4	4.50	4.60	4.6	3.8	4.0
011021	12:52	1 1110	Curraco	25.60	25.60	20.00	8.04	8.04	0.0	0.11	0.11	0.11	78.1	78.5	70.00	6.40	6.39	0.1	4.60	4.61	1.0	4.2	1.0
06-10-21	9:30	Fine	Surface	25.10	25.10	25.15	8.06	8.06	8.1	0.08	0.08	0.08	116.8	117.4	116.78	9.62	9.67	9.6	10.07	10.08	10.1	1.6	1.7
	9:32	10	Cunaco	25.20	25.20	20110	8.06	8.06	0	0.07	0.07	0.00	116.3	116.6		9.57	9.66	0.0	10.08	10.08		1.7	
11-10-21	12:05	Fine	Surface	24.80	24.80	24.80	7.47	7.47	7.5	0.03	0.03	0.03	106.0	105.8	105.73	8.77	8.76	8.7	8.96	8.67	8.7	4.5	4.1
21	12:07	10	Cunaco	24.80	24.80	2 1.00	7.47	7.47	7.10	0.03	0.03	0.00	105.6	105.5		8.73	8.72	<b></b>	8.66	8.64	<b>5</b>	3.7	
15-10-21	8:30	Cloudy	Surface	24.20	24.20	24.20	8.15	8.15	8.2	0.07	0.07	0.07	115.9	115.9	115.25	9.72	9.72	9.7	16.24	16.23	16.2	8.0	8.1
	8:32	,		24.20	24.20		8.15	8.15		0.07	0.07		114.7	114.5		9.61	9.59		16.23	16.23		8.1	
18-10-21	12:30	Fine	Surface	22.30	22.30	22.30	7.80	7.80	7.8	0.05	0.05	0.05	122.0	120.8	120.05	10.60	10.56	10.5	6.52	6.52	6.5	1.3	2.4
	12:32	-		22.30	22.30		7.80	7.80		0.05	0.05		120.4	117.0		10.45	10.37		6.55	6.56		3.4	
20-10-21	11:25	Fine	Surface	23.80	23.80	23.80	7.52	7.52	7.5	0.04	0.04	0.04	133.5	133.5	131.90	11.27	11.27	11.1	8.97	8.84	8.8	1.8	1.7
	11:27			23.80	23.80		7.52	7.52		0.04	0.04		131.2	129.4		11.07	10.91		8.69	8.63		1.6	
22-10-21	8:15	Cloudy	Surface	22.70	22.70	22.60	8.00	8.00	8.0	0.09	0.09	0.09	77.5	77.9	78.20	6.70	6.73	6.8	6.04	6.04	6.0	1.5	1.5
	8:17	,		22.50	22.50		7.96	7.96		0.09	0.09		78.5	78.9		6.79	6.83		6.02	6.04		1.5	
25-10-21	11:05	Fine	Surface	22.60	22.60	22.75	8.05	8.05	8.1	0.07	0.07	0.07	83.8	84.4	84.00	7.22	7.27	7.2	19.42	19.46	19.5	16.7	17.0
	11:52			22.90	22.90		8.05	8.05		0.07	0.07		84.0	83.8		7.23	7.21	_	19.48	19.48	- 1-2	17.2	
27-10-21	12:10	Cloudy	Surface	23.20	23.20	23.20	7.81	7.81	7.8	0.07	0.07	0.07	97.8	97.3	97.63	8.35	8.31	8.3	20.36	20.42	20.4	4.4	4.1
	12:12		23.7400	23.20	23.20	_0.20	7.80	7.80	0	0.07	0.07	3.0.	97.7	97.7		8.34	8.34	0.0	20.40	20.40		3.7	
29-10-21	14:50	Fine	Surface	23.60	23.60	23.65	7.84	7.84	7.8	0.06	0.06	0.06	115.3	115.0	114.75	9.73	9.20	9.5	23.89	23.89	23.9	4.6	4.9
20 10 21	14:52		Janaoo	23.70	23.70	23.00	7.84	7.84	7.0	0.06	0.06	3.00	114.4	114.3		9.62	9.62	0.0	23.89	23.89	20.0	5.2	

Remarks:

Single underline denotes exceedance over Action Level. Double underline denotes exceedance over Limit Level.



## Water Monitoring Result at Monitoring Station H - Ma Yau Tong Stream (Upstream Control Station)

Date	Time	Weater Condition	Sampling Depth	Wat	er Temp	perature		рН -		Salinity ppt		DO Saturation			DO mg/L				Turbidity NTU	Suspended Solids mg/L			
		Condition	m	Va	lue	Average	Va	lue	Average	Va	lue	Average	Va	lue	Average	Va	ılue	Average	Va	lue	Average	Value	Average
02-10-21	12:30	Fine	Surface	28.30	28.30	28.30	7.43	7.43	7.4	0.55	0.55	- 0.55	70.1	70.2	54.49	5.43	5.44	5.4	6.62	6.72	6.7	4.7	4.3
02 10 21	12:32	Tille	Cultuoc	28.30	28.30	20.00	7.43	7.43	7.4	0.55	0.55	0.00	70.6	7.1	04.40	5.47	5.45	0.4	6.64	6.67	0.1	3.8	4.0
04-10-21	10:35	Fine	Surface	22.10	22.10	22.10	8.01	8.01	8.0	0.61	0.61	0.61	77.6	78.0	78.10	6.36	6.39	6.4	5.21	5.21	5.2	10.3	6.8
04 10 21	10:37	Tille	Cultuoc	22.10	22.10	22.10	8.00	8.00	0.0	0.61	0.61	0.01	78.3	78.5	70.10	6.40	6.39	0.4	5.22	5.24	0.2	3.2	0.0
06-10-21	10:30	Fine	Surface	26.70	26.70	26.70	7.28	7.28	7.3	0.67	0.67	0.67	103.6	103.5	103.45	8.27	8.26	8.3	15.76	15.70	15.7	67.2	34.4
00-10-21	10:32	Tille	Guilace	26.70	26.70	20.70	7.22	7.22	7.5	0.66	0.66	0.07	103.3	103.4	103.43	8.24	8.25	0.5	15.73	15.72	13.7	1.6	34.4
11-10-21	10:15	Fine	Surface	25.70	25.70	25.70	8.35	8.35	8.4	0.15	0.15	0.15	110.5	110.5	110.50	9.01	9.01	9.0	61.61	63.30	62.9	89.3	86.9
11 10 21	10:17	Tille	Cultuoc	25.70	25.70	20.70	8.35	8.35	0.4	0.15	0.15	0.10	110.7	110.3	110.00	9.02	8.98	0.0	63.33	63.28	02.0	84.5	00.0
15-10-21	9:15	Cloudy	Surface	24.80	24.80	24.60	7.23	7.23	7.2	0.12	0.12	0.12	121.2	120.2	119.55	10.12	10.05	9.9	16.18	16.22	16.2	15.2	15.4
10 10 21	9:17	Cloudy	Cultuoo	24.40		7.20	7.20	7.2	0.12	0.12	0.12	119.4	117.4		9.89	9.61	0.0	16.23	16.23	10.2	15.5	10.1	
18-10-21	11:30	Fine	Surface	22.20	22.20	22.20	8.07	8.07	8.1	0.23	0.23	0.23	118.8	118.7	117.80	10.33	10.32	10.2	14.62	14.62	14.6	97.5	98.8
10 10 21	11:32	Tille	Cultuoc	22.20	22.20	ZZ.ZO	8.06	8.06	0.1	0.23	0.23	0.20	117.7	116.0	117.00	10.23	10.09	10.2	14.62	14.62	14.0	100.0	30.0
20-10-21	10:20	Fine	Surface	24.60	24.60	24.60	7.95	7.95	8.0	0.33	0.33	0.33	125.4	125.7	124.49	10.41	10.44	10.3	109.20	109.50	109.5	95.0	96.7
20 10 21	10:22	1 1110	Cultuoo	24.60	24.60	21.00	7.95	7.95	0.0	0.33	0.33	0.00	123.9	123.0	121.10	10.27	10.21	10.0	109.60	109.70	100.0	98.3	33.7
22-10-21	11:10	Cloudy	Surface	22.00	22.00	21.95	7.36	7.36	7.3	0.37	0.37	0.37	77.8	77.9	78.35	6.80	6.81	6.9	8.34	8.38	8.4	3.4	3.3
	11:12	•	<b>G G</b>	21.90	21.90		7.32	7.32		0.37	0.37		78.7	79.0	. 5.55	6.88	6.91	0.0	8.39	8.38	<b>U</b>	3.1	
25-10-21	10:55	Fine	Surface	22.90	22.90	22.95	7.99	7.99	8.0	0.50	0.50	0.50	78.8	78.9	78.88	6.75	6.76	6.8	22.31	22.36	22.4	2.9	3.3
	10:57	0	23.1400	23.00	23.00		7.98	7.98	5.0	0.50	0.50		79.1	78.7	. 5.55	6.77	6.74	5.0	22.42	22.37		3.7	
27-10-21	10:20	Cloudy	Surface	23.20	23.20	23.25	8.06	8.06	8.1	0.45	0.45	0.45	121.2	121.0	120.28	10.19	10.17	10.1	9.93	9.93	9.9	2.3	2.3
	10:22	2.244)	23.1400	23.30	23.30		8.06	8.06		0.45	0.45		120.3	118.6	3.20	10.11	9.86		9.93	9.93	0.0	2.3	
29-10-21	13:55	Fine	Surface	24.90	24.90	24.95	7.89	7.89	7.9	0.42	0.42	0.42	188.5	191.2	190.25	15.48	15.70	15.6	11.30	11.31	11.2	2.3	2.2
20 10 21	13:57		Juliado	25.00	25.00	23.00	7.90	7.90	1.5	0.42	0.42	J.¬Z	190.4	190.9	100.20	15.63	15.67	10.0	11.12	11.11	11.6	2.0	

Remarks:

Single underline denotes exceedance over Action Level.

Double underline denotes exceedance over Limit Level.

Upstream Monitoring Station (Monitoring Station H) would be taken as control reference for exceedance investigation only.



## Water Monitoring Result at Monitoring Station I - Ma Yau Tong Stream (Downstream Impact Station)

Date	Time	Weater	Sampling Depth	Wat		erature		рН			Salini	•	D	O Satur	ation		DO			Turbid	,		led Solids
Bato		Condition	m	Va	°C llue	Average	Va	llue	Average	Va	ppt lue	Average	Va	% llue	Average	Val	mg/L lue	Average	Va	NTU alue	Average		g/L Average
	12:50		Surface		29.30		7.83		7.8	0.13			74.2		74.78	5.68	5.71		4.54	4.50		3.7	
02-10-21	12:52	Fine		29.20	29.20	29.25	7.83	7.83		0.13	0.13	0.13	75.0	75.2		5.72	5.75	5.7	4.47	4.46	4.5	3.8	3.8
	11:00			22.90	22.90	22.00	7.94	7.94		0.21	0.21	0.21	74.2	74.9	74.90	5.80	5.86		3.06	3.07		9.5	
04-10-21	11:02	Fine	Surface	22.90	22.90	22.90	7.94	7.94	7.9	0.21	0.21		75.1	75.4		5.88	5.90	5.9	3.09	3.10	3.1	3.4	6.5
06-10-21	11:05	Fine	Surface	27.40	27.40	27.40	7.61	7.61	7.6	0.22	0.22	0.22	103.7	104.5	104.92	8.20	8.26	8.3	5.95	5.97	6.0	4.7	11.3
00-10-21	11:07	Fille		27.40	27.40	27.40	7.67 7.67	7.0	0.22	0.22	0.22	105.3	105.8	104.83	8.32	8.37	0.3	5.96	5.96	6.0	17.8	11.3	
11-10-21	11:00	Fine	Surface	26.30	26.30	23.85	8.02	8.02	8.0	0.11	0.11	0.11	122.4	122.6	121.78	9.83	9.86	9.8	71.61	71.52	71.3	50.4	49.2
11 10 21	11:02	1 1110	Cultuoc	16.40	26.40	20.00	8.01	8.01	0.0	0.11	0.11	0.11	121.1	121.0	121.70	9.81	9.72	J.0	71.17	71.09	71.0	47.9	70.2
15-10-21	9:35	Cloudy	Surface	24.90	24.90	24.90	7.42	7.42	7.4	0.13	0.13	0.13	105.6	106.1	106.48	8.74	8.78	8.8	25.45	25.45	25.5	21.6	21.6
.0 .0	9:37	1	<b>5</b> 6.1.4.55	24.90	24.90		7.43	7.43		0.13	0.13		107.2	107.0		8.87	8.86		25.45	25.47	20.0	21.5	
18-10-21	11:50	Fine	Surface	23.10	23.10	23.10	7.95	7.95	8.0	0.17	0.17	0.17	131.4	130.9	129.90	11.25	11.20	11.1	48.10	48.16	48.1	23.1	24.0
	11:52			23.10	23.10		7.95	7.95		0.17	0.17		129.2	128.1		11.06	10.96		48.13	48.04	1	24.9	
20-10-21	10:25	Fine	Surface	25.40	25.40	25.40	8.00	8.00	8.0	0.19	0.19	0.19	113.9	114.3	113.38	9.32	9.36	9.3	63.80	63.07	62.7	34.0	35.1
	10:27			25.40	25.40		7.99	7.99		0.19	0.19		113.0	112.3		9.25	9.19		61.88	61.99		36.2	
22-10-21	11:35	Cloudy	Surface	21.80	21.80	21.75	7.56	7.56	7.6	0.20	0.20	0.20	80.4	80.4	80.35	7.06	7.06	7.1	15.00	15.00	15.0	2.7	5.2
	11:37			21.70	21.70		7.60	7.60		0.20	0.20		80.3	80.3		7.05	7.05		14.98	14.97		7.7	
25-10-21	11:30	Fine	Surface	23.50	23.50	23.48	7.97	7.97	8.0	0.21	0.21	0.21	85.1	84.4	84.30	7.22	7.15	7.2	7.82	7.84	7.9	3.4	3.3
	11:32			23.30	23.60		7.97	7.97		0.21	0.21		84.0	83.7		7.12	7.18		7.87	7.87		3.1	
27-10-21	11:30	Cloudy	Surface	24.10	24.10	24.15	7.70	7.70	7.7	0.21	0.21	0.21	113.7	112.8	112.28	9.53	9.46	9.4	7.00	6.92	6.8	2.0	2.1
	11:32			24.20	24.20		7.69	7.69		0.21	0.21		111.7	110.9		9.37	9.30		6.82	6.65		2.2	
29-10-21	14:15	Fine	Surface	25.20	25.20	25.25	7.92	7.92	7.9	0.21	0.21	0.21	121.9	122.3	120.58	10.00	10.03	9.9	9.12	9.11	9.1	2.5	3.0
	14:17			25.30	25.30		7.90	7.90		0.21	0.21		120.3	117.8		9.86	9.61		9.01	9.02		3.4	

Remarks:

Single underline denotes exceedance over Action Level.

Double underline denotes exceedance over Limit Level.



### Water Monitoring Result at Monitoring Station AC1 - Channelized nullah across the Project site (Upstream Reference Station)

Date	Time	Weater Condition	Sampling Depth	Wat	ter Tem	perature		pH -			Salini		С	O Satu			DO		Turbidity NTU			Suspended Solids mg/L		
		Condition	m	Va	alue	Average	Va	ılue	Average	Va	ppt llue	Average	Va	alue	Average	Va	mg/L lue	Average	Va	alue	Average	Value	Average	
02-10-21	-	Fine	-	-	-	_	-	-	_	-	-	-	-	-		-	-	-	-	-	_	-	_	
	-			-	-		-	-		-	-	1	-	-		-	-	1	-	-		-	<u> </u>	
04-10-21	-	Fine	-	-	-		-	-		-	-	-	-	-	-	-	-	-	-	-		-		
	-			-	-		-	-		-	-		-	-		-	-		-	-	<u> </u>	-	<u> </u>	
06-10-21	-	Fine	-	-	-		-	-		-	-	_	-	-	-	-	-	_	-	-		-	-	
	-			- 	-		-	-		-	-		-	<u>-</u>		-	-		-	<u>-</u>	<u> </u>	-	<u> </u>	
11-10-21	-	Fine	-	-	-   _	-	- -	-	-	-	-	-	-	- -	-	<u>-</u>	-	_	-	-	-	-	-	
		<u> </u>	<u> </u>	_	_		-	_		-	_		_	_		_	_		-	_	<u> </u>	-	<u> </u>	
15-10-21	-	- Cloudy	-	-	-	-	-	-	-	-	-	-	-	-	-	-	-	-	-	-	-	-	-	
40.40.04	-			-	-		-	_		-	-		-	-		-	-		-	-		-		
18-10-21	-	- Fine	-	-	-	-	-	-	-	-	-	-	-	-	-	-	-	-	-	-		-		
20-10-21	-	Fine	-	-	-	_	-	-	_	-	-	_	-	-		-	-	_	-	-	_	-	_	
	-		1	-	-		-	-		-	-		-	-		-	-		-	-		-		
22-10-21	-	Cloudy	-	-	-		-	-		-	-	_	-	-	-	-	-	_	-	-		-	-	
	-			- 	- T		-	- 1		-	-		-	- 1		-	-		-	- 	<u> </u>	-	<u> </u>	
25-10-21	-	Fine	-	-	-	-	-	-	-	-	-	_	-	-	-	-	-	_	-	-	-	-	-	
	-	<u> </u>	<u> </u>	-	-   -		-	-   _		-	-		-	-   _		<u>-</u>	-		-	-   _	<u> </u> 	-	<u> </u>	
27-10-21	-	Cloudy	-	-	_	-	<u>-</u>		-		-	_		_	-	<u> </u>		-	-	-	-	<u>-</u>	-	
	-			<u> </u>   -	_		-	<u> </u>		-	-		-	_		-	-		-	_		-	<u> </u>	
29-10-21	-	Fine	-	-	-	-	-	_	-	-	-	-	-	-	-	-	-	-	-	-	-	-	-	

Remarks:

Upstream Monitoring Station (Monitoring Station AC1) would be taken as reference for exceedance investigation only.



# Water Monitoring Result at Monitoring Station AC2 - Channelized nullah across the Project site (Upstream Reference Station)

Date	Time	Weater Condition	Sampling Depth m	Water Tem		V	pH -			Salinit ppt	,		OO Satur		V-I	DO mg/L		V	Turbidity NTU		m	ded Solids g/L
				Value	Average	Ì	lue	Average		ılue	Average		alue	Average	Valu		Average		lue	Average	Value	Average
02-10-21	12:00	Fine	Surface	27.20 27.20	27.25	8.32	8.32	8.3	0.07	0.07	0.07	84.4	85.2	85.15	6.69	6.72	6.7	8.52	8.52	8.5	3.2	2.8
	12:02			27.30 27.30		8.32	8.32		0.07	0.07		85.5	85.5		6.55	6.76		8.53	8.53		2.3	
04-10-21	11:40	Fine	Surface	26.30 26.30	26.35	8.40	8.40	8.4	0.11	0.11	0.11	78.0	78.1	78.35	6.27	6.28	6.3	5.55	5.56	5.6	5.4	5.0
04-10-21	11:42	rille		26.40 26.40	20.33	8.39	8.39	0.4	0.11	0.11	0.11	78.5	78.8	70.00	6.31	6.33	0.3	5.66	5.56	5.0	4.6	3.0
00.40.24	9:55	Fine	Cuntons	25.10 25.10	25.40	7.52	7.52	7.5	0.05	0.05	0.05	112.9	113.2	440.00	9.31	9.34	0.2	4.37	4.37	4.4	1.7	4.0
06-10-21	9:57	Fine	Surface	25.10 25.10	25.10	7.54	7.54	7.5	0.05	0.05	0.05	113.2	113.6	113.23	9.33	9.36	9.3	4.37	4.36	4.4	1.8	1.8
44.40.04	11:45	P	_	24.50 24.50	04.55	7.47	7.47	7.5	0.04	0.04	0.04	100.2	99.6		8.34	8.29	0.0	13.75	73.78	00.0	6.4	0.0
11-10-21	11:45	Fine	Surface	24.60 24.60	24.55	7.47	7.47	7.5	0.04	0.04	0.04	100.6	100.6	100.25	8.37	8.37	8.3	13.79	13.89	28.8	5.6	6.0
45.40.04	8:45	Oleverte	Surface	23.80 23.80	00.00	7.52	7.52	7.5	0.06	0.06	0.00	106.7	7 110.2	109.63	9.28	95	0.4	5.84	5.81	5.0	2.0	0.4
15-10-21	8:47	Cloudy		23.80 23.80	23.80	7.53	7.53	7.5	0.06	0.06	0.06	110.7	110.9	109.63	9.39	9.40	9.4	5.87	5.89	5.9	2.1	2.1
40.40.04	12:15	P	0(	22.80 22.80	00.00	7.97	7.97	0.0	0.06	0.06	0.00	107.1	106.9	400.00	9.22	9.21	0.0	11.97	11.98	40.0	3.3	5.0
18-10-21	12:17	Fine	Surface	22.80 22.80	22.80		7.98	8.0	0.06	0.06	0.06	106.9	106.8	106.93	9.20	9.20	9.2	11.93	11.92	12.0	7.9	5.6
20.40.24	11:15	Fine	Cuntons	24.10 24.10	24.10	7.80	7.80	7.0	0.05	0.05	0.05	98.6	98.7	98.98	8.27	8.28	0.0	9.97	9.99	40.0	3.0	2.0
20-10-21	11:17	Fine	Surface	24.10 24.10	24.10	7.79	7.79 7.79	7.8	0.05	0.05	0.05	99.3	99.3		8.33	8.32	8.3	10.11	10.00	10.0	3	3.0
22.40.24	8:35	Claudy	Cuntons	22.00 22.00	22.00	7.93	7.93	7.0	0.06	0.06	0.00	77.8	77.2		6.79	6.75	C 0	7.71	7.73	7.7	1.5	444
22-10-21	8:37	Cloudy	Surface	22.00 22.00	22.00	7.91	7.91	7.9	0.06	0.06	0.06	77.6	77.2	77.45	6.78	6.75	6.8	7.72	7.80	7.7	26.7	14.1
25 40 24	12:15	Fin a	Curtons	22.40 22.40		7.95	7.95	0.0	0.05	0.05	0.05	84.1	84.7	04.60	7.30	7.36	7.0	9.20	9.26	0.2	2.1	4.0
25-10-21	12:17	Fine	Surface	22.60 22.60	22.50	7.96	7.96	8.0	0.05	0.05	0.05	85.2	84.7	84.68	7.39	7.34	7.3	9.28	9.27	9.3	7.1	4.6
27.40.04	11:55	Claude	Curtoss	23.00 23.00	23.00	7.84	7.84	7.0	0.06	0.06	0.06	120.4	120.7	110.70	10.31	10.34	10.2	7.56	7.66	77	1.3	4.6
27-10-21	11:57	Cloudy	Surface	23.00 23.00	23.00	7.84	7.84	7.8	0.06	0.06	0.06	120.0	117.7	119.70	10.27	10.08	10.3	7.75	7.67	7.7	1.9	1.6
20.40.04	14:40	Fi	Confee a	23.70 23.70		7.92	7.92	7.0	0.09	0.09	0.00	118.7	117.8	116.75	9.98	9.91		31.40	31.45	04.5	34.5	04.0
29-10-21	14:44	Fine	Surface	23.80 23.80	23.75	7.91	7.91	7.9	0.09	0.09	0.09	115.2	115.3		9.68	9.69	9.8	31.43	31.74	31.5	34.6	34.6

Remarks:

Upstream Monitoring Station (Monitoring Station AC2) would be taken as reference for exceedance investigation only.

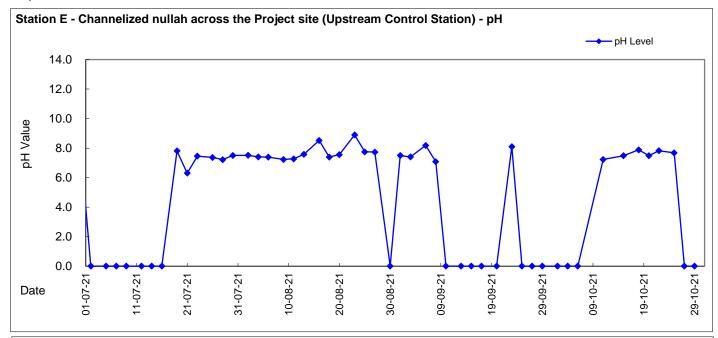


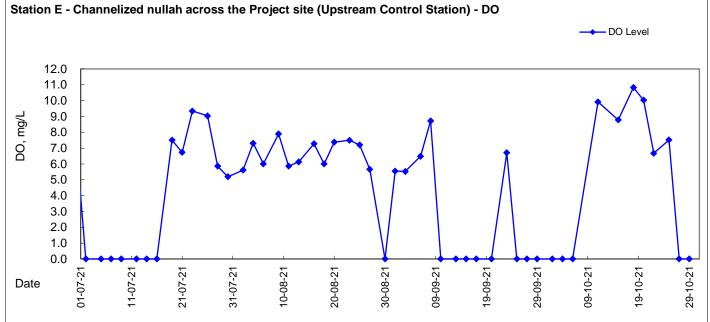
# Water Monitoring Result at Monitoring Station AC3 - Channelized nullah across the Project site (Upstream Reference Station)

Date	Time	Weater Condition	Sampling Depth	Wat	er Temp °C	erature		pH -			Salinit ppt	ty	D	O Satur %	ation		DO mg/L		Turbidity NTU			Suspended Solids mg/L	
		Condition	m	Va	_	Average	Va	lue	Average	Va	lue	Average	Va		Average	Va		Average	Va		Average	Value	
02-10-21	12:05	Fine	Surface	27.30	27.30	27.20	8.07	8.07	8.1	0.07	0.07	0.07	77.2	77.4	77.58 -	6.14	6.15	6.2	6.54	6.58	6.6	1.3	1.5
	12:05	riile		27.10	27.10		8.06	8.06	0.1	0.07	0.07		77.8	77.9		6.18	6.19	0.2	6.66	6.65	0.0	1.7	1.5
04-10-21	11:50	Fine	Surface	26.00	26.00	26.00	8.00	8.00	8.0	0.08	0.08	0.08	73.2	73.9	73.93	5.93	5.99	6.0	5.18	5.19	5.2	1.6	1.6
04-10-21	11:52	rine	Surface	26.00	26.00	20.00	8.00	8.00	6.0	0.08	0.08	0.06	74.1	74.5	73.93	6.00	5.99	6.0	5.18	5.19	5.2	1.5	1.0
06-10-21	9:40	Fine	Surface	25.00	25.00	25.00	7.60	7.60	7.6	0.05	0.05	0.05	112.2	112.7	112.68	9.27	9.31	9.3	6.22	6.19	6.2	1.4	1.4
00-10-21	9:42	rine	Surface	25.00	25.00	25.00	7.62	7.62	7.0	0.05	0.05	0.05	112.8	113.0	112.00	9.32	9.33	9.3	6.18	6.17	0.2	1.4	1.4
11-10-21	11:55	Fine	Surface	24.80	24.80	24.80	7.49	7.49	7.5	0.03	0.03	0.03	114.5	114.7	113.95	9.43	9.45	9.5	11.06	11.06	11.0	6	5.7
11-10-21	11:57	rine	Surface	24.80	24.80		7.49		7.5	0.03	0.03		113.5	113.1	113.95	9.68	9.31	9.0	11.03	11.00	11.0	5.4	5.7
15-10-21	8:40 Cloud	Cloudy	Surface	23.90	23.90	23.95	7.57	7.57	7.6	0.07	0.07	0.07	112.4	110.9	111.68	9.47	9.34	9.4	13.61	13.63	13.7	4.6	4.8
15-10-21	8:42	1	Surface	24.00	24.00	23.93	7.58	7.58	7.0	0.07	0.07		111.5	111.9	111.00	9.41	9.43	9.4	13.68	13.69	13.7	4.9	4.0
18-10-21	12:20	Fine	Surface	22.32	22.30	22.31	7.63	7.63	7.6	0.04	0.04	0.04	140.4	140.4	139.55	12.20	12.20	12.1	9.30	9.31	9.3	1.8	1.7
10-10-21	12:22	i iiie	Surface	22.30	22.30	22.51	7.62		7.0	0.04	0.04	0.0 .	139.7	137.7	139.33	12.13	11.94	12.1	9.32	9.32	9.5	1.5	1.7
20-10-21	11:35	Fine	Surface	23.90	23.90	23.90	7.53	7.53	7.5	0.04	0.04	0.04	125.3	124.3	123.73	10.51	10.49	10.4	8.46	8.51	8.5	1.1	1.4
20-10-21	11:37	Tille	Gunace	23.90	23.90		7.53	7.53	7.5	0.04	0.04		123.3	122.0	123./3	10.40	10.29	10.4	8.56	8.54	0.5	1.7	1.4
22-10-21	8:25	Cloudy	Surface	22.80	22.80	23.35	7.80	7.80	7.7	0.04	0.04	0.04	81.5	81.4	102.05	7.02	7.01	8.7	5.67	5.67	7.1	2.2	2.0
ZZ 10-Z1	8:27	Cloudy	Guilade	22.70	22.70	20.00	7.76	7.76	1.1	0.05	0.05	U.U <del>T</del>	81.9	82.0	102.00	7.06	7.06	<u> </u>	5.67	5.62	7.1	2.5	2.0
25-10-21	11:55	21:36	Surface	21.70	21.70	22.25	8.01	8.01	7.9	0.06	0.06	0.05	82.7	82.8	82.25	7.26	7.26	7.1	8.42	8.40	7.0	2	2.0
23 10-21	11:57	21.50	Guilace	21.80	21.80	22.20	8.03	8.03	1.9	0.06	0.06	0.00	82.9	82.8	02.20	7.27	7.25	7.1	8.40	8.40	7.0	1.2	2.0
27-10-21	12:17	Cloudy	Surface	23.10	23.10	23.05	7.79	7.79	7.8	0.07	0.02	0.06	90.7	89.3	88.95	7.75	7.63	7.6	11.33	11.13	12.3	5.9	5.7
21 10-21	10-21 Cloudy 12:19	Cloddy	Guilace	23.00	23.00	20.00	7.79	7.79	7.0	0.07	0.07		88.3	87.5	88.95	7.54	7.46	7.0	12.99	13.88	12.0	5.5	J.1
29-10-21	14:58	Fine	Surface	23.30	23.30	23.30	7.81	7.81	7.8	0.06	0.06	0.00	103.5	103.4		8.81	8.81	0.0	10.59	10.58	10.5	1.2	1.1
29-10-21	15:00	riile	Sunace	23.30	23.30	23.30	7.81	7.81	1.0	0.06	0.06	0.06	103.1	103.0	103.25	8.78	8.77	8.8	10.49	10.49	10.5	1.0	1.1

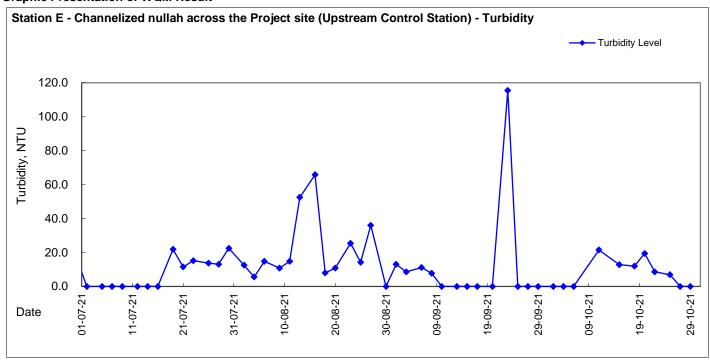
Remarks:

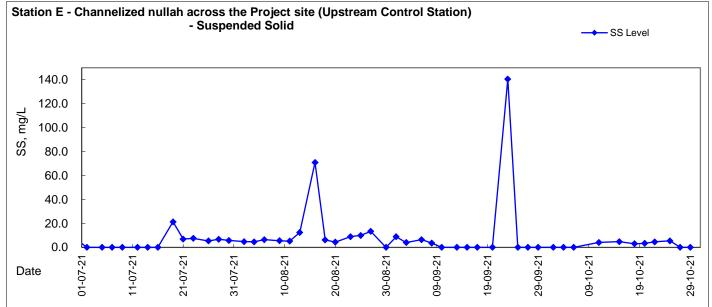
Upstream Monitoring Station (Monitoring Station AC3) would be taken as reference for exceedance investigation only.



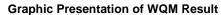


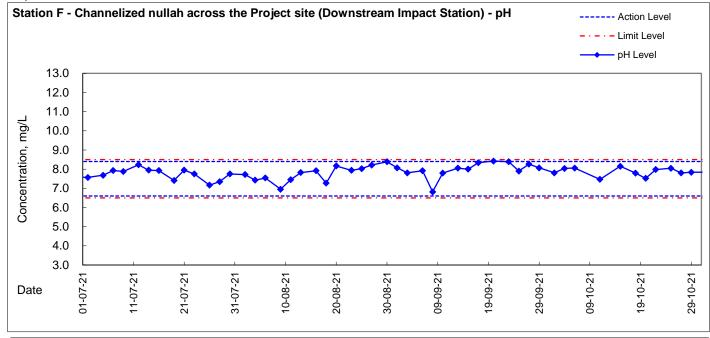


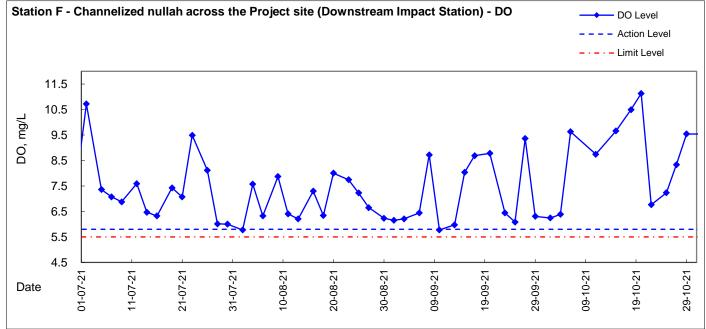




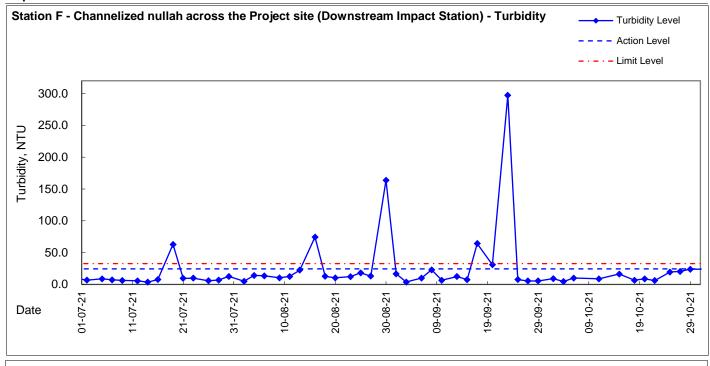


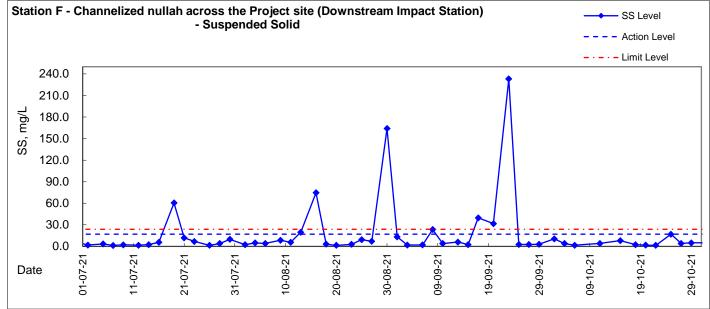




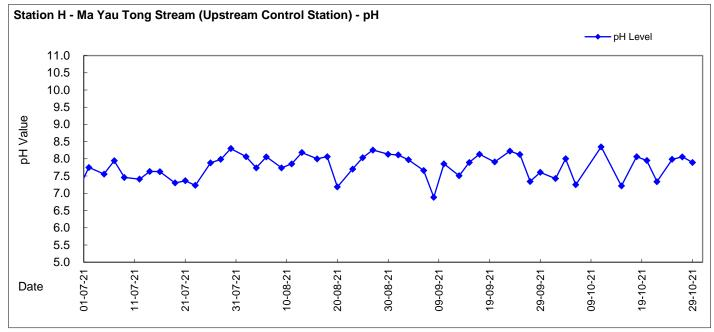


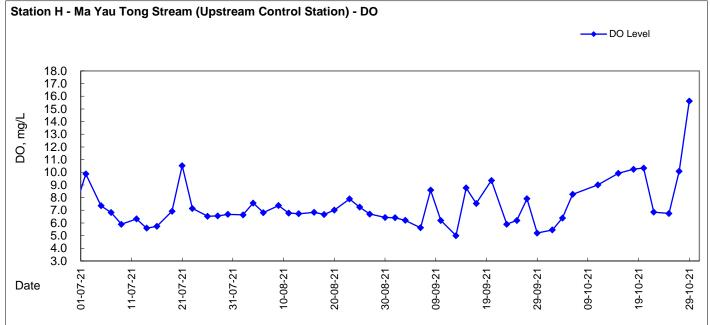




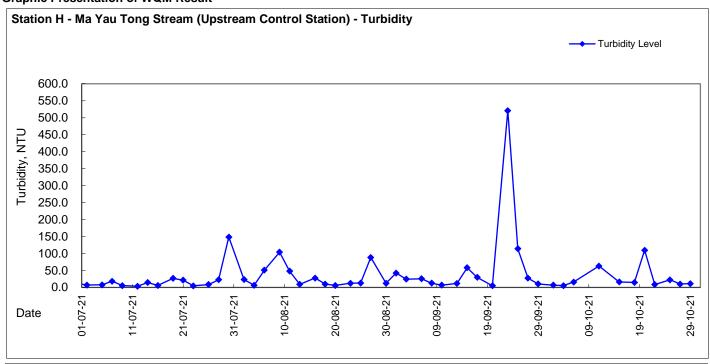


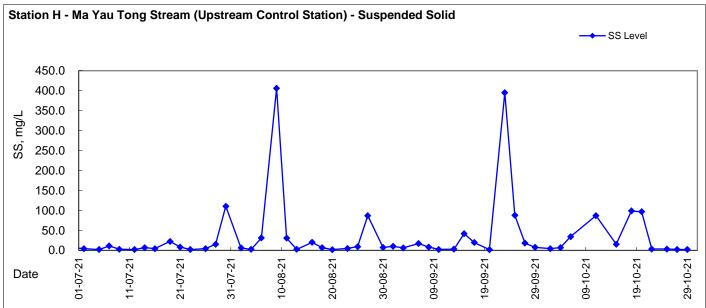




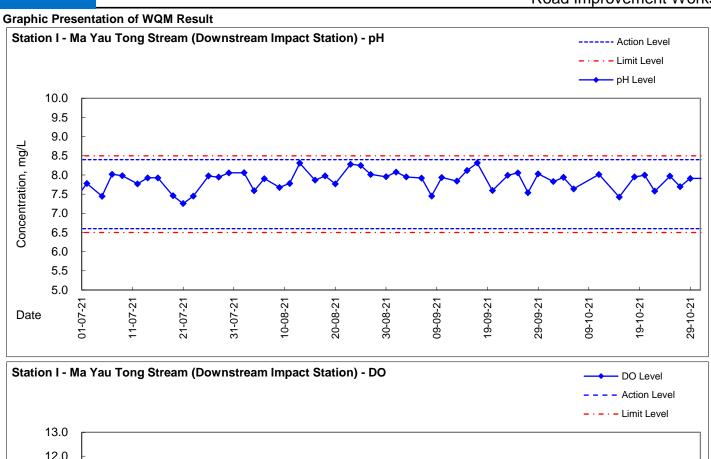


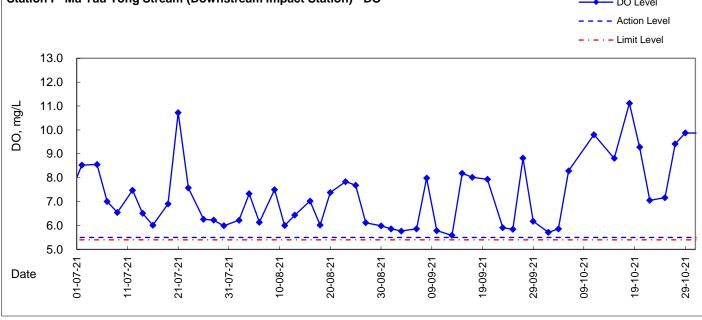




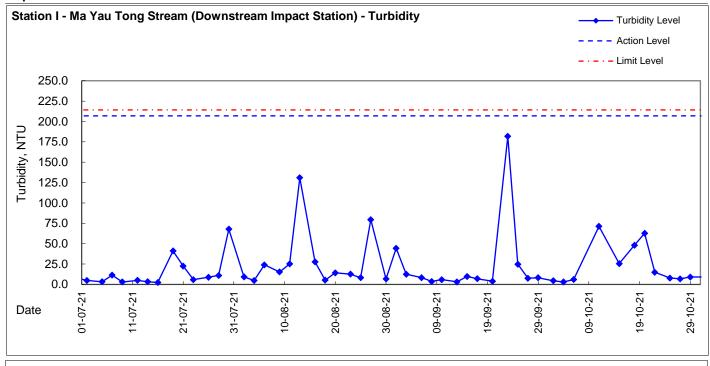


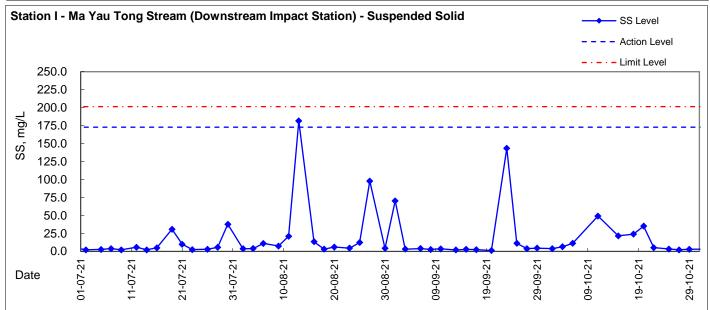




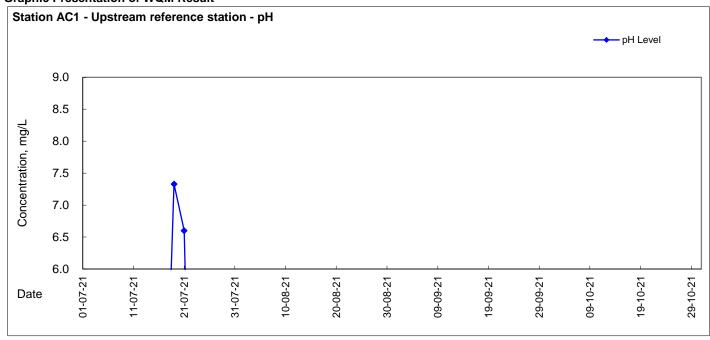


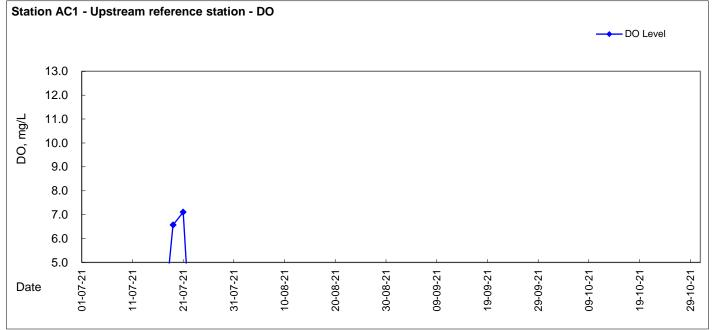


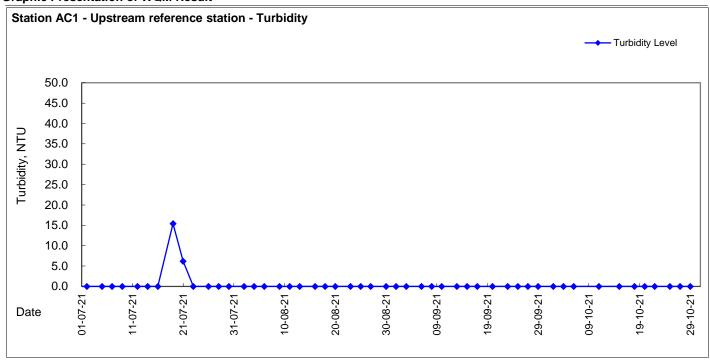


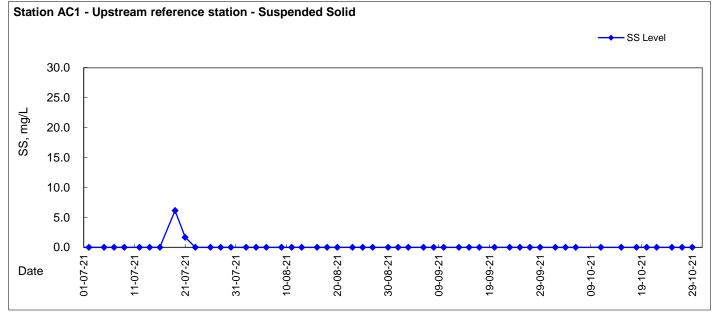




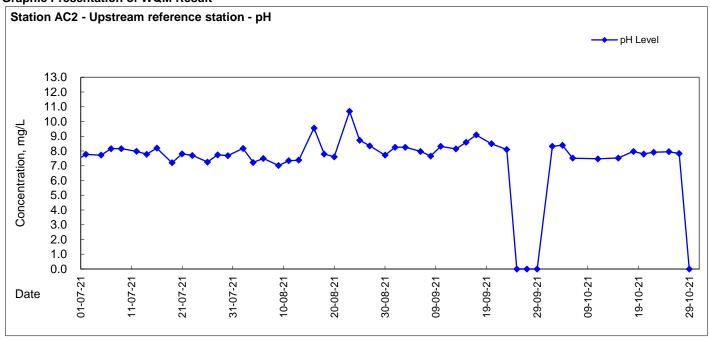


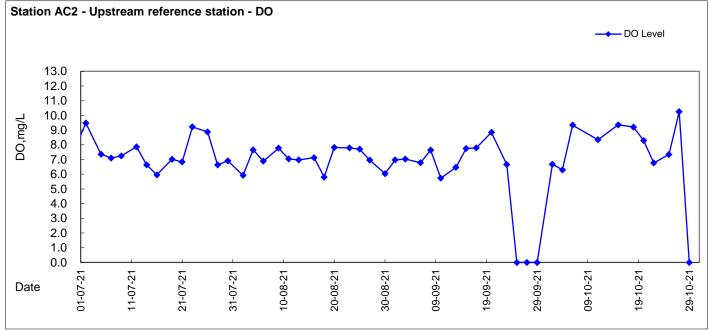






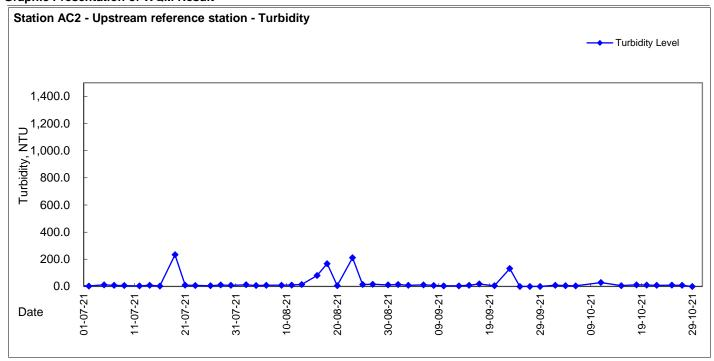


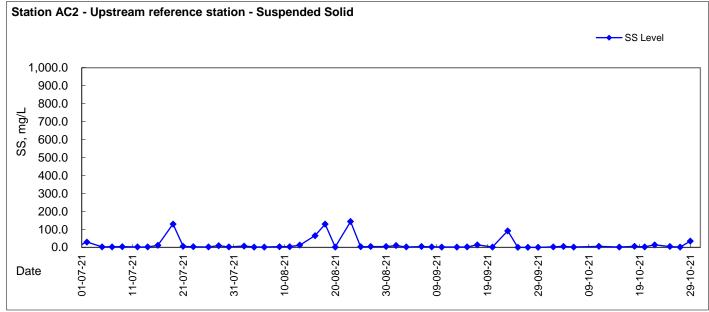






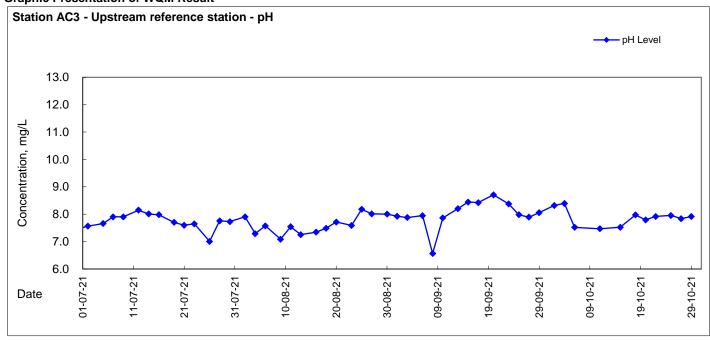
**Graphic Presentation of WQM Result** 

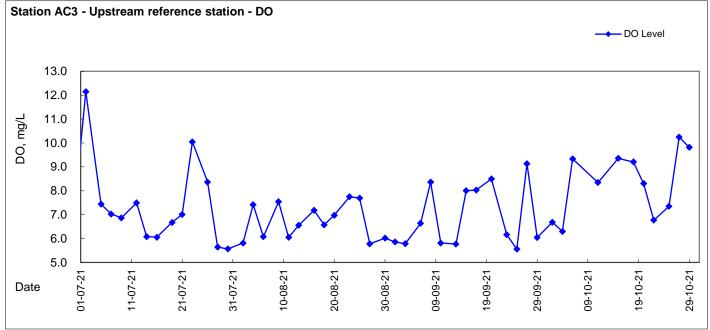




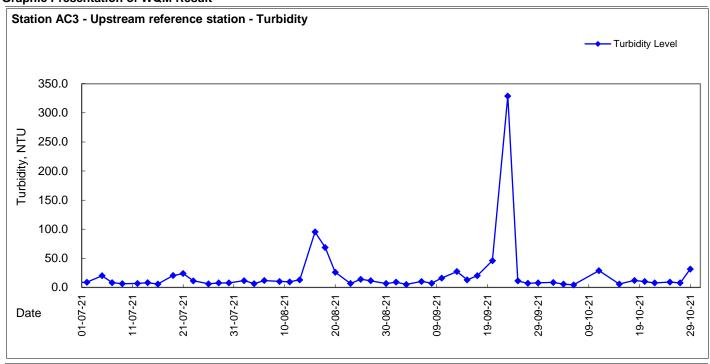


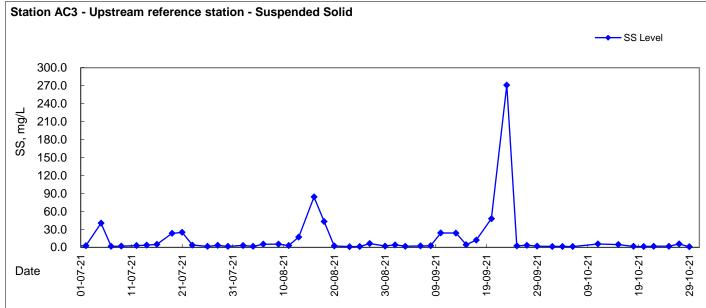
Graphic Presentation of WQM Result





**Graphic Presentation of WQM Result** 





### Appendix 5.5

Monthly Summary Waste Flow Table

Development of Anderson Road Quarry Site - Road Improvement Works and Pedestrian Connectivity Facilities Works Phase 2A

# **Monthly Summary Waste Flow Table for <u>2021</u> (year)**

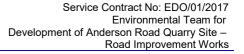
		Actual Quan	tities of Inert C&I	O Materials Genera	ted Monthly			Actual Quantities	of C&D Wastes (	Generated Monthly	
Month	Total Quantity Generated	Hard Rock and Large Broken Concrete	Reused in the Contract (see Note 6)	Reused in other Projects (see Note 6)	Disposed as Public Fill	Imported Fill	Metals	Paper/ cardboard packaging	Plastics (see Note 3)	Chemical Waste (see Note 5)	Others, e.g. general refuse
	(in '000m <sup>3</sup> )	(in '000m <sup>3</sup> )	(in '000m <sup>3</sup> )	(in '000m <sup>3</sup> )	(in '000m <sup>3</sup> )	(in '000m <sup>3</sup> )	(in '000 kg)	(in '000kg)	(in '000kg)	(in '000kg)	(in '000m <sup>3</sup> )
Jan	1.858	0.000	0.000	0.349	1.509	0.000	0.000	0.057	0.006	0.000	0.159
Feb	2.713	0.000	0.023	0.253	2.438	0.000	0.000	0.000	3.472	0.000	0.057
Mar	3.793	0.000	0.143	0.746	2.905	0.000	0.000	0.000	0.210	0.000	0.102
Apr	0.869	0.000	0.000	0.000	0.869	0.000	0.000	0.000	0.238	0.000	0.032
May	1.173	0.000	0.000	0.126	1.047	0.000	0.000	0.055	0.776	0.000	0.027
Jun	1.134	0.000	0.000	0.000	1.134	0.000	0.000	0.000	0.980	0.000	0.034
Sub-total	11.542	0.000	0.165	1.474	9.903	0.000	0.000	0.112	5.682	0.000	0.411
Jul	1.068	0.000	0.000	0.000	1.068	0.000	0.001	0.596	0.239	0.000	0.033
Aug	5.846	0.000	0.000	0.000	5.846	0.000	0.000	0.000	0.308	0.000	0.066
Sep	3.286	0.000	0.000	0.000	3.286	0.000	0.001	0.000	0.008	0.000	0.026
Oct	1.085	0.000	0.000	0.000	1.085	0.000	0.007	0.452	0.574	0.000	0.026
Nov											
Dec											
Total	22.827	0.000	0.165	1.474	21.188	0.000	0.009	1.160	6.811	0.000	0.562

Notes:

- (1) The performance targets are given in PS Clause 1.129 (4).
- (2) The waste flow table shall also include C&D materials that are specified in the Contract to be imported for use at the Site.
- (3) Plastics refer to plastic bottles/containers, plastic sheets/foam from packaging material and waste will be collected by recycler for recycling.
- (4) Use the conversion factor, density of general refuse (1  $t/m^3$ ) and inert C&D materials (2  $t/m^3$ ).
- (5) Use the conversion factor for chemical waste (0.88kg/L).
- (6) Assume a dump truck delivers 7.5 m<sup>3</sup> material in 1 trip.

### Appendix 6.1

**Event Action Plans** 



#### **Event and Action Plan for Construction Noise**

EVENT	ACTION										
	ET	IEC ER	CONTRACTOR								
Action Level being exceeded	Notify ER, IEC and Contractor;     Carry out investigation;     Report the results of investigation to the IEC, ER and Contractor;     Discuss with the IEC and Contractor on remedial measures required;     Increase monitoring frequency to check mitigation effectiveness.	<ol> <li>Review the investigation results submitted by the ET;</li> <li>Review the proposed remedial measures by the ER accordingly;</li> <li>Advise the ER on the effectiveness of the proposed remedial measures.</li> <li>Review the investigation failure in writing;</li> <li>Notify Contractor;</li> <li>Require Contractor to propose remedial measures for the analyzed noise problem;</li> <li>Ensure remedial measures are properly implemented.</li> </ol>	Submit noise mitigation proposals to ET Leader / ER;     Implement noise mitigation proposals.								
Limit Level being exceeded	Inform IEC, ER, Contractor and EPD;     Repeat measurements to confirm findings;     Increase monitoring frequency;     Identify source and investigate the cause of exceedance;     Carry out analysis of Contractor's working procedures;     Discuss with the IEC, Contractor and ER on remedial measures required;     Assess effectiveness of Contractor's remedial actions and keep IEC, EPD and ER informed of the results;     If exceedance stops, cease additional monitoring.	<ol> <li>Discuss amongst ER, ET, and Contractor on the potential remedial actions;</li> <li>Review Contractor's remedial actions whenever necessary to assure their effectiveness and advise the ER accordingly.</li> <li>Supervise the implementation of remedial measures;</li> <li>If exceedance continues, consider stopping the Contractor to continue working on that portion of work which causes the exceedance is abated.</li> </ol>	<ol> <li>Take immediate action to avoid further exceedance;</li> <li>Submit proposals for remedial actions to IEC and ER within 3 working days of notification;</li> <li>Implement the agreed proposals;</li> <li>Submit further proposal if problem still not under control;</li> <li>Stop the relevant portion of works as instructed by the ER until the exceedance is abated.</li> </ol>								



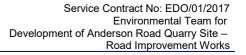
### **Event and Action Plan for Construction Air Quality**

EVENT		ACTION			
EVENT	ET	IEC	ER	CONTRACTOR	
ACTION LEVEL					
1. Exceedance for one sample	Identify source, investigate the causes of exceedance and propose remedial measures;     Inform Contractor, IEC and ER;     Repeat measurement to confirm finding;     Increase monitoring frequency to daily.	Check monitoring data submitted by ET;     Check Contractor's working method; and     Review and advise the ET and ER on the effectiveness of the proposed remedial measures.	Notify Contractor.	Identify source(s), investigate the causes of exceedance and propose remedial measures;     Implement remedial measures; and     Amend working methods agreed with the ER as appropriate	
2. Exceedance for two or more consecutive samples	<ol> <li>Identify source;</li> <li>Inform Contractor, IEC and ER;</li> <li>Advise the Contractor and ER on the effectiveness of the proposed remedial measures;</li> <li>Repeat measurements to confirm findings;</li> <li>Increase monitoring frequency to daily;</li> <li>Discuss with IEC and Contractor on remedial actions required;</li> <li>If exceedance continues, arrange meeting with Contractor, IEC and ER;</li> <li>If exceedance stops, cease additional monitoring.</li> </ol>	<ol> <li>Check monitoring data submitted by ET;</li> <li>Check Contractor's working method;</li> <li>Discuss with ET, ER and Contractor on possible remedial measures;</li> <li>Advise the ET and ER on the effectiveness of the proposed remedial measures;</li> <li>Supervise Implementation of remedial measures.</li> </ol>	<ol> <li>Confirm receipt of notification of exceedance in writing;</li> <li>Notify Contractor;</li> <li>Ensure remedial measures properly implemented.</li> <li>If exceedance continues, consider what portion of the work is responsible and instruct the Contractor to stop that portion of work until the exceedance is abated.</li> </ol>	1. Identify source and investigate the causes of exceedance; 2. Submit proposals for remedial measures to the ER with a copy to ET and IEC within three working days of notification; 3. Implement the agreed proposals; and 4. Amend proposal as appropriate.	



#### **Event and Action Plan for Construction Air Quality (Con't)**

FVENT		ACTION		
EVENT	ET	IEC	ER	CONTRACTOR
LIMIT LEVEL				
1. Exceedance for one sample	<ol> <li>Identify source, investigate the causes of exceedance and propose remedial measures;</li> <li>Inform Contractor, IEC, ER, and EPD;</li> <li>Repeat measurement to confirm finding;</li> <li>Increase monitoring frequency to daily;</li> <li>Assess effectiveness of Contractor's remedial actions and keep IEC, EPD and ER informed of the results.</li> </ol>	<ol> <li>Check monitoring data submitted by ET;</li> <li>Check Contractor's working method;</li> <li>Discuss with ET and Contractor on possible remedial measures;</li> <li>Advise the ER on the effectiveness of the proposed remedial measures;</li> <li>Supervise implementation of remedial measures.</li> </ol>	Confirm receipt of notification of exceedance in writing;     Notify Contractor;     Ensure remedial measures properly implemented.	<ol> <li>Identify source(s) and investigate the causes of exceedance;</li> <li>Take immediate action to avoid further exceedance;</li> <li>Submit proposals for remedial measures to ER with a copy to ET and IEC within three working days of notification;</li> <li>Implement the agreed proposals; and</li> <li>Amend proposal if appropriate.</li> </ol>
2. Exceedance for two or more consecutive samples	<ol> <li>Notify IEC, ER, Contractor and EPD;</li> <li>Identify source;</li> <li>Repeat measurement to confirm findings;</li> <li>Increase monitoring frequency to daily;</li> <li>Carry out analysis of Contractor's working</li> <li>procedures to determine possible mitigation to be implemented;</li> <li>Arrange meeting with IEC and ER to discuss the remedial actions to be taken;</li> <li>Assess effectiveness of Contractor's remedial actions and keep IEC, EPD and ER informed of the results;</li> <li>If exceedance stops, cease additional monitoring.</li> </ol>	<ol> <li>Check monitoring data submitted by the ET;</li> <li>Discuss amongst ER, ET, and Contractor on the potential remedial actions;</li> <li>Review Contractor's remedial actions whenever necessary to assure their effectiveness and advise the ER accordingly;</li> <li>Supervise the implementation of remedial measures.</li> </ol>	<ol> <li>Confirm receipt of notification of exceedance in writing;</li> <li>In consultation with the ET and IEC, agree with the Contractor on the remedial measures to be implemented;</li> <li>Supervise the implementation of remedial measures; and</li> <li>If exceedance continues, consider what portion of the work is responsible and instruct the Contractor to stop that portion of work until the exceedance is abated.</li> </ol>	<ol> <li>Identify source(s) and investigate the causes of exceedance;</li> <li>Take immediate action to avoid further exceedance;</li> <li>Submit proposals for remedial measures to the ER with a copy to the IEC and ET within three working days of notification;</li> <li>Implement the agreed proposals;</li> <li>Revise and resubmit proposals if problem still not under control; and</li> <li>Stop the relevant portion of works as determined by the ER until the exceedance is abated.</li> </ol>



#### **Event and Action Plan for Water Quality**

EVENT		ACTI	ON	
	ET	IEC	ER	CONTRACTOR
ACTION LEVEL				
Action level being exceeded by one sampling day	<ol> <li>Repeat in situ measurement to confirm findings;</li> <li>Identify reasons for noncompliance and source(s) of impact;</li> <li>Inform IEC and Contractor;</li> <li>Check monitoring data, all plant, equipment and Contractor's working methods;</li> <li>Discuss mitigation measures with IEC, ER and Contractor;</li> <li>Repeat measurement on next day of exceedance.</li> </ol>	Discuss with ET, ER and Contractor on the mitigation measures;     Review proposals on mitigation measures submitted by Contractor and advise the ER accordingly;     Assess the effectiveness of the implemented mitigation measures.	Discuss with ET, IEC and Contractor on the proposed mitigation measures;     Make agreement on the mitigation measures to be implemented.     Supervise the implementation of remedial measures.	Inform the ER and confirm notification of the noncompliance in writing;     Rectify unacceptable practice;     Check all plant and equipment;     Consider changes of working methods;     Discuss with ET, ER and IEC and propose mitigation measures to IEC and ER;     Implement the agreed mitigation measures.
Action level being exceeded by more than one consecutive sampling days	<ol> <li>Repeat in situ measurement to confirm findings;</li> <li>Identify reasons for noncompliance and source(s) of impact;</li> <li>Inform IEC and Contractor;</li> <li>Check monitoring data, all plant, equipment and Contractor's working methods;</li> <li>Discuss mitigation measures with IEC, ER and Contractor;</li> <li>Ensure mitigation measures are implemented;</li> <li>Prepare to increase the monitoring frequency to daily;</li> <li>Repeat measurement on next day of exceedance.</li> </ol>	Discuss with ET, ER and Contractor on the mitigation measures;     Review proposals on mitigation measures submitted by Contractor and advise the ER accordingly;     Assess the effectiveness of the implemented mitigation measures.	Discuss with ET, IEC and Contractor on the proposed mitigation measures;     Make agreement on the mitigation measures to be implemented;     Supervise the implementation of remedial measures.	<ol> <li>Inform the ER and confirm notification of the noncompliance in writing;</li> <li>Rectify unacceptable practice;</li> <li>Check all plant and equipment;</li> <li>Consider changes of working methods;</li> <li>Discuss with ET, ER and IEC and propose mitigation measures to IEC and ER within three working days;</li> <li>Implement the agreed mitigation measures.</li> </ol>



#### **Event and Action Plan for Water Quality (cont'd)**

EVENT		ACTI	ON	
	ET	IEC	ER	CONTRACTOR
LIMIT LEVEL				
Limit level being exceeded by one sampling day	<ol> <li>Repeat in situ measurement to confirm findings;</li> <li>Identify reasons for noncompliance and source(s) of impact;</li> <li>Inform IEC Contractor and EPD;</li> <li>Check monitoring data, all plant, equipment and Contractor's working methods;</li> <li>Discuss mitigation measures with IEC, ER and Contractor;</li> <li>Ensure mitigation measures are implemented;</li> <li>Increase the monitoring frequency to daily until no exceedance of Limit level.</li> </ol>	Discuss with ET, ER and Contractor on the mitigation measures;     Review proposals on mitigation measures submitted by Contractor and advise the ER accordingly;     Assess the effectiveness of the implemented mitigation measures.	Discuss with IEC, ET and Contractor on the proposed mitigation measures;     Request Contractor to critically review the working methods;     Make agreement on the mitigation measures to be implemented;     Supervise the implementation of remedial measures.	Inform the ER and confirm notification of the noncompliance in writing;     Rectify unacceptable practice;     Check all plant and equipment;     Consider changes of working methods;     Discuss with ET, IEC and ER and propose mitigation measures to IEC and ER within three working days;     Implement the agreed mitigation measures.
Limit level being exceeded by more than one consecutive sampling days	<ol> <li>Repeat in situ measurement to confirm findings;</li> <li>Identify reasons for noncompliance and source(s) of impact;</li> <li>Inform IEC Contractor and EPD;</li> <li>Check monitoring data, all plant, equipment and Contractor's working methods;</li> <li>Discuss mitigation measures with IEC, ER and Contractor;</li> <li>Ensure mitigation measures are implemented;</li> <li>Increase the monitoring frequency to daily until no exceedance of Limit level for two consecutive days.</li> </ol>	Discuss with ET, ER and Contractor on the mitigation measures;     Review proposals on mitigation measures submitted by Contractor and advise the ER accordingly;     Assess the effectiveness of the implemented mitigation measures.	Discuss with IEC, ET and Contractor on the proposed mitigation measures;     Request Contractor to critically review the working methods;     Make agreement on the mitigation measures to be implemented;     Supervise the implementation of remedial measures;     Consider and instruct, if necessary, the Contractor to slow down or to stop all or part of the construction activities until no exceedance of Limit level.	Inform the ER and confirm notification of the noncompliance in writing;     Rectify unacceptable practice;     Check all plant and equipment;     Consider changes of working methods;     Discuss with ET, IEC and ER and propose mitigation measures to IEC and ER within three working days;     Implement the agreed mitigation measures;     As directed by the ER, to slow down or to stop all or part of the construction activities.



#### **Event and Action Plan for Landscape and Visual**

EVENT		ACT	TON	
	ET	IEC	ER	CONTRACTOR
LIMIT LEVEL				
Nonconformity on one occasion	Identify source(s);     Inform the Contractor, IEC and ER;     Discuss remedial actions with IEC, ER and Contractor;     Monitor remedial actions until rectification has been completed.	Check inspection report;     Check contractor's working method;     Discuss with ET, ER and Contractor on possible remedial measures;     Advise ER on effectiveness of proposed remedial measures;     Check implementation of remedial measures	Confirm receipt of notification of non-conformity in writing     Review and agree on the remedial measures proposed by the Contractor;     Supervise implementation of remedial	Identify source and investigate the non- conformity     Implement remedial measures     Amend working methods agreed with ER as appropriate     Rectify damage and undertake any necessary replacement
Repeated Nonconformity	Identify source(s)     Inform the Contractor, IEC and ER;     Discuss inspection frequency     Discuss remedial actions with IEC, ER and Contractor     Monitor remedial actions until rectification has been completed;     If non- conformity stops, cease additional monitoring	Check inspection report     Check Contractor's working method     Discuss with ET, ER and Contractor on possible remedial measures     Advise ER on effectiveness of proposed remedial measures     Supervise implementation of remedial measures	Notify the Contractor     In consultation with the ET and IEC, agree with the Contractor on the remedial measures to be implemented     Supervise implementation of remedial measures	Identify source and investigate the non- conformity     Implement remedial measures     Amend working methods agreed with ER as appropriate     Rectify damage and undertake any necessary replacement. Stop relevant portion of works as determined by ER until the non- conformity is abated.




### Appendix 6.2

Summary for Notification of Exceedance

#### Lam Environmental Services Limited

Б.	In .	I	In	I		li	Educin anti-
Ref no.	Date	Location					Follow-up action
X_21RIW2_086	8-Sep-21	F	Turbidity (NTU)	22.9	24.4	32.7	
			рН	6.8	6.6-8.4	6.5-8.5	
			SS (mg/L)	23.5	17.0	23.8	Investigation of the exceedance is still in progress and will be reported in next EM&A report.
			DO(mg/l)	8.7	5.8	5.5	
X_21RIW2_087	17-Sep-21	F	Turbidity (NTU)	64.2	24.4	32.7	
			рН	8.3	6.6-8.4	6.5-8.5	
			SS (mg/L)	39.7	17.0	23.8	Investigation of the exceedance is still in progress and will be reported in next EM&A report.
			DO(mg/l)	8.7	5.8	5.5	
X_21RIW2_088	20-Sep-21	F	Turbidity (NTU)	30.9	24.4	32.7	
			pН	8.4	6.6-8.4	6.5-8.5	
			SS (mg/L)	31.6	17.0	23.8	Investigation of the exceedance is still in progress and will be reported in next EM&A report.
			DO(mg/l)	8.8	5.8	5.5	
X_21RIW2_089	23-Sep-21	F	Turbidity (NTU)	297.1	24.4	32.7	
			рН	8.4	6.6-8.4	6.5-8.5	
			SS (mg/L)	233.0	17.0	23.8	Investigation of the exceedance is still in progress and will be reported in next EM&A report.
			DO(mg/l)	6.4	5.8	5.5	



Appendix 8.1

Complaint Log



## Environmental Complaints Log

Complaint Log No.	Date of Complaint	Received From and Received By	Location of Complainant	Nature of Complaint	Outcome	Status
					The investigation report from contractor has revealed that the gaps between sand bags at site boundary would be the potential source of muddy water leakage.	
					Remedial action taken according to the investigation report conducted by Contractor:	
					The sand bags were replaced by cement sand mortar which filled the gaps between water-filled barriers along the site boundary to block the leakage point.	
		2 September 2019 Water B near the of Fei N			Additional sedimentation tank has been added to increase buffer for further treatment by the wastewater treatment facility.	Closed
20190902	2 September		A portion of Clear Water Bay Road, near the junction	The complainant reported that muddy water was improperly overflown from the construction site under Contract NE/2017/03 at Clear Water	Concrete ramp was provided at the site entrance to mitigate against potential surface runoff related impact.	
20100002	2019		of Fei Ngo Shan Road	Bay Road and eventually to the downstream public storm water drainage system on 02 September 2019	Specific training for the subcontractor and front- line staff has been provided to enhance their knowledge on the requirements of discharge license.	
					ET recorded WQM exceedance on SS on 06 Sept 2019 and 09 Sept 2019, effectiveness of remedial measures under rainy days requires close monitoring. Regular joint site inspections on 06 &19 September 2019 had observed that wastewater treatment facilities required further improvement particularly in rainy days.	
					ET and IEC recommended contractor to provide proper protection to the nearby gullies like membrane or sandbags.	
					ET reminded Contractor/RSS to inform ET and IEC upon the receipt of environmental complaint to allow timely investigation.	

Complaint Log No.	Date of Complaint	Received From and Received By	Location of Complainant	Nature of Complaint	Outcome	Status
20200315	15 March 2020	Resident of Hong Wah Court	Slope at Lin Tak Road, Opposite to Hong Wah Court	The complainant, resident of Hong Wah Court, reported to CEDD by email dated on 15 March 2020 that the resident at Hong Wah Court was affected by the noise nuisance from the construction site under Contract NE/2017/03 at Lin Tak Road since the construction activities started for approximately one year especially for the period under the attack of coronavirus-19 recently.	Remedial action taken according to the observations by ET:  1. Noise barriers have been setup along the haul road and working area as much as possible.  2. The head of the drillers and breakers has been wrapped with noise absorption materials during operation.  3. The contractor has made different combination of group of plants to avoid multiple noisy works operating at the same time.  4. Moveable noise barrier was observed in place for breaking works.	Closed
20200403	3 April 2020	Resident of Hong Wah Court	Slope at Lin Tak Road, Opposite to Hong Wah Court	The complainant, a resident of Hong Wah Court, reported to AECOM through the hotline dated on 3 April 2020 that the resident at Hong Wah Court was affected by the noise nuisance from the construction site under Contract NE/2017/03 at Lin Tak Road. She claimed that the slope cutting works have been carried out from 8:00 to 18:00, which was very annoying and made her anxious especially under the situation that the government called citizen to stay at home avoiding the infection of coronavirus-19.  The complaint regarding the construction noise at Lin Tak Road referred by AECOM was received by ET on 7 April 2020.  According to the information provided by the contractor, and also reported in EM&A monthly report, that slope works using drill and split method were conducted under contract NE/2017/03 at RIW3 of Lin Tak Road starting from August 2019. Based on the observation of recent monitorings, slope cutting with breaker and driller were the major sources of the construction noise.	Remedial action taken according to the observations by ET:  1. Noise barriers have been setup along the haul road and working area, and only partially covered the works area and plants due to limited site conditions.  2. The head of the drillers and breakers had been wrapped with noise absorption materials during operation.	Closed



Complaint Log No.	Date of Complaint	Received From and Received By	Location of Complainant	Nature of Complaint	Outcome	Status
20200420	20 April 2020	Resident of Hong Wah Court	Slope at Lin Tak Road, Opposite to Hong Wah Court	The complainant, a resident of Hong Wah Court, reported to AECOM through the hotline dated on 20 April 2020 that the noise level generated from the construction site at the slope of Lin Tak Road reached 80-90 dB consecutively from 8:00 to 18:30 and affecting their health. Moreover, the district councilor has reflected the complaint from resident of Hong Wah Court and query about the implementation of the noise barrier.	Remedial action taken according to the observations by ET:  1. Sequencing of works to avoid the operation of breaker and driller at the same time  2. No remedial action was taken by contractor on improving the setting up of noise barriers for the covering of working area and the plant.  3. No remedial action was taken by contractor on deploying movable noise barrier at drilling works or wrapping noise reductive materials at the head of the driller.	Closed
0200518	18 May 2020	Public	New Clear Water Bay Road from the construction site at the slope under Shun Lee Disciplined Services Quarters	The complainant reported through the 1823 electronic form dated on 18 May 2020 that silty water was discharged to public road, New Clear Water Bay Road, from the construction site at the slope under Shun Lee Disciplined Services Quarters.  The complaint concerned on the silty runoff at New Clear Water Bay Road was referred by AECOM to ET on 21 May 2020.  According to the information provided by the contractor, silty runoff to public road was due to the damaged pipe at the top of the slope Shun Lee Disciplined Services Quarters, water leaked from the pipe flew along the exposed down slope and became silty.	Remedial action taken according to the observations by ET:  1. Placing sand bags at the perimeter of the site and the site exit as bunds.  2. Repairing the damaged pipe to stop the water leakage.	Closed
20200525	25 May 2020	Public	New Clear Water Bay Road from the construction site at the slope under Shun Lee Disciplined Services Quarters	The complainant reported through the 1823 electronic form dated on 25 May 2020 that silty water was discharged to public road, New Clear Water Bay Road from the construction site at the slope under Shun Lee Disciplined Services Quarters.  The complaint concerned on the silty runoff at New Clear Water Bay Road was referred by AECOM to ET on 3 June 2020 respectively.  According to the observation and inspection,	Remedial action taken according to the observations by ET:  1. Placing sand bags at the site boundary and the site exit as bunds.  2. Deployed one more set of sedimentation tank and wastewater treatment facilities.  3. Diversion of part of the runoff from the top of the slope to avoid flowing through soil surface.	Closed

Complaint Log No.	Date of Complaint	Received From and Received By	Location of Complainant	Nature of Complaint	Outcome	Status
				the silty runoff should be caused by the large volume of water flow through the soil surface of the construction site after heavy rainfall.		
202007007	7 July 2020	Resident of Hong Wah Court	Slope at Lin Tak Road, Opposite to Hong Wah Court	The complainant, District Councilor, reported to AECOM through the hotline dated on 7 July 2020 that the resident complaint the construction noise generated from the construction site at the slope of Lin Tak Road was annoying and no mitigation measures for the construction noise was implemented.  The complaints regarding the construction noise at Lin Tak Road referred by AECOM was received by ET on 7 July 2020 respectively.  According to the information provided by the contractor, and also reported in EM&A monthly report, that slope works using drill and split method were conducted under contract NE/2017/03 at RIW3 of Lin Tak Road starting from August 2019. Based on the observation of recent monitoring, slope cutting with breaker and driller were the major sources of the construction noise.	Remedial action taken according to the observations by ET:  1. Setting up of noise barriers for the covering of working area and the plant was observed since 15 June 2020.  2. Quieter breaker, claimed by the contractor, was observed installed.  3. The plant and working area were covered by noise barrier most of the time during the monitoring and inspections.	Closed
20200718	18 July 2020	Public	Slope at Lin Tak Road, Opposite to Hong Wah Court	The complainant, District Councilor, reported to AECOM through the hotline dated on 18 July 2020 that no water spraying was carried out by contractor during dusty construction works at the slope of Lin Tak Road and fugitive dust was observed and cause dust impact to the complainant's property.  The complaints regarding the construction noise at Lin Tak Road referred by AECOM was received by ET on 20 July 2020 respectively.  According to the information provided by the contractor, and also reported in EM&A monthly report, that slope works using drill and split method were conducted under contract NE/2017/03 at RIW3 of Lin Tak Road	Remedial action taken according to the observations by ET:  1. Facilities for water spraying was observed being setup at the slope of Lin Tak Road.	Closed



Complaint Log No.	Date of Complaint	Received From and Received By	Location of Complainant	Nature of Complaint	Outcome	Status
				starting from August 2019. Based on the observation of recent monitoring, slope cutting with breaker and driller were the major sources of dust emissions.		
20200718	18 July 2020	Public	Slope at Lin Tak Road, Opposite to Hong Wah Court	The complainant, District Councilor, reported to AECOM through the hotline dated on 18 July 2020 that the resident of block C complained the construction noise generated from the construction site at the slope of Lin Tak Road was causing noise nuisance.  The complaint regarding the construction noise at Lin Tak Road referred by AECOM was received by ET on 20 July 2020.  According to the information provided by the contractor, and also reported in EM&A monthly report, that slope works using drill and split method were conducted under contract NE/2017/03 at RIW3 of Lin Tak Road starting from August 2019. Based on the observation of recent monitoring, slope cutting with breaker and driller were the major sources of the construction noise.	Remedial action taken according to the observations by ET:  1. Setting up of noise barriers for the covering of working area and the plant was observed since 15 June 2020.  2. Quieter breaker, claimed by the contractor, was observed installed.  3. The plant and working area were covered by noise barrier in most of the time during noise monitoring and site inspections.  4. Sequencing of works was observed that the driller and breaker were operated alternatively to avoid concurrent noisy works.	Closed
20200724	24 July 2020	Public	New Clear Water Bay Road near Sienna Garden	The complainant, resident of Sienna Garden, reported to AECOM through the hotline dated on 24 July 2020 that the noise generated from the air compressor at the construction site of New Clear Wter Bay Road Road was annoying.  The complaints regarding the construction noise at New Clear Water Bay Road referred by AECOM was received by ET on 27 July 2020 respectively.  According to the observation on-site and information provided by the contractor, piling work was conducting near Sienna Garden at New Clear Water Bay Road.	Remedial action taken according to the observation during inspection conducted by ET:  1. Setting up of noise barriers for screening up the air compressor was observed since 30 July 2020.	Closed

Complaint Log No.	Date of Complaint	Received From and Received By	Location of Complainant	Nature of Complaint	Outcome	Status
20200729	29 July 2020	Public	Slope at Lin Tak Road, Opposite to Hong Wah Court	The complainant, Resident of Hong Wah Court, reported to AECOM through the hotline dated on 29 July 2020 that the construction noise generated from the construction site at the slope of Lin Tak Road was causing noise nuisance to upper level of the building and the phone call of the complainant was influenced.  The complaint regarding the construction noise at Lin Tak Road referred by AECOM was received by ET on 30 July 2020.  According to the information provided by the contractor, and also reported in EM&A monthly report, that slope works using drill and split method were conducted under contract NE/2017/03 at RIW3 of Lin Tak Road starting from August 2019. Based on the observation of recent monitoring, slope cutting with breaker and driller were the major sources of the construction noise.	Remedial action taken according to the observations by ET:  1. Setting up of noise barriers for the covering of working area and the plant was observed since 15 June 2020.  2. Quieter breaker, claimed by the contractor, was observed installed.  3. The plant and working area were covered by noise barrier in most of the time during noise monitoring and site inspections.  4. Sequencing of works was observed that the driller and breaker were operated alternatively to avoid concurrent noisy works.	Closed
20200825	25 August 2020	Public	New Clear Water Bay Road near Choi Wan Estate	The complainant reported to 1823 online dated on 25 August 2020 that the construction noise generated from the construction site at New Clear Water Bay Road adjacent to Choi Wan Estate was causing noise nuisance to complainant's apartment. Construction activities starting from 8:30 to dusk and even on Sunday. The construction activities have been conducted for a year especially for drilling works. The complainant has measured the construction noise with mobile app and obtained 64dB in average for one driller. The complainant said the condition was worse when two to three drillers operated at the same time. The complainant asked the completion date of the construction works and whether the construction noise would affect the health of people as the complainant was	Remedial action taken according to the observations by ET:  No further mitigation measure for construction noise was implemented at the moment as no drilling works were observed recently.	Closed

Complaint Log No.	Date of Complaint	Received From and Received By	Location of Complainant	Nature of Complaint	Outcome	Status
				seriously influenced by the noise and causing insomnia.  The complaint regarding the construction noise at New Clear Water Bay Road referred by CEDD and AECOM was received by ET on 30 August 2020.  According to the information provided by the contractor, and also reported in EM&A monthly report, that ELS to RW pile cap and construct RW footing were the major construction works conducted under contract NE/2017/03 at the photo record provided by the complaint at RIW1 near New Clear Water Bay Road adjacent to Choi Wan Estate starting from June 2020 to August 2020. Based on the observation of recent monitoring, excavation, grouting, welding and loading and unloading of materials were the major sources of the construction noise. Predrilling works have been conducted at the section near New Clear Water Bay Road adjacent to the Shun Lee Disciplined Services Quarters which is distance from the area that the complainant mentioned.		
20200831	31 August 2020	Public	Slope at Lin Tak Road, Opposite to Hong Wah Court	The complainant, Resident of Hong Wah Court, reported to AECOM through the hotline dated on 31 August 2020 that the construction noise generated from the construction site at the slope of Lin Tak Road was causing noise nuisance and also causing air quality impact.  The complaint regarding the construction noise at Lin Tak Road referred by AECOM was received by ET on 2 September 2020.  According to the information provided by the contractor, and also reported in EM&A monthly report, that slope works using drill	Remedial action taken according to the observations by ET:  1. Setting up of noise barriers for the covering of working area and the plant was observed since 15 June 2020.  2. Quieter breaker, claimed by the contractor, was observed installed.  3. The plant and working area were covered by noise barrier in most of the time during noise monitoring and site inspections.  4. Sequencing of works was observed that the driller and breaker were operated alternatively	Closed



Complaint Log No.	Date of Complaint	Received From and Received By	Location of Complainant	Nature of Complaint	Outcome	Status
				and split method were conducted under contract NE/2017/03 at RIW3 of Lin Tak Road starting from August 2019. Based on the observation of recent monitoring, slope cutting with breaker and driller were the major sources of the construction noise. Besides, breaking, drilling and loading and unloading of dusty materials were the major sources spreading dust.	to avoid concurrent noisy works.  5. Water spraying for breaking works was observed.	
20200925_1	25 Sep 2020	Public	Slope at Lin Tak Road, opposite to Hong Wah Court	The complainant, district councillor, reported to AECOM through the hotline dated on 25 and 26 September 2020 that the residents from Block B and C have complaint the construction noise generated from the construction site at the slope of Lin Tak Road was causing noise nuisance and queried about the standard level of construction level and the limit level set for the project. The measurement from the resident reached 107dB.  The complaint regarding the construction noise at Lin Tak Road referred by AECOM was received by ET on 28 September 2020.  According to the information provided by the contractor, and also reported in EM&A monthly report, that slope works using drill and split method were conducted under contract NE/2017/03 at RIW3 of Lin Tak Road starting from August 2019. Based on the observation of recent monitoring, breaking works and drilling works were the major sources of the construction noise.	Remedial action taken according to the observations by ET:  1. The condition of noise barriers was improved on 30 September 2020 and extended the coverage on 8 October 2020.  2. Quieter breaker, claimed by the contractor, was observed installed.  3. The plant and working area were covered by noise barrier in most of the time during noise monitoring and site inspections.	Closed
20200925_2	25 Sep 2020	EPD	Slope at Lin Tak Road, opposite to Hong Wah Court	The complainant reported to EPD dated on 25 September 2020 that the contractor did not comply with the commitment of using silent equipment and the noise barriers were not placed properly. The complainant complaint about the equipment generated noise reaching 60dB to 80dB, which has exceeded the limit stated in EIAO. The complainant was	Remedial action taken according to the observations by ET:  1. The condition of noise barriers was improved on 30 September 2020 and extended the coverage on 8 October 2020.  2. Quieter breaker, claimed by the contractor, was observed installed.	Closed



Complaint Log No.	Date of Complaint	Received From and Received By	Location of Complainant	Nature of Complaint	Outcome	Status
				also unsatisfied with the improper use of noise barriers, for example, the plant was not covered by noise barrier and the noise barriers were not relocated according to the change in working area.  The complaint regarding the construction noise at Lin Tak Road referred by EPD was received by ET on 28 September 2020.  According to the information provided by the contractor, and also reported in EM&A monthly report, that slope works using drill and split method were conducted under contract NE/2017/03 at RIW3 of Lin Tak Road starting from August 2019. Based on the observation of recent monitoring, breaking works and drilling works were the major sources of the construction noise.	The plant and working area were covered by noise barrier in most of the time during noise monitoring and site inspections.	
20200926	26 Sep 2020	EPD	Slope at Lin Tak Road, opposite to Hong Wah Court	The complainant reported to EPD dated on 26 September 2020 that the contractor did not comply with the commitment of paying extra effort in noise blocking and delay the starting time to 10:00 and end at 17:00. The construction noise generated reaching 80dB consecutively from 10:00 to 18:30.  The complaint regarding the construction noise at Lin Tak Road referred by EPD was received by ET on 28 September 2020.  According to the information provided by the contractor, and also reported in EM&A monthly report, that slope works using drill and split method were conducted under contract NE/2017/03 at RIW3 of Lin Tak Road starting from August 2019. Based on the observation of recent monitoring, breaking works and drilling works were the major sources of the construction noise.	Remedial action taken according to the observations by ET:  1. The condition of noise barriers was improved on 30 September 2020 and extended the coverage on 8 October 2020.  2. Quieter breaker, claimed by the contractor, was observed installed.  3. The plant and working area were covered by noise barrier in most of the time during noise monitoring and site inspections.	Closed
20200927_1	27 Sep 2020	EPD	Slope at Lin Tak Road, opposite to Hong Wah Court	The complainant reported to EPD dated on 27 September 2020 that the contractor did not comply with the commitment of paying extra	Remedial action taken according to the observations by ET:  1. The condition of noise barriers was improved	Closed



Complaint Log No.	Date of Complaint	Received From and Received By	Location of Complainant	Nature of Complaint	Outcome	Status
				effort in noise blocking and delay the starting time to 10:00 and end at 17:00.  The complaint regarding the construction noise at Lin Tak Road referred by EPD was received by ET on 28 September 2020.  According to the information provided by the contractor, and also reported in EM&A monthly report, that slope works using drill and split method were conducted under contract NE/2017/03 at RIW3 of Lin Tak Road starting from August 2019. Based on the observation of recent monitoring, breaking works and drilling works were the major sources of the construction noise.	on 30 September 2020 and extended the coverage on 8 October 2020.  2. Quieter breaker, claimed by the contractor, was observed installed.  3. The plant and working area were covered by noise barrier in most of the time during noise monitoring and site inspections.	
20200927_2	27 Sep 2020	EPD	Slope at Lin Tak Road, opposite to Hong Wah Court	The complainant reported to EPD dated on 26 September 2020 that the contractor did not comply with the commitment of paying extra effort in noise blocking and delay the starting time to 10:00 and end at 17:00. The construction noise generated reaching 80dB consecutively from 10:00 to 18:30.  The complaint regarding the construction noise at Lin Tak Road referred by EPD was received by ET on 28 September 2020.  According to the information provided by the contractor, and also reported in EM&A monthly report, that slope works using drill and split method were conducted under contract NE/2017/03 at RIW3 of Lin Tak Road starting from August 2019. Based on the observation of recent monitoring, breaking works and drilling works were the major sources of the construction noise.	Remedial action taken according to the observations by ET:  1. The condition of noise barriers was improved on 30 September 2020 and extended the coverage on 8 October 2020.  2. Quieter breaker, claimed by the contractor, was observed installed.  3. The plant and working area were covered by noise barrier in most of the time during noise monitoring and site inspections.	Closed
20200928	28 Sep 2020	EPD	Slope at Lin Tak Road, opposite to Hong Wah Court	The complainant reported to EPD dated on 28 September 2020 that the construction noise level was within 50dB to 60dB and was acceptable from May 2020 to 21 September 2020. Starting from 21 September 2020, slope works have moved towards the estate to	Remedial action taken according to the observations by ET:  1. The condition of noise barriers was improved on 30 September 2020 and extended the coverage on 8 October 2020.  2. Quieter breaker, claimed by the contractor,	Closed

Complaint Log No.	Date of Complaint	Received From and Received By	Location of Complainant	Nature of Complaint	Outcome	Status
				under 50m in distance. Moreover, the noise barriers were not erected properly by the workers and the construction noise level reached 80dB to 100dB. The restriction due to level difference of the construction site was understood by the considerate area was at relatively flat ground and should have enough space for setting up noise barrier. The contractor should follow the EIAO to minimize the construction noise and comply with the commitment of using quieter method or exploring other methods, hence, the residents do not have to suffer the high construction noise environment, The contractor may consider using quieter breaker and better materials for reducing the construction noise. The complaint regarding the construction noise at Lin Tak Road referred by EPD was received by ET on 28 September 2020.  According to the information provided by the contractor, and also reported in EM&A monthly report, that slope works using drill and split method were conducted under contract NE/2017/03 at RIW3 of Lin Tak Road starting from August 2019. Based on the	was observed installed.  3. The plant and working area were covered by noise barrier in most of the time during noise monitoring and site inspections.	
				observation of recent monitoring, breaking works and drilling works were the major sources of the construction noise.  The complainant, general public, reported to	Remedial action taken according to the observations	
20201105	5 Nov 2020	EPD	Slope at Lin Tak Road, Opposite to Hong Wah Court	EPD dated on 5 November 2020 that noise nuisance was generated from the construction site of Chun Wo.  The complaint regarding the construction noise at Lin Tak Road referred by AECOM was received by ET on 10 November 2020.  According to the information provided by the contractor, and also reported in EM&A monthly report, that slope works using drill and split method were conducted under contract NE/2017/03 at RIW3 of Lin Tak Road	<ol> <li>by ET:         <ol> <li>The plant and working area were covered by noise barrier in most of the time during noise monitoring and site inspections.</li> <li>Noise absorption material was observed installed at the upper level.</li> </ol> </li> <li>Additional noise barrier was observed installed at lower level on 9 November 2020.</li> <li>Sequencing of noisy works to be not operating at the same time for most of the time during</li> </ol>	Closed



Complaint Log No.	Date of Complaint	Received From and Received By	Location of Complainant	Nature of Complaint	Outcome	Status
				starting from August 2019. Based on the observation of recent monitoring, breaking works and drilling works were the major sources of the construction noise.	inspection.  5. Grouping of PME and scheduled working time have been set by the contractor shown on site.	
20201106	6 Nov 2020	EPD	Slope at Lin Tak Road, Opposite to Hong Wah Court	The complainant, general public, reported to EPD dated on 6 November 2020 that the incident of construction noise from Lin Tak Road have happened for more than two months. The residents at Hong Wah Court have complaint to the contractor, consultant and CEDD as well as the distrct councilor but no improvement was observed and the noise generated were very disturbing.  The complaint regarding the construction noise at Lin Tak Road referred by AECOM was received by ET on 10 November 2020.  According to the information provided by the contractor, and also reported in EM&A monthly report, that slope works using drill and split method were conducted under contract NE/2017/03 at RIW3 of Lin Tak Road starting from August 2019. Based on the observation of recent monitoring, breaking works and drilling works were the major sources of the construction noise.	Remedial action taken according to the observations by ET:  1. The plant and working area were covered by noise barrier in most of the time during noise monitoring and site inspections.  2. Noise absorption material was observed installed at the upper level since 20 October 2020.  3. Additional noise barrier was observed installed at lower level on 9 November 2020.  4. Sequencing of noisy works to be not operating at the same time for most of the time during inspection.  5. Grouping of PME and scheduled working time have been set by the contractor shown on site.	Closed
20201109	9 Nov 2020	EPD	Slope at Lin Tak Road, Opposite to Hong Wah Court	The complainant, general public, reported to EPD dated on 9 November 2020 that the use of quiet equipment and the noise barriers were not installed properly. The noise generated by the plants using on site have reached 60dB to 80dB and exceeded the limit stated in EIAO. The improper installation of noise barriers was the most unsatisfactory for the resident that the plant always worked beyond the coverage of noise barriers and the noise barriers were not setup according to the working progress.  The complaint regarding the construction noise at Lin Tak Road referred by EPD was	<ol> <li>Remedial action taken according to the observations by ET:         <ol> <li>The plant and working area were covered by noise barrier in most of the time during noise monitoring and site inspections.</li> <li>Noise absorption material was observed installed at the upper level since 20 October 2020.</li> <li>Additional noise barrier was observed installed at lower level on 9 November 2020.</li> </ol> </li> <li>Sequencing of noisy works to be not operating at the same time for most of the time during inspection.</li> </ol>	Closed



Complaint Log No.	Date of Complaint	Received From and Received By	Location of Complainant	Nature of Complaint	Outcome	Status
				received by ET on 9 November 2020.  According to the information provided by the contractor, and also reported in EM&A monthly report, that slope works using drill and split method were conducted under contract NE/2017/03 at RIW3 of Lin Tak Road starting from August 2019. Based on the observation of recent monitoring, breaking works and drilling works were the major sources of the construction noise.	Grouping of PME and scheduled working time have been set by the contractor shown on site.	
20201111	11 Nov 2020	EPD	Tseung Kwan O Road near Tseung Kwan O Tunnel	The complainant reported to EPD that effluent discharge was observed from the construction site of CEDD near the Tseung Kwan O Tunnel dated on 11 November 2020. The incident has been observed for 6 months.  The complaint concerned on the effluent discharge at Tseung Kwan O Road was referred by EPD to ET on 16 November 2020. According to the observation and inspection, the incident was caused by the overflow of runoff due to the blockage of gully and no connection of temporary drainage system was observed between the site and the gully at Tseung Kwan O Road and no discharge was observed from the site to the nearby gully.	Remedial action taken according to the observations by ET:  1. No remedial action is needed	Closed
20210123	23 Jan 2021	EPD	Slope at Lin Tak Road, Opposite to Hong Wah Court	The complainant, general public, reported to EPD dated on 23 January 2021 that the construction noise was serious and the work period was predicted to be end in 2023 was considered to be long. The complainant has also mentioned the noise barrier was observed but not efficient in noise reduction. The complainant request the contractor to wrap the driller head during drilling works; cover the drilling area entirely by noise barrier till the line of sight of all levels could be blocked; setting up noise monitoring station at different floors at Hong Wah Court; increase number of inspection; setting up limit in length	Remedial action taken according to the observations by ET:  1. The plant and working area were covered by noise barrier in most of the time during noise monitoring and site inspections.  2. Noise absorption material was observed installed at the upper level since 20 October 2020.  3. Additional noise barrier was observed installed at lower level on 9 November 2020.  4. Cantilever was observed at middle level since 12 January 2021.  5. Sequencing of noisy works to be not operating	Closed

Lam Environmental Services Lin
--------------------------------

Complaint Log No.	Date of Complaint	Received From and Received By	Location of Complainant	Nature of Complaint	Outcome	Status
				of noisy works in future.  The complaint regarding the construction noise at Lin Tak Road referred by EPD was received by ET on 11 February 2021.  According to the information provided by the contractor, and also reported in EM&A monthly report, that slope works using drill and split method were conducted under contract NE/2017/03 at RIW3 of Lin Tak Road starting from August 2019. Based on the observation of recent monitoring, drilling works were the major sources of the construction noise.	at the same time for most of the time during inspection.  6. Grouping of PME and scheduled working time have been set by the contractor shown on site.	
20210205	05 Feb 2021	Public	Slope at Lin Tak Road, Opposite to Hong Wah Court	The complainant, district councilor, reported to AECOM through project hotline dated on 05 February 2021 that the residents reflected the noise mitigation measures were not efficient, around 70% of time the driller worked outside the noise barriers coverage, making noise.  The complaint regarding the construction noise at Lin Tak Road referred by AECOM was received by ET on 05 February 2021.  According to the information provided by the contractor, and also reported in EM&A monthly report, that slope works using drill and split method were conducted under contract NE/2017/03 at RIW3 of Lin Tak Road starting from August 2019. Based on the observation of recent monitoring, drilling works were the major sources of the construction noise.	<ol> <li>Remedial action taken according to the observations by ET:         <ol> <li>The plant and working area were covered by noise barrier in most of the time during noise monitoring and site inspections.</li> <li>Noise absorption material was observed installed at the upper level since 20 October 2020.</li> <li>Additional noise barrier was observed installed at lower level on 9 November 2020.</li> </ol> </li> <li>Cantilever was observed at middle level since 12 January 2021.</li> <li>Sequencing of noisy works to be not operating at the same time for most of the time during inspection.</li> <li>Grouping of PME and scheduled working time have been set by the contractor shown on site.</li> </ol>	Closed



Complaint Log No.	Date of Complaint	Received From and Received By	Location of Complainant	Nature of Complaint	Outcome	Status
20210206	06 Feb 2021	Public	Slope at Lin Tak Road, Opposite to Hong Wah Court	The complainant, resident of Hong Wah Court, reported to AECOM through project hotline dated on 06 February 2021 that the residents reflected that one excavator was in operation from 08:20 and one driller was in operation later from 08:40 on 06 February 2021.  The complaint regarding the construction noise at Lin Tak Road referred by AECOM was received by ET on 01 March 2021.  According to the information provided by the contractor, and also reported in EM&A monthly report, that slope works using drill and split method were conducted under contract NE/2017/03 at RIW3 of Lin Tak Road starting from August 2019.	<ol> <li>Remedial action taken according to the observations by ET:         <ol> <li>The plant and working area were covered by noise barrier in most of the time during noise monitoring and site inspections.</li> <li>Noise absorption material was observed installed at the upper level since 20 October 2020.</li> <li>Additional noise barrier was observed installed at lower level on 9 November 2020.</li> </ol> </li> <li>Cantilever was observed at middle level since 12 January 2021.</li> <li>Sequencing of noisy works to be not operating at the same time for most of the time during inspection.</li> <li>Grouping of PME and scheduled working time have been set by the contractor shown on site.</li> </ol>	Closed
20210310	10 Mar 2021	Public	New Clear Water Bay Road near Choi Wan Estate	The complainant reported to 1823 online dated on 10 March 2021 that the construction noise generated from the construction site at New Clear Water Bay Road adjacent to Choi Wan Estate was causing noise nuisance to complainant's apartment.  The complaint regarding the construction noise at New Clear Water Bay Road near Choi Wan Estate referred by CEDD and AECOM was received by ET on 15 March 2021.  According to the information provided by the contractor, and also reported in EM&A monthly report, that earth works temporary soil nail, form working platform, reinforced concrete works and no-fine concrete construction were the major construction	Remedial action taken according to the observations by ET:  1. No further mitigation measure for construction noise was implemented at the moment.	Closed



Complaint Log No.	Date of Complaint	Received From and Received By	Location of Complainant	Nature of Complaint	Outcome	Status
				works conducted under contract NE/2017/03 in the past three months at RIW1 near New Clear Water Bay Road. Based on the observation of recent monitoring, excavation and loading and unloading of materials were the major sources of the construction noise.		
210427_1	27 Apr 2021	Public	Clear Water Bay Road, near Sienna Garden block 6	The complainant, resident of No.8 Fei Ha Road, reported to AECOM through the hotline dated on 27 April 2021 that the construction activities were commenced around 7:00 am, making big noise "boom boom" from the construction site under Contract NE/2017/03 at Clear Water Bay Road. Nearby residents were affected by the noise nuisance and the complainant asked Contractor to commence the construction activities after 9:00 am.  In addition, the complainant also reflected that the windows need to be closed all the time due to the fugitive dust from the construction works at RIW2. Contractor was required to review and enhance the dust mitigation measures.  The complaints regarding the construction noise and dust at Clear Water Bay Road referred by AECOM was received by ET on 27 April 2021.  According to the information provided by the contractor, and recent site inspections, that breaking, excavation, and mini-pile works were conducted under contract NE/2017/03 at RIW2 of Clear Water Bay Road. Based on the observation of recent monitoring, breaking and piling were the major noise source.	Remedial action taken according to the observations by ET:  1. Noise barriers have been setup for noise mitigation measure.  2. QPME was observed on site.  3. Work sequence at Clear Water Bay Road near residential estate was re-arranged, piling works will be commenced after 09:00am in order to minimize the nuisance to the residents and commencement time of other site activities will be remained unchanged.  4. Water spraying has been applied and cylindrical tarpaulin was used to enclose the piling area for dust suppression measures.	Closed
210427_2	27 Apr 2021	Public	Clear Water Bay Road, near Sienna Garden	The complainant, reported to AECOM through the hotline dated on 27 April 2021 that they were affected by the noise nuisance from the	Remedial action taken according to the observations by ET:  1. Noise barriers have been setup for noise	Closed



Complaint Log No.	Date of Complaint	Received From and Received By	Location of Complainant	Nature of Complaint	Outcome	Status
			block 6	construction site under Contract NE/2017/03 at Clear Water Bay Road in the early morning.  The complaints regarding the construction noise at Clear Water Bay Road referred by AECOM was received by ET on 27 April 2021.  According to the information provided by the contractor, and recent site inspections, that breaking, excavation, and mini-pile works were conducted under contract NE/2017/03 at RIW2 of Clear Water Bay Road. Based on the observation of recent monitoring, breaking and piling were the major noise source.	mitigation measure.  2. QPME was observed on site.  3. Work sequence at Clear Water Bay Road near residential estate was re-arranged, piling works will be commenced after 09:00am in order to minimize the nuisance to the residents and commencement time of other site activities will be remained unchanged.	
210508	08 & 10 May 2021	Public	Clear Water Bay Road, near Sienna Garden block 6	The complainant, resident of No. 8 Fei Ha Road, reported to AECOM through the hotline dated on 08 and 10 May 2021 that they were severely affected by the noise nuisance and fugitive dust from the construction site under Contract NE/2017/03 at Clear Water Bay Road.  The complaints regarding the construction noise and fugitive dust at Clear Water Bay Road referred by AECOM was received by ET on 12 May 2021.  According to the information provided by the contractor, and recent site inspections, that breaking, excavation, and mini-pile works were conducted under contract NE/2017/03 at RIW2 of Clear Water Bay Road. Based on the observation of recent monitoring, breaking and piling were the major noise source.	Remedial action taken according to the observations by ET:  1. Noise barriers have been setup for noise mitigation measure.  2. QPME was observed on site.  3. Work sequence at Clear Water Bay Road near residential estate was re-arranged, piling works will be commenced after 09:00am in order to minimize the nuisance to the residents and commencement time of other site activities will be remained unchanged.  4. Water spraying has been applied and cylindrical tarpaulin was used to enclose the piling area for dust suppression measures.	Closed
210614	14 June 2021	Public	Slope at Lin Tak Road, Opposite to Hong Wah Court	The complainant, general public, reported to EPD dated on 14 June 2021 that nearby residents were affected by the construction	Remedial action taken according to the observations by ET:	Closed



Complaint Log No.	Date of Complaint	Received From and Received By	Location of Complainant	Nature of Complaint	Out	come	Status
				noise generated from the driller in relation to the site area at Lin Tak Road in the early morning	1.	The plant and working area were covered by noise barrier in most of the time during noise monitoring and site inspections.	
				The complaint regarding the construction noise at Lin Tak Road referred by EPD was	2.	Noise absorption material was observed installed at the upper level since 20 October 2020.	
				received by ET on 24 June 2021.	3.	Additional noise barrier was observed installed at lower level on 9 November 2020.	
				According to the information provided by the contractor, and also reported in EM&A monthly report, that slope works using drill	4.	Sequencing of noisy works to be not operating at the same time for most of the time during inspection.	
				and split method were conducted under contract NE/2017/03 at RIW3 of Lin Tak Road starting from August 2019. Based on the observation of recent monitoring, drilling and breaking works were the major sources of the construction noise.	5.	Grouping of PME and scheduled working time have been set by the contractor shown on site.	
210831	31 August 2021	Public	Slope at Lin Tak Road, Opposite to Hong Wah Court	The complainant, general public, reported to EPD dated on 31 August 2021 that nearby residents were affected by the construction noise generated from the driller in relation to the site area at Lin Tak Road in the morning.  The complaint regarding the construction noise at Lin Tak Road referred by EPD was received by ET on 03 September 2021.		Pending construction activities information	Pending
210916	16 September 2021	Public	At New Clear Water Bay Road near Choi Wan Estate	The complainant reported to 1823 online dated on 16 September 2021 that the construction noise generated from the construction site at New Clear Water Bay Road adjacent to Choi Wan Estate was causing noise nuisance to complainant's apartment. Construction activities starting from 8:30 to dusk and even on Sunday. The construction activities have been conducted for a year especially for drilling works. The complainant has measured the construction noise with mobile app and obtained 64dB in		Pending construction activities information	Pending



Complaint Log No.	Date of Complaint	Received From and Received By	Location of Complainant	Nature of Complaint	Outcome	Status
				average for one driller. The complainant said the condition was worse when two to three drillers operated at the same time. The complainant asked the completion date of the construction works and whether the construction noise would affect the health of people as the complainant was seriously influenced by the noise and causing insomnia.		
				The complaint regarding the construction noise at Lin Tak Road referred by CEDD and AECOM was received by ET on 23 September 2021.		
210930	30 September 2021	Public	Slope at Lin Tak Road, Opposite to Hong Wah Court	The complainant, reported to AECOM through project hotline dated on 30 September 2021 that the residents reflected that the construction noise generated from the construction site at the slope of Lin Tak Road causing large noise nuisance from 8 am to 6 pm during working days.  The complaint regarding the construction noise at Lin Tak Road referred by AECOM was received by ET on 30 September 2021.  According to the information provided by the contractor, and also reported in EM&A monthly report, that slope works using drill and split method were conducted under contract NE/2017/03 at RIW3 of Lin Tak Road starting from August 2019.	<ol> <li>Remedial action taken according to the observations by ET:         <ol> <li>The plant and working area were covered by noise barrier in most of the time during noise monitoring and site inspections.</li> <li>Noise absorption material was observed installed at the upper level since 20 October 2020.</li> <li>Additional noise barrier was observed installed at lower level on 9 November 2020.</li> </ol> </li> <li>Cantilever was observed at middle level since 12 January 2021.</li> <li>Sequencing of noisy works to be not operating at the same time for most of the time during inspection.</li> <li>Grouping of PME and scheduled working time have been set by the contractor shown on site.</li> </ol>	Closed
211013	13 October 2021	Public	Slope at Lin Tak Road	The complainant reported through Project hotline that muddy runoff was observed from the construction site of CEDD near Lin Tak Road dated on 13 October 2021.  The complaint concerned on the muddy runoff at Lin Tak Road was referred by RSS to ET on 18 October 2021.	Pending construction activities information	Pending





Complaint Log No.	Date of Complaint	Received From and Received By	Location of Complainant	Nature of Complaint	Outcome	Status
				According to the observation and inspection, muddy runoff was caused by the adverse weather, Amber Rainstorm Warning Signal and Strong Wind Signal no.8 came into force on 13 October 2021. Heavy rainfall flowed down the slope and became muddy.		



### Appendix 9.1

**Construction Programme of Individual Contracts** 





vity ID	Activity Name	Duration	Start	Finish
·				
CON40670	Slope replacement works cycle 2 (slope 326)	18	22-Oct-21	11-Nov-21
CON40690	Slope replacement works cycle 3 (slope 326)	18	22-Oct-21	11-Nov-21
CON43530	Remove working platform & site clearance	18	08-Nov-21	27-Nov-21
CON40710	Slope replacement works cycle 4 (slope 326)	15	12-Nov-21	29-Nov-21
CON41950	T&C and Statutory Inspection _PC-E8	30	01-Dec-21	07-Jan-22
Works Under Section 7A		365	08-Jan-22	07-Jan-23
CON41970	Establishment Works for Landscape Softworks in Section 7 (Portion G)	365	08-Jan-22	07-Jan-23
<b>Pedestrian Connectivity F</b>	Facility System A (SYA)	192	16-Sep-21 A	14-May-22
Construction Works		192	16-Sep-21 A	14-May-22
CON50290D	(NCE157) Inclement weather (21/7/2021 to 20/8/2021) on SysA	11	16-Sep-21 A	25-Sep-21
CON50492	Temporary electrical change to permanent electrical	42	21-Sep-21	11-Nov-21
CON50290E	(NCE166) Inclement weather (21/8/2021 to 20/9/2021) on Sys A	4	27-Sep-21	30-Sep-21
CON50270	Erect bridge steel frame for SYA	48	02-Oct-21	27-Nov-21
CON50330	ABWF works (lift tower & starcase)	96	02-Oct-21	26-Jan-22
	,			
CON50390	Install window (phase 2)	90	02-Oct-21	19-Jan-22
CON50370	Install window (phase 1)	90	02-Oct-21	19-Jan-22
CON50310	Construct deck slab, planter wall and roofing for SYA	84	29-Nov-21	12-Mar-22
CON50410	Lifts installation works in SYA-LT1A & SYA-LT1B	90	20-Jan-22	14-May-22
<b>Pedestrian Connectivity F</b>	Facility System B (SYB)	179	21-Jun-21 A	24-Feb-22
Construction Works		179	21-Jun-21 A	24-Feb-22
CON52170	Construct superstructure SYB-LT1	168	21-Jun-21 A	11-Feb-22
CON51450A	(NCE[TBA]) Unforseen gound condition affected install sheet pile	116	28-Jul-21 A	11-Dec-21
CON51730	Construct pile cap SYB-PC4 (52m3)	39	21-Sep-21	08-Nov-21
CON51790	TBA	42	21-Sep-21	11-Nov-21
			·	18-Nov-21
CON51690	Construct pile cap SYB-PC6 (120m3)	48	21-Sep-21	
CON51510	TBA	42	21-Sep-21	11-Nov-21
CON52110	Construct pier SYB-P3 (2 pour) & temporary LT1 support	42	09-Nov-21	29-Dec-21
CON52150	Construct pier SYB-P5 (3 pour)	72	09-Nov-21	07-Feb-22
CON51450B	(NCE[TBA]) Inclement weather (21/8/2021 to 20/9/2021) on Sys B PC1	4	13-Dec-21	16-Dec-21
CON51470	Excavate & install support at SYB-PC1 (108m3, 25m3/d, 1 team + 12d)	18	17-Dec-21	10-Jan-22
CON52230	Erect footbridge steel frame SYB-A1 to PC8 (A1 to P8)	18	30-Dec-21	20-Jan-22
CON51770	Construct pile cap SYB-PC1 (35m3)	36	11-Jan-22	24-Feb-22
Bus-Bus Interchange Pub	blic Toilet (BBI Toilet)	365	30-Sep-20 A	29-Sep-21
	10A - Establishment Works for Landscape Softworks in Section 10	365	30-Sep-20 A	29-Sep-21
CON43370	Establishment Works for Landscape Softworks in Section 10 (Portion FI)	365	30-Sep-20 A	29-Sep-21
CON43370	Latabilatifietit vvoira ioi Latiuscape autiworks in aection 10 (Portion FI)	303	30-3ep-20 A	29-3ep-21